







# Strathfield Local Government Area (LGA)



Main road



Train station



Public park



Food outlet



Council



Shopping/retail




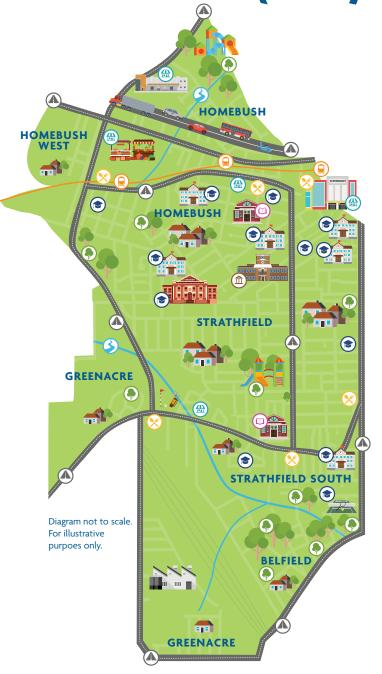
Library



School/educational institution

Waterway





## Welcome

This is a short introduction on how to read, understand and provide feedback to Council on this Plan.

The Plan is a document that draws together what the Strathfield community has identified as important priorities and community aspirations for the Council to achieve over the next 10 years. These set the framework for Strathfield to remain an attractive and liveable place for residents and visitors.



The Plan also serves as a guide to Council's key external partners to ensure that all strategies work together to meet the aspirational goals of the Strathfield community. The integration of each component of the Plan is described below:

- The 10 Year Community Strategic Plan is informed by a community engagement process. This is supported by the 10 year Resourcing Strategy.
- The 4 year Delivery Program is informed by the Community Strategic Plan.
- The 1 year Operational Plan articulates actions that Council plans to achieve in the first year of the 4 year Delivery Program.
- Council's Community Engagement Strategy is attached in Appendix 1. This document explains the process taken by Council in preparing the Strathfield Community Strategic Plan 'Strathfield 2030'.

Finally, Council welcomes your feedback.

- Email: council@strathfield.nsw.gov.au
- Mail: The Chief Executive Officer, Strathfield Council, PO Box 120, Strathfield NSW 2135.



# **Table of Contents**

Community Strategic Plan	7
Mayor's Message	8
Introduction	9
State and Regional Context	17
About the Strathfield Area	19
Shaping Our Vision	23
Community Goals and Strategies	25
Connectivity	27
Community Wellbeing	3
Civic Pride and Place Management	35
Liveable Neighbourhoods	39
Responsible Leadership	43
Performance Measures	45
Conclusion	47
Community Engagement Strategy	49
Strathfield Community Snapshot	53
Resourcing Strategy	57
	59
	7
	8
	85
Self Assessment Checklist	117
Communities Asset Management Plan	119
Four Year Delivery 2018-2022 and One Year Operational Plan 2021-2022	141
Introduction	143
Understanding the Delivery Program and Operational Plan	153
Resourcing the Operational Plan 2021-2022	179
	Introduction State and Regional Context About the Strathfield Area Shaping Our Vision Community Goals and Strategies Connectivity Community Wellbeing Civic Pride and Place Management Liveable Neighbourhoods Responsible Leadership Performance Measures Conclusion Community Engagement Strategy Strathfield Community Snapshot  Resourcing Strategy Long Term Financial Plan Workforce Management Plan Asset Management Strategy Self Assessment Checklist Communities Asset Management Plan Four Year Delivery 2018-2022 and One Year Operational Plan 2021-2022 Introduction Understanding the Delivery Program and Operational Plan





## Mayor's Message

I am pleased to present the Strathfield 2030 Community Strategic Plan.

The plan represents our community's long term vision for Strathfield's future and how Council intends to work with residents, ratepayers and businesses. In developing the plan, we undertook significant engagement with those who have an interest in the Strathfield area to collate the shared views and perspectives of the wider Strathfield community.

Strathfield 2030 is the community's plan. It has been created from a strong foundation of research and analysis, as well as a continuing dialogue with residents, and the government, community and business sectors.


Strathfield Council has adopted five broad themes. The community has expressed their priorities and this plan will implement their community vision for Strathfield by 2030. Under each of these five themes, Council has set clear goals and expanded these with strategies for how these can be achieved.

These strategies are the ways in which Council will develop, provide and deliver programs which recognise the importance of planning for quality development and urban design protecting our heritage and local character, infrastructure and services for our growing community, integrated and connected transport networks, social cohesion and safe neighbourhoods, engaging, activated and clean town centres and neighbourhoods and protection and enhancement of Strathfield green spaces.

To achieve Strathfield's vision and deliver on each of the strategic directions, Council will need to not only carry out its Delivery Program, but also pursue and enter into partnerships with the community, businesses and governments through to the year 2030.

It is important to understand that with the Community Strategic Plan comes a commitment from Strathfield Council to continue to engage with the community and to work collaboratively with all stakeholders as progress is made to ensure the best outcomes for all.

**Cr Antoine Doueihi** Mayor of Strathfield April 2021



# **Chapter 1: Introduction**

Strathfield Council is required under the Local Government Act 1993 to establish and implement a Community Strategic Plan that engages the community via a strategy based on social justice principles and identifies the community's main priorities and aspirations for the future.

According to section 402 of the Local Government Act 1993, the essential requirements of a Community Strategic Plan for the Strathfield area are as follows:

- The community strategic plan has been developed and endorsed by the council
- The plan identifies the main priorities and aspirations for the future of the local government area
- It covers a minimum timeframe of at least 10 years
- It must establish strategic objectives together with strategies for achieving those objectives
- It must address civic leadership, social, environmental and economic issues in an integrated manner
- It must address social justice principles of equity, access, participation and rights
- It is adequately informed by relevant information relating to civic leadership, social, environmental and economic issues
- It is developed having due regard to relevant State and regional plans
- Council must prepare and implement a Community Engagement Strategy based on social justice principles for engagement with the local community in developing the Community Strategic Plan

 Council must publish a copy of the plan on its website and provide a copy to the Departmental Chief Executive (Local Government).

The following principles for strategic planning apply to the development of the integrated planning and reporting framework under 8C of the Act:

- Identify and prioritise key local community needs and aspirations and consider regional priorities
- Identify strategic goals to meet those needs and aspirations
- Develop activities, and prioritise actions, to work towards the strategic goals
- Ensure that the strategic goals and activities to work towards them may be achieved within council resources
- Regularly review and evaluate progress towards achieving strategic goals
- Maintain an integrated approach to planning, delivering, monitoring and reporting on strategic goals
- Collaborate with others to maximise achievement of strategic goals
- Manage risks to the local community or area or to the council effectively and proactively
- Make appropriate evidence-based adaptations to meet changing needs and circumstances.

Strathfield Community Strategic Plan 2030 is about the future of the whole Strathfield community. It represents the aspirations of the people who live, visit and work in the Strathfield area. It is a 10 year plus strategy that has been developed as a collaborative effort between the community and Council.

Strathfield Community Strategic Plan 2030 defines a sustainable direction for the Strathfield Local Government Area (LGA) and sets out the strategic direction which Council will follow in achieving the needs of our community for the next 10 years.

Strathfield Community Strategic Plan 2030 has been developed so that it can be delivered as a partnership between Council, state agencies, community groups and individuals. It addresses a broad range of issues that are relevant to the whole community.

Strathfield 2030 is designed to address four questions for the community:

- Where are we now?
- Where do we want to be in 10 years' time?
- How will we get there?
- How will we know when we've arrived?

To achieve this direction, Council has:

- Developed a resourcing strategy to plan Council's use of community assets, infrastructure, staff and resources to deliver the objectives of the plan
- Aligned Council's programs and services with the key themes and directions of this plan
- Established performance measures to assess our progress

### Strathfield's Vision

The community vision describes the community's aspirations for the future of the Strathfield Local Government Area by 2030:

"Strathfield is a culturally diverse and socially cohesive community with respect for its heritage and environment and proud of its well-connected transport, business and educational institutions".

## **Guiding Principles**

Strathfield 2030 is based on sustainability and social justice principles. The NSW Local Government Integrated Planning and Reporting framework recognises that communities do not exist in isolation; they are part of a larger natural, social, economic and political environment that influences and shapes their future direction.







# Sustainability & Quadruple Bottom Line

A sustainable Strathfield Council area is one that meets the needs of the present, without compromising the ability of future generations to meet their own social, economic, environmental and civic leadership needs.

This Plan identifies the various roles that council can play in achieving sustainability across a number of different areas including maintaining a strong local economy, supporting local communities, improving natural and built environments and providing strong and responsible leadership.

Planning for sustainability across all these areas, and identifying and responding to change in our community and in our environment, will result in better outcomes for our current and future generations.

Sustainability underpins all aspects of this Community Strategic Plan. *Strathfield 2030* is founded on the quadruple bottom line (QBL) approach, which addresses environmental, social, economic and civic leadership considerations. Applying a QBL approach ensures that community priorities are addressed in a balanced and holistic manner.

Council acknowledges that its decisions and actions have an impact on the quality of life of both present and future generations. The desired result is to balance sustainability considerations to provide positive influences toward community wellbeing while maintaining or enhancing those aspects the community most values in the ecological, social, cultural and economic environments.

These sentiments have been endorsed by the wider community and as such each of the five themes reflects environmental, economic, social and civic leadership considerations.

### **Social Justice Principles**

The principles on which all of the plan's outcomes and directions are based are the principles of social justice. Social justice means a commitment to ensuring:

- There is fairness in the distribution of resources (equity)
- Rights are recognised and promoted (rights)
- People have fairer access to the economic resources and services essential to meet their basic needs and to improve their quality of life (access)
- People have better opportunities for genuine participation and consultation about decisions affecting their lives (participation).

These principles are intrinsic to Council's work and Council acknowledges the rights of all individuals to equal access to services and facilities within the Strathfield Local Government Area. Council is committed to identifying and addressing physical, communication and attitudinal barriers that exist in the delivery of services and facilities to the community.

Council has adopted the *Disability Inclusion Plan* 2020-2024 and is committed to implementing this plan and the *Disability Discrimination Act 1992* (Comm) and the *Disability Inclusion Act 2014* (NSW).

### Framework for the Plan

## THEME 1

Connectivity

Planning for infrastructure to meet the needs of a growing population, transport networks that are integrated and connected, and transformed and connected information and service delivery.



## THEME 2

**Community Wellbeing** 

Supporting socially cohesive, connected and safe communities with access to public spaces and community facilities, and opportunities to participate in programs and activities that enhance healthy active lifestyles.



## THEME 3

Civic Pride & Place Management

Engaging town centres and public places, cultural and creative activities and events promoting a sense of civic pride.



## THEME 4

Liveable Neighbourhoods

High quality, well planned, sustainable, clean and well maintained urban and natural environments that retain and reflect local character and support thriving and resilient natural environments and greenspaces.



## THEME 5

Responsible Leadership

The above goals will be underpinned by leadership and accountable Council services directed by the priorities of an engaged and connected community.



Strathfield 2030 is based on five broad inter-related themes that are derived from an extensive community engagement process, which identified priorities for the community's future.

Under the five themes there are key goals and subsequent strategies for Council to facilitate in partnership with the community, government agencies and business.

These five key strategic directions are supported by key goals that will guide the Strathfield area in the next 10 years.



# Methodology in Developing the Community Strategic Plan

Strathfield 2030 was developed over 2017 and 2018 involving comprehensive and extensive community engagement, including review of Council's strategies, plans, studies and surveys, issues arising from review of NSW state and regional plans and input from stakeholder groups.

This process aimed to provide residents, workers, students and visitors with the opportunity to 'have your say' on the future of Strathfield and is supported by Council's Community Engagement Strategy.



# Developing the Plan through Community Engagement

An important component in the preparation of the Strathfield Community Strategic Plan 'Strathfield 2030' was the engagement of the Strathfield community in 2017 and 2018

Based on Council's Community Engagement Strategy, Council undertook a number of community and stakeholder engagements to ensure it collaborated and was informed of the community's aspirations for the next 10 years and its future vision for Strathfield.

An assessment of Strathfield Council area's community profile was undertaken and appropriate engagement methods selected including household surveys, focus groups, interviews, meetings and summits. Council engaged broadly across the community to obtain feedback from a broad range of community members.

The key activities included:

- 2 Community Surveys, one issued to a Community Panel and the other open to any member of the community to complete. The surveys received over 700 responses
- 6 focus group meetings with youth, CALD, Centenary Park residents, apartment dwellers, women and a general group. Meetings were held in January and February 2018
- Youth Summit held in February 2018
- Seniors Forum held in February 2018
- Interviews with schools and businesses in December 2017

- Interviews with stakeholders including community organisations, government agencies, sporting clubs, representatives of retailers, police and real estate agents
- Workshops with Councillors and Council Managers in 2017 and 2018.

Council engaged specific groups whose voices are not often heard in community discussions, as well as community, health and service organisations providing services to the Strathfield area. Council engaged with:

- People living in apartments
- Residents from culturally and linguistically diverse (CALD) backgrounds
- Older residents
- Young people high school and university students
- People living with a disability
- Childcare services
- Businesses, schools and representatives of shops
- Women
- Community organisations
- Sporting and recreational clubs
- Environmental groups
- Police
- Government and non-government health services

From February 2018 to April 2018, analysis of data collected and a review of the findings was made and the draft Strategic Plan was developed. The draft Plan was placed on public exhibition on 17 April 2018 for 30 days and adopted by Council on 5 June 2018. The Operational Plan, Budget and Resourcing Strategies are reviewed and adopted annually.

### Making it Happen

Council will have a key custodial role in shaping and guiding the future of the Strathfield area. However, there are also a range of other key stakeholders who play a vital role. These include Strathfield's residents, local businesses, community organisations and other agencies at the Commonwealth and State government level. Through cooperation, it will also be important to achieve value for money and a coordinated approach to meeting our community's needs and priorities in the future.

The outcomes in this plan will determine the priorities for the Strathfield Council area and the services and projects that Council delivers over the next 10 years. The resources (time, money, assets and people) required to implement the strategies established by the Strathfield Community Strategic Plan 'Strathfield 2030' are defined in Council's long term Resourcing Strategy. This strategy includes a long-term financial plan, workforce management plan and asset management plan.

Strathfield Council will track how it progresses with 'Strathfield 2030' during the next 10 years. While the strategies and their delivery may evolve over time, progress across the main strategic directions and goals will be monitored and reported back to the community at regular intervals on what we have achieved via our Annual Report, as well as an End of Term report for the current term of Council.



# **Chapter 2: State and Regional Context**

#### Introduction

The Local Government Act 1993 requires that Council consider state and regional plans in the development of the Community Strategic Plan. The purpose is to integrate plans across tiers of government to deliver consistency and effective service and infrastructure delivery. The following plans and strategic documents have been considered in the development of the Community Strategic Plan - *Strathfield 2030* in 2018.

### **Premier's Priorities**

There are 18 state priorities being actioned by the NSW Government within five strategic areas of strong budget and economy, building infrastructure, protecting the vulnerable, better services and safer community.

### **Greater Sydney Commission**

In 2016, the Greater Sydney Commission (GSC) released six draft District Plans for Greater Sydney. The draft Plans aim to facilitate well-coordinated, integrated and effective planning for land use, transport and infrastructure across the Greater Sydney Region over the next 20 years. Strathfield Council is located within the Eastern City (previously Central District), which also comprises Sydney City and surrounding inner suburban areas. The draft Eastern City District Plan provides a housing supply target of 3,650 (2016 – 2021) for the Strathfield Council LGA. This equates to approximately 730 dwellings per year. The draft Eastern City District Plan identifies a series of actions to meet the outcomes of providing housing supply.

## **Related Urban Planning Strategies**

- State Infrastructure Strategy 2018-2028
- Future Transport 2056
- A Metropolis of Three Cities the Greater Sydney Region Plan
- Parramatta Road Corridor Urban Transformation Strategy and Burwood, Strathfield and Homebush Planned Precinct

### Other Relevant Strategies

- National Disability Strategy 2010-2020
- NSW Ageing Strategy 2016-2020
- National Ageing and Aged Care Strategy for people from Culturally and Linguistically Diverse (CALD) backgrounds
- Baseline of healthy eating and active living within NSW local government areas, Premier's Council for Active Living 2016
- Federal Government Smart Cities Plan 2016

# Strathfield Council Plans and Strategies

Strathfield Council has a wide range of plans that address community, land use and infrastructure issues.

- Strathfield Consolidated Development Control Plan
- Strathfield Local Environmental Plan
- Section 94 Direct Development Contributions Plan
- Section 94A Indirect Development Contributions Plan
- Community Access Plan
- Community Safety and Crime Prevention Strategy



# Chapter 3: About the Strathfield Council Area

Strathfield Council was incorporated in 1885 and is centrally located in Sydney's Inner West. The area is well known for its transport, schools, attractive streetscapes, parks and buildings.

### Strathfield – the place

The Strathfield Council area is located in Sydney's Inner West about 10.5 kilometres from the City Centre and half way between Parramatta and the City. Strathfield Council has a total area of approximately 14.1 square kilometres.

Strathfield Council is bounded by Homebush Bay Drive to the north, Powells Creek, The Boulevarde and Coronation Parade to the east, Punchbowl Road and Juno Parade in the south and Roberts Road, Chullora rail yards, Rookwood Cemetery and the Sydney Olympic Park rail line to the west.

The Council area includes the suburbs of Strathfield (postcode 2135), Strathfield South (2136), Homebush (2140), Homebush West (2140), part of Belfield (2191) and part of Greenacre (2190). Sydney Markets is also located within the Strathfield Local Government Area and has its own postcode, 2129.

The Council area is predominantly residential but has significant commercial and industrial areas. The major commercial centre is the Strathfield Town Centre adjacent to Strathfield Station, with commercial areas also located at Homebush, Homebush West, Sydney Markets, Strathfield South and Cave Road.

The Council area is a major transport hub with three train stations at Strathfield, Homebush and Flemington. Strathfield Rail Station is one of the largest stations in NSW featuring metro, regional, freight, country and state rail connections. Major roadways such as Parramatta Road, Hume Highway (Liverpool Road), Homebush Bay Drive/Centenary Drive and the M4/Westconnex pass through Strathfield.

The Council area is considered the educational centre of the Inner West with 15 public and private schools and a university.

### Strathfield – its people

As at 30 June 2019, the estimated residential population (ERP) of Strathfield was 46,926. This represents an increase of 12,113 people since 2006. From 2006 to 2019, the population of Strathfield LGA has increased by over 14,000 persons, representing an increase of more than 30%. This steady growth is primarily due to construction of new unit developments. There has been a slight increase in persons per dwelling from 2.87 in 2011 to 2.91 in 2016 (2016 ABS Census).

Strathfield has a larger percentage of persons aged 25 to 34 years than Greater Sydney, 20.1% compared to 15.4%, and larger percentage of persons aged 18 to 24 years than Greater Sydney 12.1% to 9.5%. Correspondingly, other age groups are lower in proportion though most age groups increased numerically in the 2016 Census.

The largest changes in age structure in the Strathfield area between 2011 and 2016 were in the following age groups:

- 25 to 34 years (+2,245 people)
- 18 to 24 years (+727 people)
- 35 to 49 years (+658 people)
- 50 to 59 years (+410 people)

Analysis of the household/family types in the Strathfield Council area in 2016 compared to Greater Sydney and Inner West shows that there were a higher proportion of couple families with children and a lower proportion of lone households. Overall, 37.5% of households were couple families with children compared to 35.3% in Greater Sydney and 16.3% are lone households in Strathfield compared to 20.4% in Greater Sydney (2016 ABS Census).

The Indigenous population represents 0.3% of the Strathfield population or 115 people (2016 ABS Census).

The Strathfield Council area has greater cultural diversity than the rest of NSW with approximately 56.3% of residents born overseas compared to 36.7% for Greater Sydney Area (2016 ABS Census). Outside of those born in Australia, the main countries of birth are India, China, South Korea, Sri Lanka, Nepal, Vietnam, Hong Kong, Lebanon, Philippines and Italy. Nearly 64% of residents speak a language other than English at home which includes Cantonese, Mandarin, Korean, Tamil and Arabic (2016 ABS Census).

# Strathfield's Natural and Built Environment

The Strathfield Council area has a large number of parks and natural areas, which include bush remnants, revegetated parkland, open parkland, urban neighbourhood parks and wetlands. About 9% of Council's total area is public parks and open space.

Strathfield Council's main waterways are: Saleyards and Powells Creek, in the north of the council area, which flow to join the Parramatta River at Homebush Bay and Coxs Creek and the Cooks River, which flow to the southeast to Botany Bay.

The Council area contains a high proportion of medium and high density type dwellings, 57.88% compared to 40.3% of separate houses (ABS 2016). This is a significant difference to Greater Sydney, where 47.8% are houses and 43.8% are medium to high density (ABS 2016 Census).

In the Strathfield Council area, 37.1% of households with a mortgage were making high loan repayments of \$2,600 or more per month in 2016 and 18.2% were paying low repayments, compared with 36.5% and 17.3% respectively in Greater Sydney (ABS 2016 Census).

# Strathfield's Socio-Economic Profile

Strathfield LGA ranks in the top 20% of least disadvantaged areas in Australia with a Socio-Economic Index of Disadvantage and Advantage rating of 1063.

This index summaries information about the economic and social conditions of people and households within Council areas, including both relative advantage and disadvantage measures.

### Strathfield's Economy

The Strathfield Council area has the highest amount of developed and undeveloped employment land in the Inner West.

Estimated Gross Regional Product (GRP) of Strathfield area was \$4.28 billion as at 30 June 2019 (NIEIR 2019)

6,244 businesses are registered in the Strathfield Council area (ABS 2018).

There is an estimated 29,805 jobs in the Strathfield Council area and 24,219 residents of Strathfield LGA are employed (NIEIR 2019).

The largest industry in the Strathfield Council area is Transport, Postal and Warehousing with 14.8% of total employment (4.7% NSW) followed by Retail Trade on 13.9% (9.7% NSW) and Wholesale Trade on 9.3% (3.1% NSW).

The resident labour force of the Strathfield LGA was composed of 64.6% full-time workers and 32.9% part-time; 55.8% were male and 44.2% were female.



### The Governance of Strathfield

The Strathfield Council area is located in the federal electorates of Reid and Barton. Since the 2019 federal election, the elected representatives are for the electorate of Reid, Fiona Martin MP (Liberal Party) and the electorate of Watson, Tony Bourke MP (Labor Party).

Strathfield Council is located mainly in the state electorate of Strathfield and a small area in Greenacre in the electorate of Lakemba. Since the 2019 State election, the electorate of Strathfield is represented by Jodi McKay MP (Labor Party) and electorate of Lakemba by Jihad Dib MP (Labor Party).

Strathfield Council has seven councillors including the Mayor. Council has no wards. The last Council election was held in September 2017. The following councillors were elected:

- Matthew Blackmore
- Antoine Doueihi
- Maryanne Duggan
- Nella Hall
- Stephanie Kokkolis
- Karen Pensabene
- Gulian Vaccari

The next council election is scheduled for September 2021.

Strathfield Council was incorporated on 2 June 1885, which included the suburbs of Redmyre (renamed Strathfield), Homebush and Druitt Town (renamed Strathfield South). The Council area has expanded in size with addition of new areas. This includes additions of the Flemington area (now Homebush West) in 1892 and the Richmond Road precinct in 1930, the former Homebush Council in 1947 and the west ward of the former Enfield Council in 1949. There have been two minor boundary adjustments in 1953 with Bankstown Council and 1992 with Auburn Council.





# **Chapter 4: Shaping Our Vision**

### Vision for Strathfield

A vision is important as it ensures decisions are made with a long-term, strategic focus. Without a clear vision it is more likely that decisions are made without a clear sense of purpose.

During Council's community engagement process in establishing the Community Strategic Plan, the vision of the community's aspirations for the future of the Strathfield Local Government Area by 2030 is:

"Strathfield is a culturally diverse and socially cohesive community with respect for its heritage and environment and proud of its well-connected transport, business and educational institutions".

## Key issues for Strathfield

Key issues were identified during the community engagement process. The issues that the community most frequently raised include:

Issue Statement	Key Community Issues
All areas of Strathfield are accessible and connected by transport networks	<ul> <li>Available, accessible and reliable transport to all parts of the Strathfield Council area connecting with key locations, shopping centres and rail and buses</li> <li>Advocating to NSW Government for expanded transport services</li> <li>Traffic congestion</li> <li>Mobility, ease of access and transport safety</li> <li>Parking availability and traffic controls</li> <li>Roads, footpaths and cycleway access and maintenance</li> </ul>
Population growth is supported by planned and high quality infrastructure and services	<ul> <li>Impact of population growth and increased development must be supported by well-planned infrastructure and services which support liveable, healthy and active lifestyles</li> <li>Needs of residents living in units is supported by quality and sustainable external and internal design and amenity, local facilities, open space and parks</li> <li>External aesthetics of unit development is complementary with the built areas and streetscapes of Strathfield</li> <li>Affordable housing</li> </ul>
Strathfield urban design and development is well-planned, respects and reflects established heritage and character	<ul> <li>New development should respect and be compatible with existing local character, heritage and streetscapes</li> <li>Development should be well designed and of high quality</li> <li>Low-rise residential areas should be maintained and higher densities built around major transport hubs</li> <li>Greater diversity of housing options</li> </ul>
Keep Strathfield a beautiful garden suburb	<ul> <li>Keep Strathfield as the 'Oasis in the West'</li> <li>Strathfield has accessible, attractive, planned and well maintained public areas, parks and open spaces</li> <li>Maintain high quality streetscapes e.g. tree lined streets with well-maintained nature strips and street infrastructure</li> <li>Maintain consistent approach to management of the public domain and natural environment</li> <li>Promote and protect biodiversity and natural environment</li> </ul>
Strathfield has facilities and programs to support the diverse need of the community	<ul> <li>Parks are designed to meet a diverse range of community, recreational and environmental needs</li> <li>Availability and access to wide range of community and recreation facilities and programs for the whole community</li> <li>Both indoor (such as Leisure Centre) and outdoor facilities are needed</li> <li>Integrate technology into facilities and service delivery</li> </ul>
Strathfield is socially cohesive and connected with a sense of belonging	<ul> <li>Support tolerance, diversity and social cohesion in Strathfield</li> <li>Places and activities for social interaction and to bring neighbourhoods together</li> <li>Develop strategies to address poor English proficiency</li> </ul>
Strathfield is a safe place to live, work and visit	<ul> <li>Public domain is safe, well maintained and free from hazards and litter</li> <li>Standards and regulations are enforced e.g. business, parking, public health, pollution control (including noise, air and water)</li> <li>Low rates of crime and reduce anti-social behaviour</li> <li>Eliminate graffiti, vandalism and illegal dumping</li> </ul>
Strathfield has a sense of belonging and civic pride through identity, culture, events and shared events	<ul> <li>Shared values and sense of belonging</li> <li>Identity and promotion of place</li> <li>Recognising community achievements and Strathfield's history and heritage</li> <li>Revitalise town centres and villages and diversity of business mix</li> <li>Foster creativity, culture and learning</li> </ul>
Strathfield's leadership engages the community, reflects community priorities in decision making and maintains longterm sustainability of the Council and its community	<ul> <li>Engage and inform community on proposals and decisions that affect them</li> <li>Council works in partnership with community and key stakeholders</li> <li>Improve communications to the community</li> <li>Integrate technology to improve facilities and service delivery</li> <li>Provide high quality customer services</li> <li>Monitor, evaluate and report on Council performance</li> </ul>

# **Chapter 5: Community Goals and Strategies**

Strathfield 2030 is based on five broad inter-related themes that are derived from an extensive community engagement process, which identified priorities for the community's future.

Under the five themes there are key goals and subsequent strategies for Council to facilitate in partnership with the community, government agencies and business. Each of these five themes, which form the five pillars of *Strathfield 2030*, will be discussed in detail in the following pages.

The Delivery Program and Operational Plan sets out actions and strategies. Implementation and delivery of *Strathfield 2030* is assessed via performance measurements.



### . CONNECTIVITY

- 1.1 Growth sustained by well-planned and accessible infrastructure
- .2 Connected and integrated transport networks
- 1.3 Transformed and connected information and services



### COMMUNITY WELLBEING

- 2.1 Socially cohesive and connected communities
- 2.2 Healthy and active communit
- 2.3 Safe and accessible places



### 3. CIVIC PRIDE AND PLACE MANAGEMENT

- 3.1 Engaging and activated public places
- 3.2 Creative and cultural community



### 4. LIVEABLE NEIGHBOURHOODS

- 4.1 Quality, liveable and sustainable urban design and development
- 4.2 Clean, attractive and well maintained neighbourhoods
- 4.3 Thriving and resilient environment



#### RESPONSIBLE LEADERSHIP

- 5.1 Trust in Council's leadership and decision making
- 5.2 Accountable Council performance





# **Chapter 6: Connectivity Theme**

The Strathfield Council area is situated in one of the fastest growing regions in Australia, which poses challenges and opportunities for Strathfield to the year 2030 and beyond. Strathfield's central location and transport system is a key attraction for residents, schools and businesses to live, study or work in the Strathfield area. However, due to its central location and transport networks, the Strathfield area has been identified for significant growth for building and population in regional plans. Community engagement identified a number of current and future challenges in a rapidly changing environment.

Understanding how the Strathfield Council area connects and integrates with the broader region is critical to the strategic outlook particularly in the area of transport, infrastructure and communications. The broad theme of connectivity has three goals to deliver integrated, connected and accessible facilities and services in the areas of infrastructure planning, transport and technology and communications.

### Our Challenges and Opportunities

#### **Growth and Infrastructure**

State and regional strategies mandating increased building density and population growth have and will continue to have significant impact on the Strathfield Council area. According to 2019 NSW Department of Planning estimates, the projected population by 2031 of over 70,000 people and 25,000 dwellings in the Strathfield Council area.

Community engagement identified that planning for growth and infrastructure is a high community priority. Increasing new development, particularly medium to high rise development and population growth require well planned infrastructure and services such as schools, health and transport as well as local infrastructure such as open space, parks, community and recreational facilities, footpaths and roads.

#### Transport

Strathfield's central location in Sydney and rail stations are key attractions for residents, businesses and schools. Connected and integrated transport networks are central to quality of life, reducing social isolation, providing access to services, facilities, education and employment. Transport networks include vehicle and

non-vehicle transport and public and private services. Despite the advantages of these systems, transport access is not consistent across the Council area and issues such as traffic congestion and parking are major problems in Strathfield.

Although major transport infrastructure is controlled by State Government, Council provides and maintains local transport infrastructure such as local roads, footpaths and cycleways. Council also advocates to Government to improve access, frequency and coverage of public transport services.

### Communications, information and Technology

Available and emerging technologies can significantly improve Council's services with an integrated approach to service and facility management and access to information. However, to move forward, Council needs to upgrade and build infrastructure capacity to support new services.

Innovative communication technology is a rapidly changing landscape, however Council needs to utilise technologies to broaden and improve its communications to its diverse community, while balancing innovations against more traditional styles of communication.

# What Issues are Important to the Community?

Council conducted extensive community engagement processes which identified the following priorities:

#### **Planning for Growing Communities**

Planning for growing communities was rated as a top priority in surveys and interviews and focus groups. Key issues include:

- Planning for population growth and increasing building density of medium to high rise development
- Delivering infrastructure and services that meet the needs of growing communities e.g. new and embellished parks and open spaces, current and future community facilities/hubs/centres e.g. leisure centre, places for information and learning, study spaces, programs which meet social, health, recreation, community needs
- Recognising that people living in units have different needs for services, infrastructure and development such as access to open space located close to their residence, access to public transport, spaces to gather and socialise, areas for recreation and sport, affordable living options, improvements to waste management, noise pollution caused by dense living conditions, parking options, feeling safe in a tolerant environment.

#### **Transport**

Transport was rated as the highest priority in two community surveys commissioned in 2017 and 2018 and traffic related issues were frequently raised in interviews and focus groups. The key issues include:

- Many areas in the Strathfield Council area are isolated and not serviced by transport or have infrequent services
- Traffic congestion and local traffic movement is creating difficulties moving around, particularly around the Strathfield Town Centre
- Concerns with mobility, ease and safety of movement using public and private transport
- Difficulties with access to on-street parking, due to time restrictions, by Council's residents and care and emergency workers
- Need to maintain good condition and access to roads, footpaths and cycleways, including provision of disability access.

#### **Smart Cities and Communications**

How the Council communicates with the community was raised frequently during community engagement as well as comments about Council's facilities and service delivery.

Improving Council's technology will provide opportunities to better communicate information as well as deliver more effective services and facilities.

A 'Smart City' approach can improve how Council interacts with its community from the availability of online transactions to use of technologies to upgrade waste collection services, public domain areas, transport, park planning etc.

Strathfield is a diverse community and therefore, varied techniques to communicate with the community are required balancing new technologies with more traditional style communications to ensure all sectors of the community are included and involved.

## **Key Directions for the Future**

The table on the right provides the three major goals and strategies that have been seen as important by the community in ensuring the realisation of the community's vision for the next 10+ years in the Strathfield Council area. The Community Strategic Plan goals and strategies are supported by Council's Delivery and Operational Plans, which provide detailed and resourced actions.

Connectivity Goals	Strategies (10+ year)	Partners
1.1 Growth sustained by well-planned and accessible infrastructure	<ul><li>1.1.1 Plan infrastructure and assets to meet needs of growing population</li><li>1.1.2 Deliver infrastructure and assets to meet community needs</li></ul>	<ul><li>With NSW Government (agencies as required)</li><li>Other Councils</li></ul>
1.2 Connected and integrated transport networks servicing all areas of the Strathfield LGA	1.2.1 Improve state and regional transport connections to and throughout the Strathfield LGA 1.2.2 Connect and provide local transport networks within the Strathfield LGA	NSW Government transport agencies e.g. RMS, Transport for NSW, Sydney Buses
1.3 Transformed and connected information and service delivery	1.3.1 Improve service delivery and information access utilising technology 1.3.2 Utilise varied techniques to effectively communicate and inform the community	<ul> <li>NSW Government Agencies</li> <li>Federal Government (Department of Communications)</li> <li>Local Media</li> </ul>







# **Chapter 7: Community Wellbeing Theme**

The Strathfield Council area is a diverse, socially cohesive and connected community. Council plays an important role in facilitating opportunities for participation in learning, recreation, community programs and activities, promoting healthy and active communities through provision of facilities and programs and enhancing safety and wellbeing of the community by providing safe, clean, healthy and attractive environments.

The broad theme of Community Wellbeing has three goals to deliver socially cohesive and connected communities, heathy and active communities and safe and accessible places.

## Our Challenges and Opportunities

#### **Social Cohesion and Community Development**

The Strathfield Council area is a diverse community, with 56% of the population born overseas and 64% speaking a language other than English at home. Strathfield also has a large young population, particularly those aged 18 to 34 years, which is higher than the Sydney average. However, due to large increases in population, most age groups are increasing in number. Due to the diverse nature of the local community, there are both challenges and opportunities in developing a socially cohesive and connected community.

The multicultural nature of Strathfield is well accepted by its local community and during community engagement many commented that Strathfield was a tolerant community and a safe and welcoming place for persons of all ages and backgrounds.

The harmonious nature of Strathfield's diverse community provides a strong foundation from which to build and deliver community and recreational programs and activities that cater for people of all ages, cultures and abilities.

Critical to this objective is building capacity and strong partnerships with community and government agencies and those within the community.

#### **Healthy and Active Community**

The Strathfield Council area is generally a healthy community, which can be enhanced by promoting healthy and active lifestyles, participating in preventative health such as early childhood vaccinations and health screening and health promotion. Working with partnerships with health and community service providers to promote and raise community awareness of healthy and active lifestyles, can result in lower levels of chronic illness and fewer hospital admissions.

#### **Safe Places**

Community safety is important to the local community. Safety relates to the condition of the public domain as well as crime in the local area. Council is generally responsible for the maintenance of the public domain.

Police and law enforcement is a State Government responsibility and the community expects improved access and allocation of resources to the Strathfield area. Council can work with Police and other agencies to improve community safety, provide community awareness programs and regular reporting on issues of community safety.

# What Issues are Important to the Community?

#### **Social Cohesion**

The community identified that respect and tolerance for persons of all ages and backgrounds is highly valued in Strathfield and felt comfortable that diversity was well received and accepted.

An emerging issue of concern was the increasing statistic of poor or no proficiency in English language in the 2016 Census, and the community and key agencies identified that poor English proficiency created barriers to participation, services and belonging in the community.

#### **Access to Community Facilities/Programs**

The community identified that they require more activities and programs in the local area e.g. skills, learning, training and recreation to be educated, aware and socially connected.

Programs which provide frequency and consistency of activities for all age groups and specialised needs in the local area appear to be preferable to one-off events, with a schedule of programs promoted to the community in a full calendar year rather than by term to term.

With the growth in population, there is also an increase in demand for use of community space for social and informal settings, as well as for programmed activities and uses.

### Parks, Sports and Recreation

The community identified that it values highly the parks, sporting and recreational spaces in the Strathfield Council area. It was also identified that having choice between formal sporting groups and other less organised activities such as walking groups, training in parks and other healthy activities and social gatherings was very agreeable to the community.

The use of parks at night was also identified as a means for both informal and formal events to occur, with safety issues needing to be addressed such as lighting as another means to promote community health and wellbeing.

#### **Community Safety and Crime Prevention**

Depending on community needs and government policy, community safety can encompass road safety initiatives, health reform, natural and man-made disaster relief and crime safety and prevention. To achieve community safety, council and police work in partnership to achieve crime prevention.

Safety, particularly in public areas, is important to the community. This can include removal of hazards e.g. footpath trips, tree pruning; as well as removal of graffiti, addressing vandalism and improving lighting on streets and parks.

There was general support for CCTV programs, especially in town centres and major transport hubs. Generally crime statistics have declined in the Strathfield Local Government area in the last few years, though there are areas of concern including mail fraud and domestic violence.

## **Key Directions for the Future**

The table below provides the three major goals and strategies that have been seen as important by the community in ensuring the realisation of the community's vision for the next 10 years in the Strathfield Council area. The Community Strategic Plan goals and strategies are supported by Council's Delivery and Operational Plans, which provide detailed and resourced actions

Community Wellbeing Goals	Strategies (10+ year)	Partners
2.1 Socially cohesive and connected communities	<ul><li>2.1.1 Build community resilience, capacity and promote connected and socially cohesive communities</li><li>2.1.2 Deliver programs to meet identified community needs in partnership with key stakeholders, community and government agencies</li></ul>	<ul> <li>Local Stakeholders</li> <li>Community, sporting and recreational organisations</li> <li>Non-Government organisations</li> <li>NSW Government (agencies as required)</li> <li>Federal Government (agencies as required)</li> <li>Other Councils</li> </ul>
2.2 Healthy and active communities	<ul><li>2.2.1 Provide and manage open space, recreation and community facilities and programs to meet community and recreational needs</li><li>2.2.2 Promote healthy and active living programs</li></ul>	<ul> <li>Local Stakeholders</li> <li>Community, sporting and recreational organisations</li> <li>Non-Government Organisations</li> <li>NSW Government (agencies as required)</li> <li>Other Councils</li> </ul>
2.3 Safe and accessible places	<ul><li>2.3.1 Work with key stakeholders to address community safety issues</li><li>2.3.2 Plan and deliver strategies to improve community safety in Strathfield LGA</li><li>2.3.3 Prepare plans and provide resourcing for emergencies and natural disasters</li></ul>	<ul> <li>NSW Police</li> <li>NSW Attorney-General's Department</li> <li>SES</li> <li>Local stakeholders</li> <li>Local businesses</li> <li>Community organisations</li> <li>Other Councils</li> </ul>





# Chapter 8: Civic Pride & Place Management Theme

Civic pride is defined as having pride in your local area, but it's much more than just that. Civic pride brings a community together and makes us feel good about where we live. It can be as simple as sweeping a street, volunteering for a local organisation, discouraging litter and graffiti, shopping in the local area and maintaining beautiful gardens.

On a higher level, civic pride is supported by all levels of government, encompassing community recognition and civic ceremonies, active transportation, progressive urban design, the overall branding of the city, historic preservation and city planning. A well-designed suburb fosters community and neighbourhood development and promotes the health and wellbeing of its residents.

Alternatively, place management is the process of making places better. This is practiced through programs to improve a location or to maintain an already attained desired standard of operation. Place management can be undertaken by private, public or voluntary organisations or a mixture of each.

### Our Challenges

#### **Town Centres and Villages**

Town and city centres serve a wide range of people and purposes. The importance of healthy vibrant town centres relates to the aesthetic look of the area, the business and retail services available, activities such as entertainment and dining options and proximity to transport and parking. Town centres and villages need to change and adapt to meet the needs of a growing diverse community to remain the destination of choice.

The community engagement also identified that residents often travel outside the Strathfield area for shopping and eating experiences because they feel Strathfield's offering is not as diverse as other areas.

The community identified that there needs to be more community space in town centres. With emerging development, community hubs need to be created to provide a place for learning, education and information sharing and promote social connection. It was also identified that improved parking is required near shopping centres for both cars and community buses.

### **Support Local Business**

There are far-reaching advantages to deciding to "shop local." By supporting local businesses, you are in turn supporting your local economy; significantly more money stays in a community when purchases are made at locally owned – rather than nationally owned – businesses. Local businesses are more likely to utilise

other local businesses such as banks and other service providers which enables a robust local economy.

The community engagement identified the need to support local businesses through improving information access and availability and improving the aesthetic look around shopping precincts with more activation in commercial and retail strips.

#### **Community Celebrating and Civic Pride**

Civic pride is based upon an inclusive sense of being and belonging that offers a single shared identity to a diverse population. Maintaining an engaging and attractive public domain and contributions by groups and individuals can collectively lead to an improved sense of community, wellbeing and improvement in the appearance and activation of the local area.

#### **Cultural Programs**

Cultural programs, activities and events have a key role to play as they bring people together so that they learn with and from each other. Through this learning and sharing in active citizenship a core of shared civic values can be developed.

Civic pride and sense of identity and community is also enhanced by acknowledging, recognising and celebrating community achievements and the Strathfield Council area's history and heritage.

# What Issues are Important to the Community?

There were many views on local retail and businesses ranging from concerns about mix and types of businesses as well as transport issues including, available parking and traffic congestion. Most participants of the community engagement process expressed that Strathfield needed greater diversity in the types of shops, restaurants, cafes and businesses.

It was also suggested that Council could be more involved in supporting and creating vibrant retail strips. Place management enables improvements in public and private spaces, rejuvenates structures and streetscapes, improves local business viability and public safety, and brings diverse people together to celebrate, inspire, and be inspired.

#### Quality of Life and Civic Pride in Strathfield

The "brand" of Strathfield has significant value to the community and it is important to them that the Council supports high standards of living by delivery of quality services.

The Strathfield brand is also seen by many to uphold property values and living standards, which is important to many home and land owners.

The community want to have pride in Strathfield being the place they live, work or study. Values are important to the community as they underpin their lifestyle choice to make Strathfield the place they choose to live, work or visit.

#### **Compliance and Enforcement**

Issues were raised about development in industrial areas, especially those in close proximity to industrial areas such as Belfield and Homebush West. The concerns were mainly the adverse impact on local and residential environment such as noise, traffic movements and pollution.

The community identified the need to regulate more consistently on waste, environmental health and parking. The major concerns for the community that required vigilant enforcement related to littering, waste, illegal dumping, graffiti and vandalism. It was suggested that education should be provided to address antisocial behaviour, noted especially in high traffic areas such as the town centre.

#### **Town Centres**

The community identified that town centres and villages need to be revitalised and more engaging and welcoming as residents travel outside of LGA for shopping and eating experiences due to lack of diversity of shops and business and there are perceptions of limited activation of commercial or retail strips. It was regularly commented that Strathfield Town Centre needs revitalisation and integrated transport.

# **Key Directions for the Future**

The table below provides the two major goals and strategies that have been seen as important by the community in ensuring the realisation of the community's vision for the next 10 years in the Strathfield Council area. The Community Strategic Plan goals and strategies are supported by Council's Delivery and Operational Plans, which provide detailed and resourced actions.

Civic Pride & Place Management Goals	Strategies (10+ year)	Partners
3.1 Engaged and activated public placess	<ul><li>3.1.1 Revitalise Town and Village centres</li><li>3.1.2 Develop and implement place promotion strategies</li><li>3.1.3 Support productive and well managed local businesses</li></ul>	<ul> <li>Local stakeholders</li> <li>Local business</li> <li>Non-Government Organisations</li> <li>NSW Government (agencies as required)</li> <li>Other Councils</li> </ul>
3.2 Creative and cultural community	<ul><li>3.2.1 Facilitate and support cultural and learning programs and activities</li><li>3.2.2 Promote and deliver events that connect community and build social cohesion</li></ul>	<ul> <li>Local stakeholders</li> <li>Local business</li> <li>Non-Government Organisations</li> <li>Commonwealth Government (Citizenship)</li> <li>NSW Government (agencies as required)</li> <li>Community and Recreational Organisations</li> <li>RSL Sub-Branch</li> <li>Other Councils</li> </ul>





# Chapter 9: Liveable Neighbourhoods Theme

Liveable Neighbourhoods are high quality, well planned and sustainable urban and natural environments that balance well designed and innovative development with existing local character. Changing lifestyles and population pressures require careful urban design and regulation, at both the state and local level, to maintain the character and liveability of Strathfield.

# Our Challenges and Opportunities

#### Growth

State and regional strategies mandating increased building density and population growth have and will continue to have significant impact on the Strathfield Council area. According to 2019 NSW Department of Planning estimates, a population of over 70,000 people and 25,000 dwellings is projected by 2031 in the Strathfield Council area. This represents a significant increase from the estimated population in 2016 of about 42,000.

Community engagement identified that planning for growth and infrastructure is a high community priority. Increasing new development, particularly medium to high rise development and population growth require well planned infrastructure and services such as schools, health and transport as well as local infrastructure such as open space, community facilities, parks and roads.

#### **Planning**

The planning environment has changed significantly since the previous Community Strategic Plan. The establishment of the Greater Sydney Commission and district plans, Planning Panels and changes to planning legislation has lessened the Council's control of planning and development in the Strathfield Local Government Area.

Well located, well designed and properly maintained infrastructure produces better quality outcomes for the local community and also facilitates social inclusion. It is important to ensure that these developments are well planned and serviced by local infrastructure. Quality development outcomes have far reaching effects on the local area as a whole and enhance the liveability of these emerging neighbourhoods.

## Affordable Housing

Affordable housing was noted in the community engagement as what Strathfield was worse in compared to the rest of Sydney. The State Environmental Planning Policy (Affordable Rental Housing) 2009 was introduced in 2009 and amended in 2011, to increase the supply of affordable rental and social housing in NSW.

Strathfield Council has developed a Value Sharing Policy capturing 30% of the value added to a development site resulting from a planning proposal to fund community benefits such as open space and affordable housing.

#### **Living in Apartments**

Strathfield local government area contains a high proportion of medium and high density type dwellings, 51.8% compared to 47.8% of separate houses (ABS Census 2016). This is a significant difference to Greater Sydney, where 40% are medium to high density.

There has been an increase in the development of apartment living in the Strathfield area which will continue with over 10,000 additional dwellings to be built by 2031. As Strathfield's population diversifies and increases, more residents will be living in medium to high density units, a trend that will continue in the future.

The Community Surveys held in 20017-2018 reported that 66% of residents believe that needs of people living in units was greater and different to those living in houses. These needs were identified as access to open and natural places, public transport, spaces to gather and socialise, areas for recreation and sport, affordable living options, waste management improvements, noise pollution, parking options, feeling safe and having tolerance.

#### Greening

The community identified that the Strathfield Council area should be maintained as a "Garden City". There were concerns about loss of green areas in the Strathfield Council area and erosion of established street and landscapes and condition of parks in the local area. The idea of greening was broader than open space and that it includes parks, trees (street and private), canopies, gardens, vegetation, natural areas and connecting biodiversity corridors.

#### Waste management

Waste management and associated issues of illegal dumping, pollution, recycling and waste reduction are all key Council services. Council must ensure it reaches a balance between providing services such as on-call clean ups and waste education programs and managing compliance issues such as illegal dumping and environmental pollution through enforcement.

#### Clean, well maintained and attractive Strathfield

Maintaining high quality amenity in the Strathfield Council area was an issue of significant importance to the local community.

'Amenity' involves issues of cleanliness, urban design and streetscape, which relates to other issues such as environment, pride, social cohesion and community values, value of investment in local area (residential and business) as well as perception of relationships between community safety and crime (in form of vandalism and graffiti).

Promoting a clean Strathfield and use of enforcement to get results. There appears to be little community

tolerance for littering, graffiti, vandalism etc.

Many felt that town centres, industrial areas and areas with units need to be improved and clean attractive places to shop and socialise during the day and evening are desired.

Providing and supporting a clean and attractive local environment is critical to the liveability of our local neighbourhoods. Clean and well maintained streets, parks and open spaces and efficient and effective waste and recycling services uphold and support public amenity and enjoyment of our local areas.

#### **Enforcement and compliance**

Protecting the local community is also achieved by managing compliance issues such as food safety, illegal dumping and environmental pollution through enforcement as well as monitoring building and associated works comply with legal and safety standards. It is also recognised that effective compliance is supported by education and community awareness.

#### Protecting natural environments

Together, the community and Council must monitor and address the accumulated effects of urban development on the built and natural environment. Some issues need a collaborative and regional approach such as improving river systems through building alliances with other partners.

Council will protect, maintain and enhance the natural environment to ensure that a balance is maintained between the pressures from population growth,

and the protection and enhancement of natural ecosystems.

To meet these challenges, Council will raise public awareness, encourage environmentally sensitive planning and design and promote sustainable living and business practices through targeted programs.

# What Issues are Important to the Community?

### Building and development - residential

The built environment of Strathfield is important to the local community. Improvements to urban design and the appearance of Strathfield; quality, well-built and well-designed housing.

Heritage and the history of the area is important and adds character and value to the Strathfield area. Preservation and protection of heritage areas and development compatible with local character of Strathfield is desired.

The community are concerned about over development, yet many living in medium or high rise development are more concerned that new development needs to be designed to meet 'birth to cradle' needs such as open space, playgrounds, adaptability for older persons or people with disabilities.

Community supported higher densities around major transport hubs or Parramatta Road but those

low density residential areas need to be maintained and protected in Strathfield.

Sustainable development, particularly well designed, resource efficient housing. Interviews concerning unit development raised issues about ongoing maintenance and costs of resources in properties without good sustainable design eg that poor design and lack of resource efficiencies was resulting in huge costs for future owners and tenants.

### Living in multi-unit dwellings

There is a growing population in Strathfield of people living in multi-unit dwellings, who have specific needs and issues. People living in units raised concerns regarding external and internal design of unit developments and access to facilities, transport, indoor/outdoor passive and active spaces.

# **Key Directions for the Future**

The table below provides the three major goals and strategies that have been seen as important by the community in ensuring the realisation of the community's vision for the next 10 years in the Strathfield area. The Community Strategic Plan goals and strategies are supported by Council's Delivery and Operational Plans, which provide detailed and resourced actions.

Liveable Neighbourhoods Goals	Strategies (10+ year)	Partners
4.1 Quality, liveable and sustainable urban design complementing local character	<ul><li>4.1.1 Plan and deliver urban design and development that balances growth with quality living, sustainable and aesthetic outcomes</li><li>4.1.2 Manage effective development assessment processes</li><li>4.1.3 Address housing affordability</li></ul>	<ul> <li>NSW Government (Department of Planning, Environment, Transport and other relevant agencies etc)</li> <li>Local Stakeholders</li> </ul>
4.2 Clean, attractive and well maintained neighbourhoods	<ul><li>4.2.1 Reduce waste and improve reuse and recycling</li><li>4.2.2. Maintain and enforce clean public areas and health standards</li></ul>	<ul><li>NSW Government (agencies as required)</li><li>Sydney Water</li><li>Other Councils</li></ul>
4.3 Thriving and resilient environment	<ul> <li>4.3.1 Conserve, restore and enhance Strathfield's biodiversity and ecological health and resiliency</li> <li>4.3.2 Develop environmental programs to educate and inform the community</li> <li>4.3.3 Encourage sustainability and resource efficiency</li> </ul>	<ul> <li>Local Stakeholders</li> <li>Community organisations</li> <li>Schools</li> <li>Non-Government organisations</li> <li>NSW Government e.g. Environment, Local Land Services and agencies as required)</li> <li>Other Councils</li> </ul>





# Chapter 10: Responsible Leadership

Responsible leadership involves trust and confidence in Council to make decisions based on community priorities. Community priorities are determined by meaningful and informed community engagement. Trust is underpinned by transparent, effective and accountable governance and management.

Strathfield's councillors were elected in 2017 for a three year term to represent the interests of the community, set strategic direction and policy, allocate resources and review Council's performance.

# Our Challenges

Strathfield is a very diverse community. Council's challenge is engaging and understanding our community and ensuring that the community has an opportunity to take part in Council's decision making processes.

Changes are occurring in the local area, therefore providing timely notification of proposals and decisions and issuing informative communications to the community is important.

Managing effective and efficient Council operations based on ethical conduct, integrity, public accountability and transparency.

Sustainable financial management in order to maintain the long-term viability of Strathfield Council, it's people and assets.

Ensuring that Council has a highly skilled workforce in order to support the delivery of the Community Strategic Plan.

Providing safe work environments and identify, assess and proactively manage potential risks associated with the undertaking of all Council activities.

# What Issues are Important to the Community?

Key issues from community engagement include:

- The community wants to know what is happening across Council and particularly in their neighbourhoods
- Improved opportunities for members of the public to take part in Council's decision making processes
- Community engagement with key stakeholders and demographic groups such as the Youth Summit, Seniors Forum etc. should be held more frequently
- Access and timely information should be available on matters which have impact on the community. This can include decisions of council as well as information guidance on a range of council functions and activities
- Better access to information and services.

# **Key Directions for the Future**

The table below provides the two major goals and strategies that have been seen as important by the community in ensuring the realisation of the community's vision for the next 10 years in the Strathfield area.

The Community Strategic Plan goals and strategies are supported by Council's Delivery and Operational Plans, which provide detailed and resourced actions.

Responsible Leadership Goals	Strategies (10+ year)	Partners
5.1 Trust in Council's leadership and decision making	<ul><li>5.1.1 Promote active community engagement and make decisions based on community priorities</li><li>5.1.2 Support integrity, transparency and accountability of decision making processes</li></ul>	<ul> <li>NSW Office of Local Government</li> <li>Working with local stakeholders</li> <li>Work with NSW Government (agencies as required)</li> <li>Continued work with Federal Government (agencies as required)</li> </ul>
5.2 Accountable Council performance	<ul> <li>5.2.1 Undertake planning, review report and evaluate performance and progress</li> <li>5.2.2 Employ and maintain a skilled workforce to deliver quality services</li> <li>5.2.3 Promote organisational culture of safety, best practice and continuous quality improvement</li> <li>5.2.4 Maintain long-term financial sustainability of Strathfield Council</li> <li>5.2.5 Deliver efficient and effective Council services to the community</li> </ul>	<ul> <li>NSW Office of Local Government</li> <li>Working with local stakeholders</li> <li>Work with NSW Government (agencies as required)</li> <li>Continued work with Federal Government (agencies as required)</li> </ul>

# **Performance Measures**

To assess the status of Strathfield, a broad base of performance measurements are used which include evaluation of the effectiveness of projects and ongoing programs, internally and externally derived statistics, surveys and consultations. When these performance measures are assessed against the QBL framework (social, economic, environmental and civic leadership), a broader picture can be formed as to the sustainability of the Strathfield area as a whole.

Council will provide progress reporting in Council's Annual Report and/or End of Term Report.

Performance measure	When	Source	Alignment with Issue Statements in CSP	QBL
Accessibility of transport connection	Annual	Annual Survey	All areas of Strathfield are accessible and connected by transport networks	Economic
Quality of infrastructure	Annual	Annual Survey	Population growth is supported by planned and high quality infrastructure and services	Economic
Quality of Council's Services	Annual	Annual Survey	Strathfield has facilities and programs to support the diverse need of the community	Civic Leadership
Communication and information access	Annual	Annual Survey	Strathfield has sense of belonging and civic pride through identity, culture, events and shared places	Civic Leadership
Community cohesion and acceptance of diversity	Annual	Annual Survey	Strathfield has sense of belonging and civic pride through identity, culture, events and shared places	Social
Engaging town centres	Annual	Annual Survey	Strathfield has sense of belonging and civic pride through identity, culture, events and shared places	Economic
Safe community	Annual	Annual Survey	Strathfield is a safe place to live, work and visit	Social
Waste diversion from landfill	Annual	Council record	Strathfield is a safe place to live, work and visit	Environment
Air and water quality	Annual	OEH air monitoring/Council record (water)	Strathfield is a safe place to live, work and visit	Environment
Responsiveness of Council staff	Annual	Annual Survey	Strathfield is socially cohesive and connected with sense of belonging	Civic Leadership
Quality of the built environment	Annual	Annual Survey	Strathfield urban design and development is well-planned, respects and reflects established heritage and character	Environment

Performance measure	When	Source	Alignment with Issue Statements in CSP	QBL
Appearance, quality and maintenance of streetscapes and public areas	Annual	Annual Survey	Strathfield urban design and development is well-planned, respects and reflects established heritage and character	Environment
Provision of open space and tree canopy	End of Term	Mapping	Strathfield urban design and development is well-planned, respects and reflects established heritage and character	Environment
			Keep Strathfield a beautiful garden suburb	Environment
Availability of parks and open space	Annual	Annual Survey	Strathfield urban design and development is well-planned, respects and reflects established heritage and character	Environment
, randomy of parts and open space	,a.	,a ca. 15)	Keep Strathfield a beautiful garden suburb	Environment
Satisfaction with Council's Performance	Annual	Annual Survey	Strathfield's leadership engages the community, reflects community priorities in decision making and maintains long-term sustainability of the Council and its community	Civic Leadership
Quality of Customer Experience	Annual	Annual Survey	Strathfield's leadership engages the community, reflects community priorities in decision making and maintains long-term sustainability of the Council and its community	Civic Leadership
Responsible leadership of Council and Community	Annual	Annual Survey	Strathfield's leadership engages the community, reflects community priorities in decision making and maintains long-term sustainability of the Council and its community	Civic Leadership
Financial performance of Council against NSW Government benchmarks	Annual	Council records and industry regulators	Strathfield's leadership engages the community, reflects community priorities in decision making and maintains long-term sustainability of the Council and its community	Civic Leadership
Inclusiveness in Council decision making processes	Annual	Annual Survey	Strathfield's leadership engages the community, reflects community priorities in decision making and maintains long-term sustainability of the Council and its community	Civic Leadership

# **Conclusion**

The Strathfield Community Strategic Plan 2030 has been prepared to reflect community priority issues as expressed during community engagement undertaken on behalf of Council during 2017-2018. It provides a unique opportunity for Council and the Strathfield community to set its vision and directions for the future and deliver on outcomes.

During the next ten years, Council together with its partners in the community, non-government sector and government agencies will work hard to deliver the following:

**CONNECTIVITY** - planning for infrastructure to meet the needs of growing population, transport networks that are integrated and connected, and transformed and connected information and service delivery.

**COMMUNITY WELLBEING** – supporting socially cohesive, connected and safe communities with access to public spaces and community facilities, and opportunities to participate in programs and activities that enhance healthy active lifestyles.

#### **CIVIC PRIDE AND PLACE MANAGEMENT -**

engaging town centres and public places, cultural activities and learning promoting a sense of civic pride.

**LIVEABLE NEIGHBOURHOODS** - high quality, well planned, sustainable, clean and well maintained urban and natural environments that retain and reflect local character and support thriving and resilient natural environments and greenspaces.

**RESPONSIBLE LEADERSHIP** - The above goals will be underpinned by leadership and accountable Council services directed by the priorities of an engaged and connected community.

Effective implementation of these strategies depends not only on the actions of Council but collaboration with governments, educational institutions, community organisations and businesses.

The Strathfield Community Strategic Plan 2030 is accompanied by a Resourcing Strategy that establishes how the plan and its strategies may be funded and resourced with assets and people during the next ten years.





# **Appendix 1: Community Engagement Strategy**

#### Introduction

Strathfield Council is required under the Local Government Act 1993 to establish and implement a Community Strategic Plan (CSP) that engages the community via a strategy based on social justice principles and identifies the community's main priorities and aspiration for the future.

The CSP is required to be developed and delivered as a partnership between Council, state agencies, community groups and individuals. It should address a broad range of issues that are relevant to the whole community.

The Community Strategic Plan is designed to address 4 questions for the community:

- Where are we now?
- Where do we want to be in 10 year's time?
- How will we get there?
- How will we know when we've arrived?

Council's role is to guide the community through the important discussions and to document the response in a meaningful plan. It should be understood clearly that it is not the Council's responsibility to deliver every aspect of the CSP.

# **Background**

The Community Engagement Strategy is required to be developed to establish the community engagement processes and methods used in developing and reviewing the CSP. At the minimum the Community Engagement Strategy must identify relevant stakeholder groups within the community and outline methods of engaging each group.

As well, consideration must also be given to the expected levels of service expressed by the community when preparing the Community Strategic Plan.

It is also a requirement of the Local Government Act 1993 that the level of community engagement with a strategic plan is more detailed than general community consultation. In accordance with the International Association for Public Participation scale, the CSP may involve various layers of engagement (work with the public and ensure that public concerns and aspirations are consistently understood and considered) including; collaboration (partnering with the public in each aspect of the decision including the development of alternatives and identification of the preferred solution) and empower the community.

# Why we have a Community Engagement Strategy

The purpose of this Strategy is to clearly lay out Council's approach to community engagement with the community and those stakeholders who have an interest in the Strathfield Local Government Area.

This Strategy sets out:

- Council's approach to community engagement
- The principles that underpin Council's approach
- The primary stakeholder groups that should be approached for engagement regarding matters that affect them or that they have an interest in the approach to be taken when preparing or reviewing the Community Strategic Plan.

### When and how is it to be used

This strategy has been prepared to guide the development of *Strathfield 2030* - Council's Community Strategic Plan and other community engagements that are led by or facilitated by Strathfield Council.

#### **Context**

Whilst Council responds to many pieces of legislation, its overarching legal document is the Local Government Act 1993. The Local Government Act was amended in 2009 to establish a new planning and reporting framework for all councils in NSW. The changes recognise that communities do not exist in isolation, but are part of a larger natural, social, economic and political environment that influences and shapes their future direction.

Central to new framework is the acknowledgement that our community can provide a detailed understanding of the area in which they live and work and therefore should play a key role in shaping the direction for the Strathfield Local Government Area. This builds on directions long established at Strathfield Council for long term and sustainable planning.

Council's role guides the development of the Community Strategic Plan, and then plays its own part in its delivery (the Delivery Program) and liaises with other agencies and groups regarding their own progress made in delivering on the community aspirations as set out in the Community Strategic Plan. Council is required to provide a report to the community near the completion of a Council term on progress made on the Community Strategic Plan (End of Term Report).

#### **Detailed Actions**

# Stage One - Preparation of background issues papers for the CSP involving:

- Research into existing NSW, regional and local Council plans, reports and strategies
- Compare and contrast various existing reports/ plans/strategies
- Identification of issues and demographic changes including environment, economic, social and civic leadership

#### Stage Two - Engaging with the community

Engaging with the community on key issues in a variety of different forums to explore aspiration, views, strategies and key directions to be pursued in a revised ten year CSP, such as:

a) Youth Summit

The Strathfield Youth Summit involving young people aged 15-24 years.

b) Focus Groups

A series of focus groups:

- Women
- Apartment dwellers
- Youth
- Culturally and Linguistically Diverse residents
- Emerging areas residents of Centenary Park Homebush West
- Older residents
- General group

#### c) Community Panel Survey

Two Community Surveys, one involving an online residents' panel consisting of a demographically representative panel of adult Strathfield residents in a number approximately equalling 1% of the population of Strathfield (around 400 people) and the other, a community-wide survey.

#### d) Interviews

- Interviews with educational institutions and businesses
- Interviews with community organisations, police, sporting clubs, government agencies, retail representatives, people living with disability and local real estate agents.

# Stage Three - Developing the Draft Community Strategic Plan

- Discussion on levels of services and possible resourcing strategies (internally)
- Review research gained from previous stages
- Drafting and preparation of Draft CSP
- Reviewing the Resourcing strategy and Delivery program (internally)
- Refine the draft CSP with Councillors and stakeholders via further workshops

### Stage Four - Community input and exhibition

- Council plan for information campaign to ensure as many community members are aware of CSP & delivery program
- Council consideration of the CSP
- Public exhibition of the CSP
- Consideration of public submissions
- Council's response to the CSP

# Stage Five - Reviewing the CSP at the end of each Council term

Community provides opportunity to review Council's performance in achieving the objectives in CSP.

## Conclusion

The above Community Engagement Strategy has enabled an accurate account of Strathfield's community vision for the future to be captured in this plan and a refined and representative Community Strategic Plan with clear priorities and actions to be created for the next 10+ years.





# **Appendix 2: Strathfield Community Snapshot**

# Geography

The Strathfield Local Government Area (LGA) has a total area of approximately 14.1 square kilometres. Strathfield Council is located in Sydney's Inner West about 10.5 kilometres from the city centre and half way between Parramatta and the city. The Strathfield Local Government Area includes the suburbs of Strathfield (postcode 2135), Strathfield South (2136), Homebush (2140), Homebush West (2140), part of Belfield (2191) and part of Greenacre (2190). Sydney Markets is also located within the Strathfield Local Government Area and has its own postcode, 2129.

Suburb	Postcode	<b>Population</b> (ABS ERP 2019
Belfield	2190	1,505
Greenacre	2191	2,280
Homebush	2140	9,093
Homebush West	2140	10,239
Strathfield	2135	20,122
Strathfield South	2136	3,943

The Strathfield Town Centre, a subset of the Strathfield suburb, has an estimated population of 4,128 (ABS ERP 2019).

Homebush Bay Drive bounds the Local Government Area to the north, Powells Creek, The Boulevarde and Coronation Parade to the east, Punchbowl Road and Juno Parade in the south and Roberts Road, Chullora rail yards, Rookwood Cemetery and the Sydney Olympic Park rail line to the west.

Strathfield LGA has a number of commercial centres. The major commercial centre is the Strathfield Town Centre adjacent to Strathfield Station, with commercial areas also located at Homebush, Homebush West, Sydney Markets, Strathfield South and Cave Road. Rail stations are located at Strathfield, Homebush and Flemington.

Strathfield LGA is divided between the Parramatta River and Cooks River catchments. The LGA's main waterways are Saleyards and Powells Creek, in the north of the LGA, which flow to join the Parramatta River at Homebush Bay and Cooks River and Coxs Creek in the south of the LGA, which flow to the southeast to Botany Bay.

# Demography

It is estimated that by 2036, Strathfield LGA's population will number over 80,000 people, which is a significant increase from the 2016 estimated population of 42,400. The areas of highest population increase are in the transport corridors of Homebush, Homebush West and Strathfield Town Centre due to building of new units on land rezoned for medium to high-rise development.

Since World War II, Strathfield has become highly multicultural. After WWII, Strathfield was a destination for many European emigrants and refugees, especially Russian. In more recent times, residents born in China, India and Korea are residing in Strathfield. The most recent Census in 2016 indicated that 56% of the

population was born in countries other than Australia. Outside of those born in Australia, the main countries of birth are India, China, South Korea, Sri Lanka, Nepal, Vietnam, Hong Kong, Lebanon, Philippines and Italy. Nearly 64% of residents speak a language other than English, though most residents speak more than one language. Languages other than English spoken at home include Cantonese, Mandarin, Korean, Tamil and Arabic. 66% are Australian citizens.

According to Census 2016, Strathfield's largest age groups are young people aged 25 to 29 years (12.4%), 30 to 34 years (10.6%) and 20 to 24 years (9.6%). However, due to population growth, most age groups are increasing in numerical population. The median age of Strathfield residents is 32 years.

Family households are the predominant household structure in Strathfield LGA. The average household size is 2.9 persons.

The Strathfield community is highly educated, particularly in comparison to NSW and Australian averages. Census 2016 reports 38% of the population have a bachelor or higher degree compared to 28.3% of the Greater Sydney population.

## **Indigenous People**

The indigenous people of Strathfield are the Wangal clan of the Darug tribe, though little remains of the former Aboriginal history of this area as any visible relics of indigenous occupation such as open campsites, axe grinding grooves and scarred trees are likely to have been removed as the Strathfield district was urbanised from the 1800s.

## History

The first European land grants to free settlers commenced in 1793 in the District of Liberty Plains, partly located within the current Strathfield LGA. Subdivision of land for residential purposes commenced from late 1860s. Establishment of the railway is important to Strathfield's development. Railway stations were built in 1855 (Homebush), 1877 (Redmire, later Strathfield) and Flemington (1884). Strathfield Council was incorporated on 2 June 1885, including the suburbs of Redmire, Homebush and Druitt Town (now Strathfield South). The name Strathfield was derived from a local home called 'Strathfield', originally built for the Lord Mayor of Sydney, Walter Renny in 1868.

Strathfield Council has expanded its boundaries over time. Extensions include: incorporation of Flemington area (1892), amalgamation with Homebush Council (1947), incorporation of west ward of Enfield Council (1949) and adjustments at the northwest boundary with Auburn Council (1992).

#### **Built Form**

The Strathfield Council area contains a number of recognisable architectural styles from each period of Strathfield's residential development commencing c.1870s. These include Victorian, Colonial Georgian, Queen Anne, Federation, Californian Bungalow, Spanish Mission, Tudoresque, Interwar, Post War II, Contemporary and Modern. Significant and rare examples of these architectural styles are protected by statutory heritage listing.

In 1920, Strathfield Council was the first Council to proclaim most of the Council area as a residential district. The proclamation excluded any trades, industries, shops, hotels and residential flats. This proclamation largely stayed in place until 1969 when the Strathfield Planning Scheme Ordinance (SPSO) was adopted. Since 1969, a significant number of residential flat developments have been built, particularly around the commercial centres of Strathfield, Homebush and Homebush West. Since the 1990s several high-rise residential developments were constructed in and around the Strathfield town centre, a trend which continues to meet State Government objectives for population and housing growth for metropolitan Sydney.

# **Geographical Characteristics**

The landform of the Strathfield Council area rises from the low-lying areas to Liverpool Road, which runs along a substantial ridge, and divides the watersheds between the Parramatta and the Cooks River catchments. Strathfield has a number of waterways including Saleyards and Powells Creek which flow into the Parramatta River at Homebush Bay and Coxs Creek and the Cooks River, which flow to the southeast to Botany Bay.

The predominant rock of the area is Ashfield Shale, a unit of the Wianamatta Group of shales. The Wianamatta Group overlies the Hawkesbury Sandstone and represents the most recent of Sydney's sedimentary rocks. The soils are predominantly heavy clays, derived from the underlying shale.

### Flora and Fauna

Urbanisation and land clearing have significantly reduced natural bushland areas in the Strathfield Council area. The remaining bushland areas are fragmented thereby reducing the viability of habitat to support populations of native fauna. The main greenspace types in the Strathfield Council area are confined largely to urban parks and reserves which include bush remnants, revegetated parkland, open parkland, urban neighbourhood parks and wetlands. Cox's Creek Bushland Reserve contains the threatened ecological community of Cooks River/Castlereagh Ironbark Forest, which formerly existed across most of the non-tidal areas prior to clearing for rural and urban development. Revegetated parkland sites consist of mostly native tree, shrub and ground cover species planted in blocks or strips along the upper Cooks River and at Mason Park. Open parkland sites are dominated by open grassed and paved surfaces with some areas of indigenous and exotic vegetation. These are located within residential and industrial areas of the Strathfield I GA. A remnant wetland complex of she-oaks, mangroves and saltmarsh fringe

the mudflats, debris islands, and shallow open water at the Mason Park Wetlands.

# **Residential Development**

The Strathfield Council area is primarily residential with over 33% of total land area occupied by residential property. Residential property ranges from free standing homes and retirement living to medium to high density units and townhouses. There is a wide variety of housing styles ranging from Victorian and Federation period homes to newer architectural styles.

# **Transport**

The Strathfield Council area is known for its major transport systems. Trains and buses (public/private) service the Strathfield Council area including Strathfield, Homebush and Flemington Rail stations. Strathfield is one of the largest stations in Sydney and is part of a network which features metro, regional, freight, country and state rail connections. Strathfield is also serviced by public and private transport systems including buses and taxis. Public transport is provided by and/or regulated by State Government.

The road network in Strathfield LGA includes local and state roads. State roads include the M4 Motorway, Parramatta Road, Liverpool Road, The Boulevarde, Centenary Drive, Homebush Bay Drive and Roberts Road. Council is generally responsible for local roads, while State Government is responsible for State roads including motorways.

Footpaths and cycleways are mainly provided and serviced by Strathfield Council. The Strathfield Council

area has extensive local walkways though streets and parks as well as the Bay to Bay Cycleway, which passes through many different council areas.

#### **Education**

Strathfield is also known as the educational centre of the Inner West. There are a large number of well regarded public and private schools and a university which service all levels of education at all ages. Community information services are provided through the local library service, community and educational organisations. Strathfield has a public library at Homebush, which provides access to books and digital materials, internet services as well as activities and meeting facilities.

#### **Business and Retail**

Strathfield is an important location for business and has the highest amount of developed and undeveloped employment land in the Inner West. Over 20% of land is industrial and railway land. In the 2019 year, it was estimated that over 29,000 jobs were across industries in the Strathfield LGA as well as over 6,200 businesses. In 2019, the estimated Gross Domestic Product (GDP) of Strathfield LGA was an estimated \$4.28 billion and the largest industries include transport, postal and warehousing, retail trade, wholesale trade, construction, education and training.

There are a number of shopping and town centre precincts in Strathfield. Services range from the larger Strathfield Town Centre to smaller village

centres of Homebush, Homebush West, Strathfield South and Cave Road as well as Sydney Markets, suppliers of produce through the State. Shopping centres are generally located near transport interchanges in Strathfield. Shops provide a range of services and food (including restaurants and cafes) to the local community and are operated by private business. Shopping centres including cafes and restaurants that provide opportunities for people to meet and socialise.

### Parks and Recreation

Strathfield is also known for its many parks, open spaces and recreational facilities. 9% of Strathfield's land is dedicated to parks and open space. Strathfield has more parks per capita than any other Council area in the Inner West, ranging from the major parks such as Strathfield Park, Hudson District Park, Airey Park and Mason Park to small neighbourhood parks and open spaces. The Bay to Bay walk and cycleway connects Strathfield from south to north along the Cooks River and Powells Creek.

Parks and recreational facilities are managed by Council. Parks provide a range of services including playgrounds, sporting facilities, amenities and open areas for sport, leisure, event and social gatherings.

There are a wide range of sports facilities in and near the Strathfield LGA including sportsgrounds, regional facilities (Sydney Olympic Park as an example), golf courses, tennis centres, bowling alleys and gyms.







# Part 2A: Long Term Financial Plan 2020-2030

#### Introduction

The 10 year Long Term Financial Plan (LTFP) serves to guide and inform Council's decision-making process in its planning for the delivery of the Community Strategic Plan.

Like most councils in NSW, Strathfield faces a challenge in funding its ongoing operations and maintaining its community assets. The growth in the costs of labour and materials, increasing demand for services, and cost shifting from other levels of government, combined with a legislated cap in revenue generated from rates, have created a challenging financial environment.

The LTFP reflects the Community Strategic Plan. It is also integrated with Council's Asset Management Plan and the Workforce Management Plan.

#### **Financial Indicators**

Key indicators used for measuring the financial sustainability of local councils in NSW are:

Financial Ratios	What it Measures	2019-2020 KPIs v (OLG)
Unrestricted Current Ratio	Measures an organisation's ability to fund its short term liabilities	3.64 (>1.5%)
Building and Infrastructure Renewal	To assess the rate at which these assets are being renewed relative to depreciation	237.19% (>100%)
Outstanding Rates & Charges	The amount of revenues owed to Council	3.36% (<5%)

In addition to the measures of performance outlined above, a key element of financial sustainability is its financial self-sufficiency. Strathfield derives around 63% of its own source revenue of which 49% is from the levying of rates, which is average for councils in the same local government grouping as Strathfield. At the same time employee costs account for around 37% of Council's operating expenditure.

# **Long Term Outlook**

Council's ability to maintain its financial sustainability over the longer term is dependent on factors beyond Council's control. Costs are rising faster than Council's income, and with rates capped it is more difficult to maintain the same standard of services to the community.

A key challenge for Strathfield Council is that despite the NSW State Government's permissible rate pegging increase set at 2.0% for 2021/22 year the average annual increase for salaries and award based growth (including oncosts) is anticipated to be 2.0% to 3.4% from 2021/22 to 2030/31 compounded over the 10 year term. When also considering the weighted average All Groups Consumer Price Index (CPI) of 2.0% to 2.5% it is clear that Council must continue its program implementing service reviews and operational efficiencies to be in a position to deliver a surplus budget result for the operational year and every other year thereafter. This is becoming a major struggle with each year that passes by.

It is also clear that fees and charges will inevitably need to incur some growth in line with inflation, market fluctuations and the costs of service delivery. Strong financial stewardship is a hallmark of this term of Strathfield Council and these increases have been kept to a minimum.

The pressure on Strathfield's finances is shared by all council's across NSW. Council maintains a position that it continues to operate within its means unlike many councils who have been required to apply for special rate variations. Strathfield Council is not intending to do this at present.

IPART NSW are currently indicating that 8 Councils have notified of their intention to apply for an SRV relating for YE 20/21 (this represents 6% of ALL NSW Councils). The breakup of SRV's by regions is "25|75" - 2 Sydney metropolitan councils and 6 regional & rural councils.

#### Sydney metropolitan councils:

- 1. Canterbury Bankstown Council Former Council IPART SRV's granted: 1 (22.5%)
- 2. Georges River Former Council IPART SRV's granted: 1 (20.2%)

#### Regional and rural councils:

- 1. Armidale Regional Council Former Council IPART SRV's granted: 1 (12.3%). Former Council IPART SRV's granted: 1 (8.0%)
- 2. Central Coast Council Former Council IPART SRV's granted: 1 (27.6%)
- 3. Cootamundra-Gundagai Regional Former Council IPART SRV's granted: 3 (22.1%)
- 4. Federation Council Former Council IPART SRV's granted: 2 (35.0%)
- 5. Liverpool Plains Shire Council Previous SRV's granted under IPART: 1 (12.5%)
- 6. Tweed Shire Council Previous SRV's granted under IPART: 1 (2.8%)

# The TOP 10 LARGEST SRV's GRANTED during IPART's SRV role are as follows in order from largest to smallest:

- Balranald Shire Council 70.00% (over 7 yrs) (18/19)
- Parkes Shire Council 52.00% (over 4 yrs) (13/14)
- Maitland City Council 50.75% (over 7 yrs) (14/15)
- North Sydney Council 48.91% (over 6 yrs) (12/13)
- Lake Macquarie City 47.09% (over 7 yrs) (12/13)
- Tenterfield Shire Council 45.00% (over 4 yrs) (14/15)
- Wollondilly Shire Council 43.20% (over 4 yrs) (15/16)
- Waverley Council 40.50% (over 3 yrs) (11/12)
- Newcastle City Council 40.00% (over 5 yrs) (15/16)
- Gloucester Shire Council 39.00% (over 3 yrs) (15/16)

**Note:** The rate peg for 2021-2022 is set at 2.0%.

Updated guidelines for special variations emphasise the important of integrated planning by councils with input from their local communities.

# Funding for Infrastructure Maintenance & Renewal

Council over the next 10 years will continue to upgrade community facilities through the continued implementation of its 10 Year Infrastructure Plan, which is designed to deliver \$46.75m in community infrastructure asset upgrades and renewals over the 4 year delivery plan.

Annexed to this report is a schedule of capital works proposed to be undertaken in 2021-2022.

### **Other Infrastructure Renewal Points**

The 10 Year Financial Plan predictions regarding infrastructure spending are based on current expenditure levels which are indexed.

The Asset Management Plan (separately annexed) provides a strategy for the management of Council's \$475m asset portfolio of Infrastructure, Property and Plant & Equipment. Of these assets, \$361m are depreciating assets that need to be maintained, renewed and eventually replaced. The Asset Management Plan allows Council to make informed decisions on the most cost effective use of its assets over the longer term to achieve the objectives of the Community Strategic plan, and support service delivery within the available resources and risk profile.

In preparing the Asset Management Plan, Council had identified and rectified a small gap in funding for infrastructure renewal which was managed as a priority from 2017-18 onwards leaving a naturally reoccurring balance due to non prioritisation of those assets experiencing infrequent or low useage by the community.

Whilst Council continues to investigate alternate sources of revenue, and has an ongoing program to drive down costs and find efficiencies, Council continues to deliver a zero balance cash budget without allowing it to impact on the renewal of infrastructure as well as the maintenance of those assets. Without addressing this in the Long Term the impact is that Council will see a decrease in the condition of its infrastructure that will leave future generations with a much higher cost to rectify in the future both on the capital renewal as well as the maintenance front. The impact also will flow onto the financial income statement possibly leading to an unsustainable financial operating performance result.

# **Financial Planning Strategies**

The key objective of the Financial Plan remains the achievement of financial sustainability in the medium to long term, whilst still achieving Council's broader community vision and corporate objectives as detailed in Council's Plans.

60

## The Long Term Financial Plan (LTFP)

The LTFP includes:

- Planning assumptions used to develop the Plan
- Key documents:
  - Projected income and expenditure
  - Balance sheet and
  - Cash-flow statement
- Methods of monitoring financial performance
  - Financial modelling Scenario Base Case

The longer the planning horizon, the more general the Plan will be in later years, i.e. the tenth year of the 10 Year Plan does not include specific detail. As decisions are made more detail will be added to the LTFP. As Council finalises its Delivery Program every four years, the first four years of the LTFP will become firmer. As the Operational Plan is completed (annually) the detailed Resourcing Strategy will form the first year of the LTFP. The following diagram illustrates the relationships:

The 10 Year Financial Plan predictions regarding infrastructure spending are based on current expenditure levels which are indexed.

Year 1	Years 2-4	Years 5-10
Detailed resourcing strategy from the Operational Plan	Forward Estimates from the Delivery Program	Financial projections and assumptions

Figure 1 – Relationship between the Operational Plan, Delivery Program and Long Term Financial Plan.

## **Long Term Financial Plan Objectives**

The LTFP intends to achieve the following objectives over the 10 year time-frame:

- Maintain existing service levels to the community
- Maintain a strong cash position
- Maintain a sufficient Employee Leave Entitlement Cash Reserve based on age and entitlements of staff in accordance with Council's Workforce Strategy.
- Capital expenditure on asset renewal, upgrades and extensions represents approximately a range of 30% to 14% of the annual expenditure from year 1 through to year 10.

## Long Term Financial Model – Scenarios

Council has modelled only one long term financial scenario. It has been provided to the Office of Local Government in the inception year of LTFP reporting Council has published the base scenario only which is reflective of Council's current day to day activities and service delivery.

#### Scenario – Base Case

This LTFP is developed using the current base year data and applying projected movements in a number of key drivers over its life.

The following assumptions have been used in the modelling:

Rates	2.0% in Year 1 2.0% in years 2-4 (based on conservative approach; then average 2.0% - 2.2% in years 5-10
User charges & fees	Indexed by average 2.5% in line with CPI growth projections
Interest on investments	2.5% (based on current financial climate)
Grants & contributions	Based on past history
Employee costs	2.0% in year 1-4 2.5% average in years 5-10
Materials & contracts / Other expenses/Utilities	2.1% years 1-10 Utilities average 2.5% years 1-10
Capital Contributions	Year 1-4 in line with current contributions in flow (increase based on current property climate) Average 2.3% for years 5-10

## **Commentary**

In the scenario, after 2021-22 Capital spend of \$15.4m, Council plans to initiate the Depot Relocation (sale of property) project in 2021/22 and have it completed by year 3 (2023/24). Council will maintain capital spending on assets at an expected level of \$5.2m in year 4 then ramp it up from \$5.0m to \$9.0m in years 5 to year 10 based on community needs and priorities.

The following is also noted:

- Income from continuing operations is forecast to exceed expenditure in years 1 to 10.
- Net operating result before capital grants & contributions shows a very small surplus for the ten years just above breakeven mark.
- Balance sheet and cash flow statement forecast shows that Council's cash and investments position has positive growth from year to year.
- Available working capital will be strong for the full 10 years.

Under this scenario, the infrastructure spending is funded mainly from external grants and contributions and some internal reserves ranging from in excess of \$5m to \$12 million per annum from years 1 to 10. Assets are maintained at a fully serviceable level and are renewed/replaced as required.

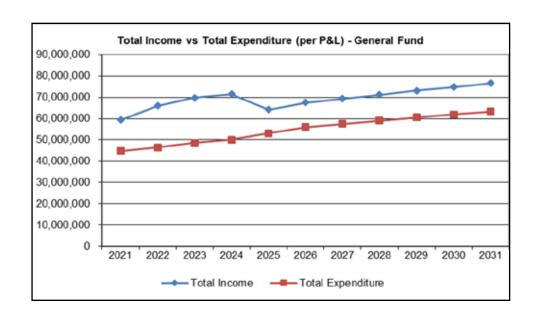


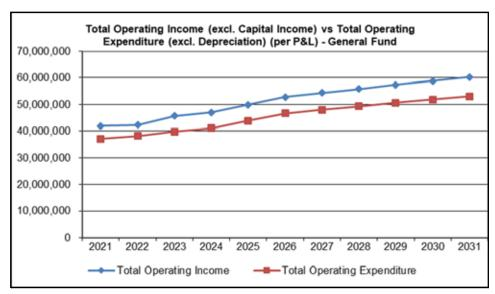
Strathfield Municipal Council 10 Year Financial Plan for the Years ending 30 June 2031												
BALANCE SHEET - GENERAL FUND	Actuals	Current Year					Projecte	d Years				
Scenario: Base Scenario	2019/20	2020/21	2021/22	2022/23	2023/24	2024/25	2025/26	2026/27	2027/28	2028/29	2029/30	2030/31
	\$	\$	\$	\$	\$	\$	\$	\$	\$	\$	\$	\$
ASSETS	_		·	·				·	·	·		<u> </u>
Current Assets												
Cash & Cash Equivalents	5,735,000	16,776,776	25,115,165	32,096,056	9,939,630	17,130,796	32,952,328	46,375,339	55,209,960	63,767,817	80,487,518	95,453,521
Investments	31,000,000	31,000,000	33,000,000	58,000,000	33,000,000	34,000,000	34,500,000	32,000,000	34,000,000	33,500,000	33,500,000	35,700,000
Receivables	3,977,000	3,880,495	4,007,748	4,601,812	4,727,031	4,701,093	5,205,699	5,448,362	5,700,688	5,961,575	6,193,996	6,433,121
Inventories	84,000	113,535	114,900	113,928	116,800	119,727	122,354	125,039	127,783	130,588	133,453	136,382
Other	245,000	160,095	163,340	167,270	171,249	179,555	188,111	192,535	197,078	201,740	206,108	210,577
Total Current Assets	41,041,000	51,930,902	62,401,153	94,979,066	47,954,710	56,131,171	72,968,492	84,141,276	95,235,508	103,561,720	120,521,076	137,933,601
Non-Current Assets												
Investments				_	_	_	_	_	_	_	_	_
Receivables	233,000	197,461	190,630	222,328	230,927	256,530	284,639	294,898	305,545	316,594	325,515	334,689
Inventories	-	-	-	,		-			-	-	-	-
Infrastructure, Property, Plant & Equipment	474,781,000	479,082,252	486,787,091	505,148,706	528,342,221	523,877,221	519,348,562	514,755,466	510,097,152	505,372,829	500,581,705	495,722,978
Total Non-Current Assets	475,014,000	479,279,713	486,977,722	505,371,034	528,573,148	524,133,751	519,633,200	515,050,365	510,402,697	505,689,423	500,907,220	496,057,667
TOTAL ASSETS	516,055,000	531,210,615	549,378,875	600,350,100	576,527,858	580,264,922	592,601,693	599,191,640	605,638,205	609,251,143	621,428,296	633,991,268
LIABILITIES Current Liabilities												
Bank Overdraft	-	-		-	-	-	-	-	-	-	-	-
Payables	12,707,000	13,147,896	13,552,380	14,678,569	15,224,483	12,877,128	13,071,503	13,174,794	13,281,025	13,390,282	13,490,488	13,593,062
Contract liabilities	426,000	671,037	805,840	824,705	839,724	631,562	646,644	662,088	677,901	694,092	710,671	727,646
Borrowings	-	-	-	836,814	853,704	870,936	888,515	906,449	924,745	943,411	962,453	981,879
Provisions	4,439,000	4,491,722	4,491,722	4,491,722	4,491,722	4,491,722	4,491,722	4,491,722	4,491,722	4,491,722	4,491,722	4,491,722
Total Current Liabilities	17,572,000	18,310,655	18,849,942	20,831,810	21,409,633	18,871,348	19,098,385	19,235,053	19,375,393	19,519,507	19,655,334	19,794,310
Non-Current Liabilities												
Borrowings				18,410,660	17,556,955	16,686,020	15,797,505	14,891,056	13,966,311	13,022,900	12,060,447	11,078,568
Provisions	242,000	189,278	189,278	189,278	189,278	189,278	189,278	189,278	189,278	189,278	189,278	189,278
Total Non-Current Liabilities	242,000	189,278	189,278	18,599,938	17,746,233	16,875,298	15,986,783	15,080,334	14,155,589	13,212,178	12,249,725	11,267,846
TOTAL LIABILITIES	17,814,000	18,499,933	19,039,220	39,431,748	39,155,866	35,746,646	35,085,168	34,315,387	33,530,982	32,731,685	31,905,059	31,062,156
Net Assets	498,241,000	512,710,682	530,339,655	560,918,352	537,371,992	544,518,277	557,516,525	564,876,253	572,107,224	576,519,458	589,523,237	602,929,112
EQUITY					·			·	·	·	·	· ·
Retained Earnings	213,449,000	227,918,682	245,547,655	276,126,352	252,579,992	259,726,277	272,724,525	280,084,253	287,315,224	291,727,458	304,731,237	318,137,112
Retained Earnings Revaluation Reserves	284,792,000	284,792,000	284,792,000	284,792,000	284,792,000	284,792,000	284,792,000	284,792,000	284,792,000	284,792,000	284,792,000	284,792,000
Council Equity Interest	498.241.000	512.710.682	530.339.655	560.918.352	537.371.992	544.518.277	557.516.525	564.876.253	572.107.224	576.519.458	589.523.237	602.929.112
Total Equity	498,241,000	512,710,682	530,339,655	560,918,352	537,371,992	544,518,277	557,516,525 557,516,525	564,876,253	572,107,224	576,519,458	589,523,237	602,929,112
1. 3				, ,	,,	. ,,	, ,	,,	. ,,	,,	,,	,,

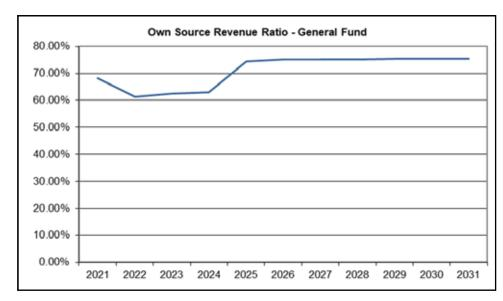
Strathfield Municipal Council												
10 Year Financial Plan for the Years ending 30 June 2031												
CASH FLOW STATEMENT - GENERAL FUND	Actuals	Current Year					Projected	d Voors				
Scenario: Base Scenario	2019/20	2020/21	2021/22	2022/23	2023/24	2024/25	2025/26	2026/27	2027/28	2028/29	2029/30	2030/31
Scenario. Dase Scenario	2019/20	2020/21 \$	\$	2022/23 \$	2023/24 \$	2024/25 \$	2025/26 \$	2026/27 \$	2027728 \$	2026/29 \$	2029/30 \$	2030/31
Cash Flows from Operating Activities	3	3	a a	ų.	4	•	φ	Φ	4	Φ	Ψ	
Receipts:												
Rates & Annual Charges	30,794,000	31,357,867	33,066,707	33,911,071	34,758,743	35,627,604	36,344,066	37,072,126	37,814,777	38,572,311	39,345,027	40,133,229
User Charges & Fees	3.950.000	4,537,551	4,892,501	4,987,855	5,112,278	5,239,461	5,370,261	5,504,405	5,641,901	5,782,832	5,927,284	6,075,345
Investment & Interest Revenue Received	940.000	674.702	319,947	287,333	419,434	359,779	354,998	366,707	374,352	383,596	393,121	402,643
Grants & Contributions	11,733,000	18,946,979	25,606,543	26,173,346	26,564,501	16,433,934	16,844,754	17,232,183	17,628,523	18,033,980	18,448,761	18,873,083
Bonds & Deposits Received	232,000		-	-	-	-	-	· · ·	· · ·	-	-	-
Other	2,004,000	4,125,934	3,131,343	3,825,405	4,555,127	6,347,217	8,070,719	8,902,484	9,475,057	10,074,762	10,529,393	10,961,351
Payments:												
Employee Benefits & On-Costs	(19,055,000)	(19,164,933)	(20,569,469)	(21,336,718)	(22,175,796)	(24,032,100)	(25,873,713)	(26,733,053)	(27,578,960)	(28,453,954)	(29,199,066)	(29,957,234)
Materials & Contracts	(6,865,000)	(6,467,078)	(6,405,190)	(6,326,608)	(6,490,672)	(6,616,574)	(6,759,236)	(6,943,824)	(7,094,367)	(7,248,167)	(7,408,963)	(7,569,725)
Borrowing Costs	-	-	-	(360,416)	(377,306)	(360,416)	(343,184)	(325,605)	(307,671)	(289,375)	(270,709)	(251,667)
Other	(8,531,000)	(11,068,218)	(11,254,339)	(11,748,863)	(12,018,338)	(12,755,472)	(13,549,563)	(13,891,004)	(14,231,021)	(14,580,817)	(14,895,653)	(15,216,441)
Net Cash provided (or used in) Operating Activities	15,202,000	22,942,805	28,788,044	29,412,404	30,347,971	20,243,434	20,459,102	21,184,420	21,722,591	22,275,168	22,869,195	23,450,583
Cash Flows from Investing Activities												
Receipts:												
Sale of Investment Securities	31,000,000		32,000,000	33,500,000	42,000,000	34,000,000	31,500,000	37,000,000	32,000,000	30,500,000	31,000,000	35,000,000
Sale of Infrastructure, Property, Plant & Equipment	457,000	843,028	635,000	10,051,000	667,200	683,800	697,476	711,426	725,654	740,167	754,970	770,070
Purchase of Investment Securities	(32,000,000)	-	(34,000,000)	(58,500,000)	(17,000,000)	(35,000,000)	(32,000,000)	(34,500,000)	(34,000,000)	(30,000,000)	(31,000,000)	(37,200,000)
Purchase of Infrastructure, Property, Plant & Equipment	(23,808,000)	(12,744,056)	(15,084,655)	(26,729,986)	(32,334,784)	(7,882,363)	(5,464,110)	(5,584,320)	(5,707,175)	(5,832,733)	(5,961,053)	(6,092,197)
Net Cash provided (or used in) Investing Activities	(24,351,000)	(11,901,028)	(16,449,655)	(41,678,986)	(6,667,584)	(8,198,563)	(5,266,634)	(2,372,895)	(6,981,521)	(4,592,566)	(5,206,083)	(7,522,127)
not cash promata (or assa m) mreeming / earning	(21,001,000)	(11,001,020)	(10,110,000)	( , , )	(0,007,007)	(0,100,000)	(0,200,001)	(2,0.2,000)	(0,001,021)	(1,002,000)	(0,200,000)	(,,022,,121)
Cash Flows from Financing Activities												
Receipts:												
Proceeds from Borrowings & Advances	-	-	-	20,000,000	-	-	-	-	-	-	-	-
Payments:												
Repayment of Borrowings & Advances			-	(752,527)	(836,814)	(853,704)	(870,936)	(888,515)	(906,449)	(924,745)	(943,411)	(962,453)
Net Cash Flow provided (used in) Financing Activities	-	-	-	19,247,473	(836,814)	(853,704)	(870,936)	(888,515)	(906,449)	(924,745)	(943,411)	(962,453)
Net Increase/(Decrease) in Cash & Cash Equivalents	(9,149,000)	11,041,776	12,338,389	6,980,891	22,843,574	11,191,166	14,321,532	17,923,011	13,834,621	16,757,857	16,719,701	14,966,004
plus: Cash & Cash Equivalents - beginning of year	14,884,000	5,735,000	16,776,776	29,115,165	36,096,056	58,939,630	70,130,796	84,452,328	102,375,339	116,209,960	132,967,817	149,687,518
Cash & Cash Equivalents - end of the year	5,735,000	16,776,776	29,115,165	36,096,056	58,939,630	70,130,796	84,452,328	102,375,339	116,209,960	132,967,817	149,687,518	164,653,521
Cash & Cash Equivalents - end of the year	5,735,000	16,776,776	29,115,165	36,096,056	58,939,630	70,130,796	84,452,328	102,375,339	116,209,960	132,967,817	149,687,518	164,653,521
Investments - end of the year	31,000,000	31,000,000	33,000,000	58,000,000	33,000,000	34,000,000	34,500,000	32,000,000	34,000,000	33,500,000	33,500,000	35,700,000
Cash, Cash Equivalents & Investments - end of the year	36,735,000	47,776,776	62,115,165	94,096,056	91,939,630	104,130,796	118,952,328	134,375,339	150,209,960	166,467,817	183,187,518	200,353,521
Representing:												
- External Restrictions	15,980,000	24,916,643	26,997,272	29,683,772	24,511,403	31,646,403	39,706,667	44,927,321	49,313,436	52,870,226	56,603,055	63,517,441
- Internal Restrictions	13,920,000	15,151,787	16,946,286	44,437,286	12,247,086	12,083,786	17,516,404	18,047,336	20,179,043	24,414,042	28,754,916	33,204,311
- Unrestricted	6,835,000	7,708,346	18,171,607	19,974,998	55,181,141	60,400,607	61,729,258	71,400,681	80,717,481	89,183,549	97,829,547	103,631,769
	36,735,000	47,776,776	62,115,165	94,096,056	91,939,630	104,130,796	118,952,328	134,375,339	150,209,960	166,467,817	183,187,518	200,353,521

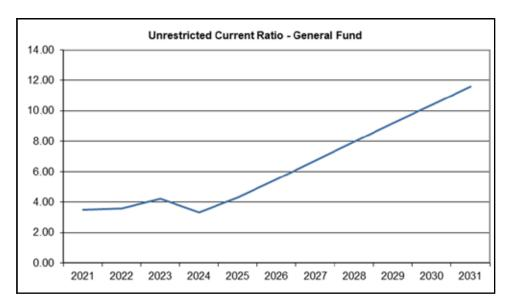
Strathfield Municipal Council 10 Year Financial Plan for the Years ending 30 June 2031												
INCOME STATEMENT - GENERAL FUND								v				
	Actuals	Current Year					Projected					
Scenario: Base Scenario	2019/20	2020/21	2021/22	2022/23	2023/24	2024/25	2025/26	2026/27	2027/28	2028/29	2029/30	2030/31
	\$	\$	\$	\$	\$	\$	\$	\$	\$	\$	\$	\$
Income from Continuing Operations												
Revenue:												
Rates & Annual Charges	31,089,000	31,214,891	33,096,793	33,924,300	34,772,300	35,641,500	36,355,481	37,083,769	37,826,654	38,584,426	39,357,384	40,145,833
User Charges & Fees	3,551,000	4,998,485	4,879,200	4,998,800	5,123,700	5,251,100	5,382,268	5,516,712	5,654,515	5,795,762	5,940,537	6,088,929
Other Revenues	2,784,000	3,351,153	3,032,000	4,289,696	4,651,812	6,430,133	8,484,025	9,035,954	9,614,177	10,219,746	10,640,659	11,076,131
Grants & Contributions provided for Operating Purposes	2,957,000	2,375,060	2,389,300	2,449,050	2,510,200	2,572,900	2,632,077	2,692,614	2,754,545	2,817,899	2,882,711	2,949,013
Grants & Contributions provided for Capital Purposes	8,928,000	16,513,000	23,196,704	23,722,500	24,053,100	13,892,000	14,211,516	14,538,381	14,872,764	15,214,837	15,564,778	15,922,768
Interest & Investment Revenue	749,000	817,500	389,200	399,000	409,000	419,200	429,680	440,422	451,433	462,718	474,286	486,143
Other Income:												
Rental Income	962,000		-	-		-	-					
Total Income from Continuing Operations	51,020,000	59,270,089	66,983,196	69,783,346	71,520,112	64,206,833	67,495,045	69,307,853	71,174,086	73,095,388	74,860,356	76,668,818
Francis from Continuing Operations												
Expenses from Continuing Operations	10.011.000	10 000 700	00 570 040	04 000 400	00 000 700	04.000.000	05.040.040	00 705 444	07.040.405	00 400 000	00 007 007	00 000 015
Employee Benefits & On-Costs	18,914,000	19,892,793	20,578,246	21,362,400	22,202,700	24,099,689	25,946,248	26,765,114	27,612,125	28,488,262	29,227,997	29,986,915
Borrowing Costs			-	360,416	377,306	360,416	343,184	325,605	307,671	289,375	270,709	251,667
Materials & Contracts	7,498,000	6,309,789	6,432,291	6,362,050	6,522,700	6,686,500	6,831,652	6,979,951	7,131,464	7,286,260	7,444,412	7,605,991
Depreciation & Amortisation	7,453,000	6,765,000	7,741,865	7,912,186	8,086,254	8,288,300	8,437,489	8,589,364	8,743,973	8,901,364	9,061,589	9,224,697
Other Expenses	8,457,000	10,982,825	11,261,822	11,757,596	12,027,512	12,775,644	13,569,572	13,900,379	14,240,691	14,590,791	14,904,418	15,225,422
Net Losses from the Disposal of Assets	1,139,000	850,000	340,000	850,000	850,000	850,000	868,650	887,711	907,192	927,102	947,451	968,249
Total Expenses from Continuing Operations	43,461,000	44,800,407	46,354,224	48,604,648	50,066,472	53,060,549	55,996,796	57,448,125	58,943,115	60,483,154	61,856,577	63,262,943
Operating Result from Continuing Operations	7,559,000	14,469,682	20,628,973	21,178,698	21,453,640	11,146,284	11,498,249	11,859,728	12,230,971	12,612,234	13,003,779	13,405,875
Operating Nesdit from Continuing Operations	7,339,000	14,405,002	20,020,973	21,170,090	21,433,040	11,140,204	11,430,243	11,039,720	12,230,37 1	12,012,234	13,003,779	13,403,673
Discontinued Operations - Profit/(Loss)			_	_	_	_	_	_	_	_	_	_
Net Profit/(Loss) from Discontinued Operations			-	_	_	_	_	_	_	_	_	
,,												
Net Operating Result for the Year	7,559,000	14,469,682	20,628,973	21,178,698	21,453,640	11,146,284	11,498,249	11,859,728	12,230,971	12,612,234	13,003,779	13,405,875
					·	·	·				<u> </u>	
Net Operating Result before Grants and Contributions provided for												
Capital Purposes	(1,369,000)	(2,043,318)	(2,567,731)	(2,543,802)	(2,599,460)	(2,745,716)	(2,713,267)	(2,678,653)	(2,641,793)	(2,602,603)	(2,561,000)	(2,516,893)

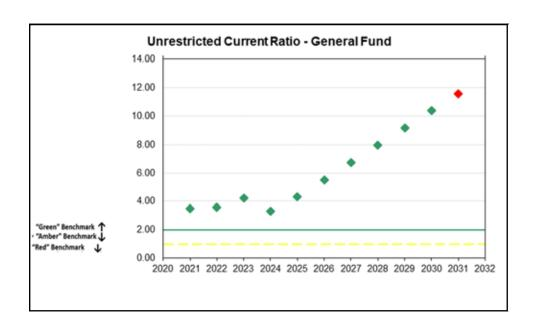


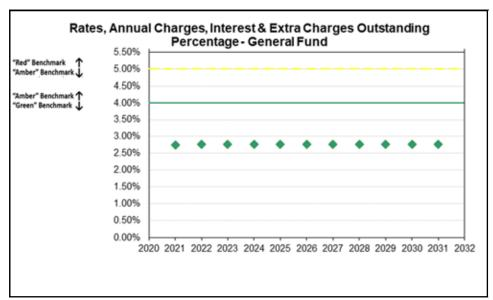


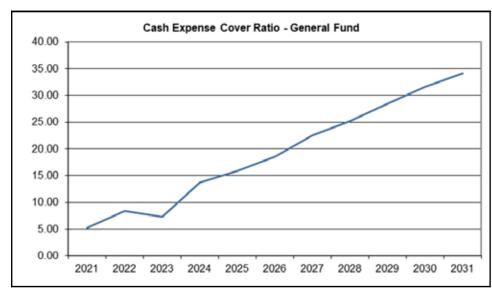


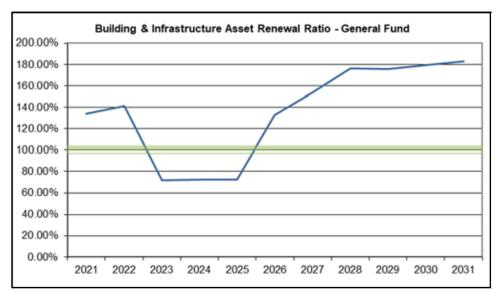














# Part 2B: Workforce Management Plan

# Message from the Chief Executive Officer

Our ten year Community Strategic Plan (CSP) concentrates on 5 key directions to ensure Strathfield Council are attending to the community's priorities. The CSP directions are:

Connectivity

Community Wellbeing Civic Pride and Place Management

Liveable Neighbourhoods Responsible Leadership

Our *One Team, One Council, Moving Forward* is Council's Workforce Management Plan that supports Council's values and key directions and assists Council in achieving its community vision.

The strategies identified will enable Council to evolve and attain a flexible, adaptable workforce and responsive to the Community's needs in the future, resulting in improved infrastructure, services delivery, and overall community satisfaction.

Our Workforce Management Plan will continue to adapt year on year to respond to the challenges Council faces with the emergence of new technology, an ageing workforce, skill and gender gaps as well as attraction and retention of skilled leaders and employees.

Council can only succeed with the right people in the right jobs. We acknowledge that to deliver for the Community successfully, a major focus needs to be on our people. We aspire to be *One Team*, *One Council Moving Forward* for years to come.



Henry T. Wong CEO March 2021





#### Introduction

The NSW Government's Integrated Planning and Reporting Framework require Councils to review and develop strategies pertaining to financial, asset management and workforce planning and form the Resourcing Strategy for the Council.

The Resourcing Strategy supports and enables the four year Delivery Program and the one year Operational Plan for Council.

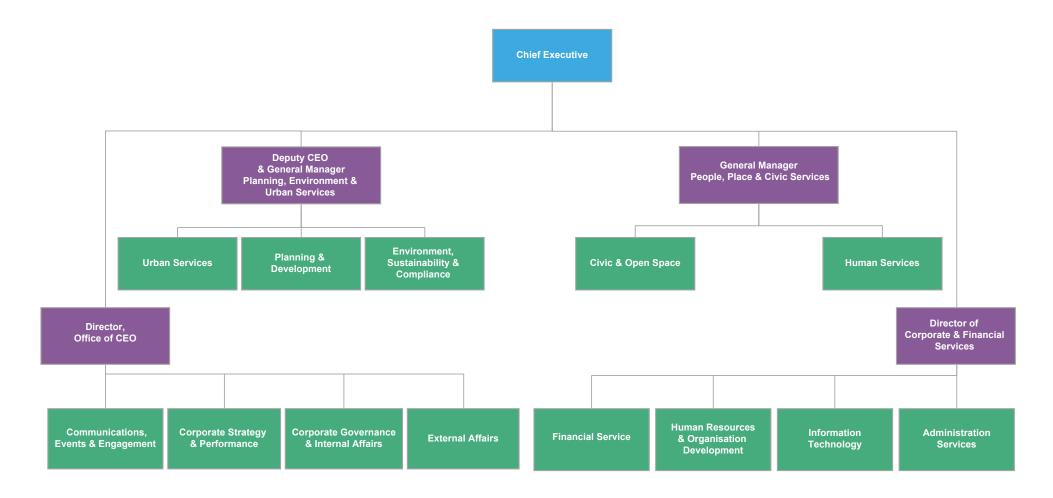
Workforce planning is a continual process of identifying the strengths and opportunities for enhancement of the workforce; identifying threats and risks posed by internal or external factors; establishing future workforce requirements; and reviewing the effectiveness of strategies that ultimately aim to enhance and develop the collective capacity and capability of the workforce to deliver services to the communities within the Strathfield Local Government Area.

The following pages set out Council's functional structure; profiles the current workforce; identifies challenges that Council's workforce is projected to face in coming years; and specifies a series of strategies to enhance Strathfield Council's efficient, effective, adaptable and resilient workforce.



#### **Our Functional Organisational Profile**

\*as at December 2020



## Workforce Profile as at February 2021

No.	Торіс	Numbers	%
1	Approved number of positions	206.5	
2	Headcount	197	
3	Female employees	73	
4	Male employees	124	
5	Female employees at Manager Level and above	14	
6	Male Employees at Manager Level and above	19	
7	Number of new starters in financial year	32	
8	Number of new starters (Full-Time)	28	
9	Number of new starters (Part-Time)	2	
10	Number of new starters (Casuals)	2	
11	WP Tenure - Number of staff with 0-5 years	150	76.14%
12	WP Tenure - Number of staff with 6-10 years	15	7.61%
13	WP Tenure - Number of staff with 11-15 years	12	6.09%
14	WP Tenure - Number of staff with 16-20 years	7	3.55%
15	WP Tenure - Number of staff with 21-25 years	7	3.55%
16	WP Tenure - Number of staff with 26+ years	6	3.05%

No.	Торіс	Numbers	%
17	Average length of service (in years)	6.11	
18	Number of employees over the length of service average	47	
19	Total Staff Exit	31	
20	Total number of voluntary separations	16	
21	Total number of involuntary separations	15	
22	Staff turnover in first year of employment	7	
23	Female first year turnover rate	5	
24	Male first year turnover rate	2	
25	Staff not completing Probation	5	
26	Training spent per FTE p/a	661.8	
27	WD - Age - Number of staff aged 15 to 25	13	6.60%
28	WD - Age - Number of staff aged 26 to 35	47	23.86%
29	WD - Age - Number of staff aged 36 to 45	59	29.95%
30	WD - Age - Number of staff aged 46 to 55	42	21.32%
31	WD - Age - Number of staff aged 56 to 65	30	15.23%
32	WD - Age - Number of staff aged 65 or older	6	3.05%
33	Average age of staff (in years)	43	

#### **Workforce Challenges**

The Human Resources and Organisational Development Section has undertaken a review of the industry, society and the workplace to identify workforce challenges that have informed the strategy and plans set out in this document. The identified challenges are:



#### **Workforce Strategy**

This document, **One Team, One Council Moving Forward** represents our overall workforce strategy for how we will support our workforce in response to the challenges identified. By identifying Key Improvement Areas, we have established a framework on where to focus our attention.

Key Improvement Areas

- Leadership
- Talent
- Capability
- Adaptive and Resilient Culture

### Leadership

Encouraging open and honest communication among leaders and employees will enhance employee engagement and help drive high performance at Strathfield Municipal Council.

Key Improvement Area	Priority	Strategy	Measurement
Leadership	Communication	<ul> <li>Implement Leadership Development Program</li> <li>Build a culture of open communication where feedback from staff is welcomed by senior leaders</li> <li>Create forums for senior leaders to listen to staff's concerns</li> <li>Assess current communication channels and adjust them in order to enhance how senior leaders keep staff informed of Council's matters</li> </ul>	<ul> <li>100% senior management participation in Leadership Development Program</li> <li>Hogan 360 and staff surveys</li> </ul>
	Values	Facilitate Values Refresher sessions for leaders	Hogan 360 and staff surveys

#### **Talent**

Having skilled individuals at all levels of the organisation is critical in creating and sustaining a high performance workforce.

Key Improvement Area	Priority	Strategy	Measurement
	Recruitment and Selection	<ul> <li>Develop selection panels' capability to select the right individual for the right job (meritocracy)</li> <li>Introduce psychometric testing for the recruitment of all leader roles</li> </ul>	<ul> <li>90% of selections are as suggested by psychometric results</li> <li>Keep the voluntary turnover rate to &lt;12%</li> </ul>
	Skill Shortages	<ul> <li>Identify skill-shortage gaps in key areas and develop and implement targeted attraction strategies to address them</li> <li>Provide career development opportunities to employees to transition into skill-shortage jobs</li> </ul>	Achieve participation rates of better than 75%
Talent	Talent Management and Succession Planning	<ul> <li>Implement Leadership Development Program</li> <li>Recruit the best available talent</li> <li>Developing and retaining the next generation of leaders</li> <li>Manage an aging workforce</li> </ul>	<ul> <li>100% senior management participation in Leadership Development Program</li> <li>The Hogan profiling in recruitment</li> <li>Develop succession plans for key areas of the business by December 2021</li> </ul>
	Employee Value Proposition	Develop a strong online campaign highlighting benefits of working at Council, especially 35 hours, four day work week	Increase in job applicant response rate for shortage skills jobs within six months of rollout
	Diversity and Inclusion	<ul> <li>Include an EEO goal in leaders IDPs</li> <li>Enhance flexible working arrangements to target females with caring responsibilities</li> <li>Introduce a marketing campaign to promote diversity and inclusion in the workplace</li> </ul>	Increase female participation in Council's workforce from last reviewed year

### Capability

Developing leaders and employees is important to improve employee engagement, enhance Council's performance and position Council a step ahead to serving the community of the future.

Key Improvement Area	Priority	Strategy	Measurement
	Organisational Capability	Examine Council's SWOT, identify organisational capabilities required and implement HR, leadership and organisational practices aligned to Council's CSP	Improvement in all key HR metrics year on year
	Competencies	Review Competencies for each role	Improvement in all key HR metrics year on year
		<ul> <li>Ensure candidates are supported from the moment they apply to Council to the end of their probation period if selected</li> <li>Implement Compliance Training Program</li> </ul>	Feedback from staff is positive across all milestones of Council's Induction and Onboarding processes
Canability	Employee Development	<ul> <li>Implement Employee Development Program</li> <li>Create IDPs</li> </ul>	<ul> <li>The voluntary turnover rate of &lt;12%</li> <li>Post-training survey of participants about their Learning and Development experience.</li> </ul>
Capability	Performance Management	<ul> <li>Review and enhance the Council's performance management process and system</li> <li>Facilitate employee performance reviews</li> <li>Introduce a simplified performance management process by December 2021</li> </ul>	<ul> <li>Implement a staff enagment APP</li> <li>Staff are rewarded for superior performance</li> </ul>
	Reward and Recognition	<ul> <li>Introduce informal recognition initiatives</li> <li>Enhance Employee Service Awards</li> </ul>	Staff are regularly recognised for their superior performace
	Managing Council's ageing workforce - Transition to Retirement (TTR)	<ul> <li>Promote TTRs</li> <li>Adapt flexible working arrangements to cater for TTR</li> <li>Ensure knowledge is shared by TTR employees with less experienced employees</li> </ul>	<ul> <li>Retention of older members of staff in productive and fulfilling roles</li> <li>Survey of staff 60 years old and over</li> </ul>

#### **Adaptive and Resilient Culture**

Senior leaders play a very important role in developing a positive and professional work environment, creating a sustainable and high performing culture. Given the highly volatile and challenging societal environment e.g. Covid – 19 this element is most important for operational and personal reasons, e.g. psychological fitness of individuals.

A best practice approach to leadership will contribute to engaging Council's staff and bring forward their best contribution to the organisation.

	Key Improvement Area	Priority	Strategy	Measurement
Culture		Culture Management	<ul> <li>Implement Leadership Development Program</li> <li>Reinforce Council's collective sense of purpose</li> <li>Facilitate Values Refresher sessions</li> <li>Leaders to reinforce desired behaviours when making salary review and step progression decisions</li> <li>Leaders and HR&amp;OD team members to become the custodians of Council's culture and values</li> </ul>	Staff and Hogan 360 Surveys
	Cultura	Change Management	Develop and launch Council's Change Management Model to be used by all leaders to ensure a consistent approach to change management is used across Council when implementing any system, process or culture change	• >90% meeting the goals and outcomes setout in the strategy
	Culture	Employee Relations	Maintain the Employee Relations strategy to enable a positive work environment, increase communication with employees and reduce employee grievances	<ul><li>Quarterly Staff Newsletters</li><li>Adhoc and structured surveys</li></ul>
			Review the salary structure and adopt a system that reflects the value of jobs and ensures fair compensation	Staff remuneration is in line with the Council's Salary Administration System
		Values	Identify and recognise examples of where a display of values are being lived at work and document hen they happen by a written recognition attached to Personnel File	The number of staff recognised for displaying Council's Values at work

#### Review

This Workforce Management Strategy was reviewed and updated in February 2021. The plan shall be reviewed, updated and enhanced on an ongoing basis and at least annually to reflect changes within the Council's business environment, societal environment (e.g. health directives) and projected impacts on the capacity of the workforce.

## Part 2C - Asset Management Policy

#### 1 Introduction

#### 1.1 Title and Commencement

This policy is titled Asset Management Policy.

# 1.2 Background and Purpose of Policy

The charter of local government established in the Local Government Act 1993 provides a set of principles that guide councils in the carrying out of their functions. In connection with asset management, the charter states that Council must:

- Provide directly or on behalf of other levels of government, after due consultation, adequate, equitable and appropriate services and facilities for the community and to ensure that those services and facilities are managed efficiently and effectively
- Have regard to the long term and cumulative effects of its decisions
- Bear in mind that it is the custodian and trustee of public assets and to effectively plan for, account for and manage the assets for which it is responsible
- Engage in long-term strategic planning on behalf of the local community.

The purpose of this policy is to guide the strategic management of Council's assets to ensure the sustainability, equity and affordability of Council's asset management for present and future Strathfield communities.

In 2009, the Local Government Act was amended to establish the integrated planning and reporting framework, which requires that council develops resourcing strategies, including asset management, to support strategies set out in the Community Strategic Plan and Delivery Program. Underpinning the planning and reporting framework is the need for council to take a long-term view when making decisions and the need to consider social, economic and environmental and civic leadership outcomes, also known as the 'quadruple bottom line (QBL)'. Asset Management Strategies must include an Asset Management Policy.

#### 1.3 Objectives of the policy

The objectives of the policy is to set out a framework for implementing consistent asset management processes and ensure that adequate provision is made for long-term and sustainable asset management, which requires that:

- Assets are managed in accordance with relevant legislation, best practice, appropriate accounting standards and reporting requirements
- Assets management reflects the community's vision and priorities and is integrated with Council's Community Strategic Plan and Delivery Program
- 'Whole of life cost' approach is taken to asset management in the development of operational, maintenance, renewal, augmentation and investment
- Asset management is measured against defined levels of service
- "Quadruple bottom line" (QBL) sustainability outcomes are considered in development of strategies and policies.

#### 1.4 Coverage of the Policy

This policy applies to all assets owned or controlled by Council and forms part of the resourcing strategy which supports Council's Community Strategic Plan whilst meeting the outcomes of the integrated planning and reporting framework in accordance with the Local Government Act 1993 and Office of Local Government's Integrated Planning and Reporting Guidelines and Manual.

#### 1.5 Definitions

Council 'assets' are infrastructure assets and include but are not limited to:

- Buildings
- Roads and associated infrastructure
- Drainage and stormwater infrastructure
- Public open space and facilities such as playgrounds and sportsfields

Asset Management is the bringing together of management, financial, economic, engineering, and other disciplines applied to physical assets with the objective of providing the required level of service in the most cost effective manner.

Asset Management Strategy covers the development and implementation of plans and programs for asset creation, operation, maintenance, rehabilitation/replacement, disposal, and performance monitoring to ensure that the desired level of service and other operational objectives are achieved at optimum cost.

Level of Service is the defined service quality for a particular service against which service performance may be measured. Service levels usually relate to quality, quantity, reliability, responsiveness, statutory functional requirements, environmental, acceptability and cost.

Life Cycle is the cycle of activities that an asset (or facility) goes through while it retains an identity as a particular asset i.e. from planning and design through to decommissioning or disposal. It should be noted that infrastructure assets may have an indeterminate life and as such this definition may not apply.

"Strathfield 2030" is Council's Community Strategic Plan. This plan is Council's highest level plan that identifies the community's priorities and aspirations for the future and the plan strategies for achieving these goals.

"Sustainabilty" for the purposes of this policy means Quadruple Bottom Line (QBL) - economic, environmental, social and civic leadership considerations that underpin Council's strategic and resourcing strategies.

82

#### 2 Policy Statement

Strathfield Council owns and/or operates a significant portfolio of assets. As custodian of the assets, Council is responsible for establishing and implementing optimal asset management strategies and practices that enable the assets to be sustained and related levels of service acceptable to the community to be provided at the minimal life cycle cost (LCC) whilst controlling exposure to risk and loss.

In order to achieve this, Council is committed to the following principles:

- Asset management strategy and planning will integrate with and support the vision, desired outcomes and objectives of the Community Strategic Plan, Delivery Program and Council policies and procedures.
- Development of asset management strategies will reflect the infrastructure requirements of present and future members of our community.
- 'Whole of life' costs will be used as basis for making decisions regarding asset acquisition, use, replacement, maintenance and disposal. Life cycle costs will be considered in all decisions relating to new services and assets as well as upgrading existing services and assets.
- Council provided infrastructure will be planned, designed, constructed, costed and maintained to ensure that the management of the infrastructure is sustainable.
- Third party agreement for use of Council's infrastructure such as Council facilities will include

- provisions that recognise and support sustainable management of the relevant asset.
- A strategic and systematic approach to asset management that meets legislative requirements, embraces industry standards and best practice will be applied throughout Council.
- Councillors are responsible for ensuring that sufficient resources are available and applied to manage Council's assets and the longer term and cumulative effect of decision making is considered when determining Council policy, plans and strategies.
- The Chief Executive Officer and/or authorised officers are responsible for managing the assets in accordance with this Policy, Council's adopted Asset Management Strategy, and related Asset Management Plans.
- Assets will be accounted for in accordance with the requirements of the appropriate accounting standards and reporting requirements.
- Council will develop and review its Asset
   Management Plans on a minimum four year cycle.
- Council will maintain and update its asset management system with comprehensive information of all infrastructure assets.
- Council's asset management capabilities will be regularly reviewed and improved through necessary advances in technology, systems and processes and training.





## Part 2C - Asset Management Strategy

#### 1. Introduction

#### 1.1 Background

Strathfield Council is following the guidelines that accompany the Local Government Amendment (Planning and Reporting) Act 2009 in the development of this strategic asset management plan. The Act makes the development of a strategic asset management plan a mandatory requirement for NSW local governments.

The primary role of assets is to support the delivery of services that deliver Council's long term objectives. As Council's assets age there are increased maintenance, refurbishment and disposal costs which increase the cost of the services that they support.

The cost of asset creation or acquisition is generally less than 20% of the life cycle cost of an asset which includes operation, refurbishment and disposal costs. Before any asset is purchased or constructed the life cycle costs and risks are considered as they will place an increased burden on Council's maintenance budget. In an extreme position, Councils can make themselves financially unsustainable in the longer term with an aggressive asset creation program that does not consider the life cycle costs.

The objective of this plan is to identify the balance between service delivery requirements to maximise the achievement of Council's long term objectives and the life cycle costs of asset ownership within agreed risk tolerances. The information currently available for each asset groups dictates the level of sophistication of the strategy for that asset class.

#### 1.2 Planning Relationships

The current council planning framework has been revised to align with the legislated planning framework in the Local Government Amendment (Planning and Reporting) Act 2009 and the Integrated Planning and Reporting Guidelines for Local Government in NSW. This plan has been developed in line with the legislated framework and guidelines.

The legislated framework addresses the balance between the resources available against the long term aspiration objectives of Council to ensure that there is not an over commitment to resources (particularly assets) in the short term.

Community Strategic Plan 10+ years Delivery Resourcing **Program** 4 years Strategy Community Long term financial **Engagement** planning **Operational** Perpetual monitoring & review **Annual** Report

The long term community strategic plan for Strathfield Council is outlined in *Strathfield 2030*. This document provides a series of strategic drivers for the community with each driver having a number of goals and strategic actions to achieve the desired goals. It should be noted that *Strathfield 2030* includes objectives in which Council will perform an advocacy role of guiding the private sector and other entities in delivering the objectives in the plan.

The key strategic priorities have been developed and linked to a strategy in the long term community strategic plan. These priorities also guide the four year delivery program. As both the long term community strategic plan and the four year delivery program require community consultation, a strategy has been implemented to ensure that the priorities align with community requirements.

The integrated planning and reporting framework diagram shows the relationship between the various plans and resourcing strategies.

As part of this planning process, Council has also prepared a resourcing strategy which includes a Long Term Financial Plan, an Asset Management Policy, Asset Management Strategy and the Workforce Management Plan.

Strathfield 2030, the Delivery Program and Operational Plan have informed and been informed by the Resourcing Strategy, which includes Long Term Financial Planning, Workforce Management Planning and Asset Management Planning.

### 2. Policy and Objectives

#### 2.1 Background

The charter of local government established in the Local Government Act 1993 provides a set of principles that guide councils in the carrying out of their functions. In connection with asset management, the Act states that a council must:

- Councils should invest in responsible and sustainable infrastructure for the benefit of the local community.
- Councils should have effective financial and asset management, including sound policies and processes for asset maintenance and enhancement.
- Councils should manage lands and other assets so that current and future local community needs can be met in an affordable way.
- Councils should consider the long term and cumulative effects of actions on future generations.

The purpose of this policy is to guide the strategic management of Council's assets to ensure the sustainability, equity and affordability of Council's service delivery for present and future Strathfield communities.

In 2009, the Local Government Act was amended to establish the integrated planning and reporting framework, which requires that council develops resourcing strategies, including asset management, to support strategies set out in the Community Strategic Plan and Delivery Program. Asset management

strategies must include an asset management policy.

The purpose of this policy is to guide the strategic management of Council's assets to ensure the sustainability, equity and affordability of Council's service delivery for present and future Strathfield communities.

In 2009, the Local Government Act was amended to establish the integrated planning and reporting framework, which requires that council develops resourcing strategies, including asset management, to support strategies set out in the Community Strategic Plan and Delivery Program. Asset management strategies must include an asset management policy.

#### 2.2 Coverage

This policy applies to all infrastructure assets owned or controlled by Council and forms part of the resourcing strategy which supports the Community Strategic Plan whilst meeting the outcomes of the integrated planning and reporting framework in accordance with the Local Government Act and Office of Local Government's Integrated Planning and Reporting Guidelines.

#### 2.3 Objectives

The objective of the policy is to set out a framework for implementing consistent asset management processes and ensure that adequate provision is made for long-term and sustainable asset management, which requires that:

• Assets are managed in accordance with relevant legislation, best practice, appropriate accounting

- standards and reporting requirements
- Asset management reflects the community's vision and priorities and is integrated with Council's Community Strategic Plan and Delivery Program
- A 'whole of life cost' approach is taken to asset management in the development of operational, maintenance, renewal, augmentation and investment
- Asset management is measured against defined levels of service
- "Quadruple bottom line" (QBL) assessment of sustainability for social, economic, environmental and civic leadership outcomes is achieved.

#### 2.4 Policy

Strathfield Council owns and/or operates a significant portfolio of assets. As custodian of the assets, Council is responsible for establishing and implementing optimal asset management strategies and practices that enable the assets to be sustained and related levels of service acceptable to the community to be provided at the lowest possible overall cost whilst controlling exposure to risk and loss.

In order to achieve this, Council is committed and adopts the following principles:

- Integrate asset management strategy and planning with the vision, desired outcome and objectives of the Strathfield Community Strategic Plan 'Strathfield 2030'
- Provide assets that reflect the infrastructure requirements of present and future members of our community
- Council will provide infrastructure that is planned,

- designed, constructed, costed and maintained to ensure that infrastructure is sustainable.
- That a strategic and systematic approach to asset management that meets legislative requirements, embraces industry standards and best practice will be applied throughout Council.
- Councillors are responsible for ensuring that sufficient resources are applied to manage Council's assets and the longer term and cumulative effect of decision making is considered when determining Council policy, plans and strategies.
- The General Manager and/or authorised officers are responsible for the managing the assets in accordance with this Policy, Council's adopted Asset Management Strategy, and related Asset Management Plans.
- Assets will be accounted for in accordance with the requirements of the appropriate accounting standards and reporting requirements
- Council will develop and review its Asset
   Management Plans on a minimum four year cycle.
- Council will maintain and update its asset management system with comprehensive information of all infrastructure assets.
- Asset management capabilities will be regularly reviewed and improved through necessary advances in technology, systems and processes and training

Assets will be accounted for in accordance with the requirements of the appropriate accounting standards and reporting requirements:

- Council will develop and review its asset management plans on a minimum four year cycle
- Council's asset management capabilities will be regularly reviewed and improved through necessary advances in technology, systems and processes and training

#### 2.5 Adoption of policy

Council's Asset Management Policy was adopted by Council at its meeting held on 7 April 2020.





#### 3. Levels of Service

#### 3.1 Context

Asset management planning includes the active engagement of and consultation with the community to explain the impact on all people that use the infrastructure asset network, and to determine the community's service level expectations for infrastructure assets.

Quality information from community members and stakeholders ensures the current and future infrastructure across the Strathfield LGA is managed by Council to achieve the principles of equity, access, participation and right. This information from the community is integrated with data, research and technical and financial information in preparing Asset Management Strategies and Plans and Long Term Financial Plan.

The level of service for each asset category defines what Council intends to deliver to the community with respect to its assets and the level of service the community can afford. The level of service for each

asset category is based on community expectations, legislative requirements and Council policy.

Asset levels of service for each asset category focuses on how the community experiences the asset (relating to factors such as condition, quality, reliability, responsiveness, sustainability, timeliness, accessibility, cost and functionality) and technical characteristics required to deliver the asset.

There is a direct relationship between the level of service provided by an asset and the cost to provide it. As the level of service becomes higher, the cost to provide it also increases. Council considers these factors in relation to each asset category and for the infrastructure network as a whole.

#### 3.2 Strathfield 2030

The Vision for Strathfield Local Government area is detailed in *Strathfield 2030* the Council's Community Strategic Plan and is detailed as:

"Strathfield is a culturally diverse and socially cohesive community with respect for its heritage and environment and proud of its well-connected transport, business and educational institutions".

#### 3.3 Levels of Service Standards

Strathfield Council has adopted asset condition 3 as 'satisfactory' for the purposes of asset management. This service standard was adopted by resolution of Council on 1 September 2015 following community engagement processes described in 3.4.

#### 3.4 Community engagement

Council has consulted with the community on Council has consulted with the community on frequent basis since 2009 to engage the community in determining agreed service levels. The results of successive surveys and engagement have indicated that the assets of highest importance to the community are roads and footpaths, though all assets are considered to be of medium to high importance. Generally, the community is satisfied with the management of Council's assets, with no asset class achieving a less than medium satisfaction rating. On this basis, Council has adopted 'average' (condition 3) as the agreed minimum service level for management of all types of physical infrastructure assets.



In 2014, Council commissioned an independent community survey (IRIS Research) to ascertain views on Council's management of community assets.

The top five assets were in the 'high' importance range with the most important asset to residents was found to be 'local roads' with 92.6% providing a high importance rating. The remaining four infrastructure assets were deemed 'medium' importance.

Infrastructure	Importance rating	Rating score
Local roads	1	High
Footpaths	2	High
Stormwater drainage	3	High
Parks, playgrounds and reserves	4	High
Kerbs and Gutters	5	High
Libraries	6	Medium
Sporting fields	7	Medium
Community buildings and halls	8	Medium
Bike paths	9	Medium

Infrastructure	Satisfaction rating	Rating score
Libraries	1	High
Parks, playgrounds and reserves	2	High
Sporting fields	3	Medium
Stormwater drainage	4	Medium
Kerbs and gutters	5	Medium
Community buildings and halls	6	Medium
Bike paths	7	Medium
Local roads	8	Medium
Footpaths	9	Medium

Libraries and parks, playgrounds and reserves were considered to be in the 'high' satisfaction rating with all other assets in the medium satisfaction rating. No asset was ranked with a low satisfaction rating.

This survey also indicated that the community considers that well maintained community assets were highly important. All the following statements received high agreement ratings:

- The appearance and attractiveness of my area is important to me (90.1% agreement)
- Well maintained and quality local infrastructure and facilities is important to the value of property in my area (86.3% agreement)
- Well maintained and quality local infrastructure provides with me with a better quality of life in my area. (82.5% agreement).

In May and June 2015, Council conducted a community engagement which permitted any member of the public to have their say on Council's asset management. Council's community engagement process utilised number of techniques to enable the community to engage in the way/s that best suit their level of interest, availability and preferences. This included:

- An information flyer was issued to each household
- A community survey was advertised and accessible on Council's website. Print copies of the survey were available from Council's Customer Service and Libraries.
- Information on the review and engagement was published on Council website
- Static information displays with feedback options were featured at Strathfield Library
- Face-to-face engagement opportunities.

The results from the community engagement were consistent with previous engagements. Overall, the community considered Council's current asset management program to be well managed with no asset classes rating in the low category in either importance or satisfaction.

Infrastructure	Importance rating	Rating score
Local roads	1	High
Footpaths	2	High
Community buildings and halls	3	Medium
Stormwater drainage	4	Medium
Kerbs and Gutters	5	Medium
Parks, playgrounds and sporting fields	6	Medium

Infrastructure	Satisfaction rating	Rating score
Community buildings, libraries and halls	1	High
Parks, playgrounds and sporting fields	2	High
Stormwater drainage	3	Medium
Local roads	4	Medium
Kerbs and Gutters	5	Medium
Footpaths	6	Medium

The survey requested that residents compared the standard of asset management to other council areas.

Question	Agreement response
Strathfield Council's assets are better maintained than other councils	72%
Strathfield Council's assets are in similar condition compared to other councils	17%
Strathfield Council's assets are worse than other councils	3%
Can't say	6%



#### 3.5 Integration

Assets play an important part in the delivery of services to our community. As such infrastructure assets play both a direct and an indirect role in the delivery of a number of the key community drivers and Council actions. The table below indicates which assets play a role in the delivery of Councils key strategies linked to *Strathfield 2030*, the community strategic plan themes, goals and strategies.

Table 3.1 – Asset linkages to the Community Strategic Plan

Theme	Goal	Strategy	Roads	Drainage	Buildings	Parks
	1.1 Growth sustained by well-planned and	1.1.1 Plan infrastructure and assets to meet needs of growing population	✓	✓	✓	✓
	accessible infrastructure	1.1.2 Deliver infrastructure and assets to meet community needs	✓	✓	✓	✓
	1.2 Connected and integrated transport	1.2.1 Improve state and regional transport connections to and throughout the Strathfield LGA	✓	✓	✓	✓
CONNECTIVITY	networks servicing all areas of the Strathfield LGA	1.2.2 Connect and provide local transport networks within the Strathfield LGA	✓	✓	✓	✓
	1.3 Transformed and connected information	1.3.1 Improve service delivery and information access utilising technology			✓	✓
	and service delivery	1.3.2 Utilise varied techniques to effectively communicate and inform the community	✓	✓	✓	✓
	2.1 Socially cohesive and connected communities	2.1.1 Build community resilience, capacity and promote connected and social cohesive communities	✓	✓	✓	✓
		2.1.2 Deliver programs to meet identified community needs in partnership with key stakeholders, community and government agencies	✓	✓	✓	✓
COMMUNITY	2.2 Healthy and Active Communities	2.2.1 Provide and manage open space, recreation and community facilities and programs to meet community and recreational needs			✓	✓
WELLBEING		2.2.2 Promote healthy and active living programs	✓		✓	✓
	2.3 Safe and accessible places	2.3.1 Work with key stakeholders to address community safety issues	✓		✓	✓
		2.3.2 Plan and deliver strategies to improve community safety in Strathfield LGA	✓		✓	✓
		2.3.3 Prepare plans and provide resourcing for emergencies and natural disasters	✓	✓	✓	✓
		3.1.1 Revitalise Town and Village centres	✓	✓	✓	✓
	3.1 Engaged and activated public places	3.1.2 Develop and implement place promotion strategies	✓	✓	✓	✓
CIVIC PRIDE AND		3.1.3 Support productive and well managed local businesses	✓	✓	✓	✓
PLACE MANAGEMENT		3.2.1 Facilitate and support cultural and learning programs and activities			✓	✓
	3.2 Creative and cultural community	3.2.2 Promote and deliver events that connect community and build social cohesion			✓	

Theme	Goal	Strategy	Roads	Drainage	Buildings	Parks
	4.1 Quality, liveable and sustainable urban design complementing local character	4.1.1 Plan and deliver urban design and development that balances growth with quality living, sustainable and aesthetic outcomes	✓	✓	<b>✓</b>	✓
	4.2 Clean, attractive and well maintained	4.2.1 Reduce waste and improve reuse and recycling	✓	✓	✓	✓
LIVEABLE	neighbourhoods	4.2.2. Maintain and enforce clean public areas and health standards	✓	✓	✓	✓
NEIGHBOURHOODS		4.3.1 Conserve, restore and enhance Strathfield's biodiversity and ecological health and resiliency	✓	✓	✓	✓
	4.3 Thriving and resilient environment	4.3.2 Develop environmental programs to educate and inform the community			✓	✓
		4.3.3 Encourage sustainability and resource efficiency	✓	✓	✓	✓
	5.1 Trust in Council's leadership and decision	5.1.1 Promote active community engagement and make decisions based on community priorities	✓	✓	✓	✓
	making	5.1.2 Support integrity, transparency and accountability of decision making processes	✓	✓	✓	✓
RESPONSIBLE		5.2.1 Undertake planning, review report and evaluate performance and progress	✓	✓	✓	✓
LEADERSHIP		5.2.2 Employ and maintain a skilled workforce to deliver quality services	✓	✓	✓	✓
	5.2 Accountable Council performance	5.2.3 Promote organisational culture of safety, best practice and continuous quality improvement	✓	✓	<b>✓</b>	✓
		5.2.4 Maintain long-term financial sustainability of Strathfield Council	✓	✓	✓	✓
		5.2.5 Deliver efficient and effective Council services to the community	✓	✓	✓	✓

#### 3.6 Service Level Outcomes

The asset management plans for each asset category specifically defines the community levels of service and the technical levels of service.

Community levels of service are related to the service that the community receives. The community's expectations with regards to levels of service are communicated to Council via consultation. This can be measured in a number of ways, both tangible and intangible, such as appearance of facilities, speed of service and availability of service

These levels of service have been combined to deliver five asset related service level outcomes. The service level outcomes are:

- 1. Accessibility
- 2. Quality
- 3. Responsiveness
- 4. Affordability
- 5. Health and Safety

Each of the service level outcomes is related directly to Council's Community Strategic Plan *Strathfield 2030* by the way each asset class helps deliver the services required by the community. These service level outcomes are essential to ensure the asset portfolio is not only maintained to a satisfactory level but also caters for the future demands of the community whilst balancing the potential risks to the community and the Council. The service level outcomes and how they are related to the assets and Council's strategies are detailed in Table 3. 2 - Service level outcomes.

#### 3.7 Accessibility

To ensure the asset base performs as required it is essential that the asset is generally available to the community as required. As a service outcome the council's customers will require assets that are accessible and can be relied upon to deliver the services that are not only expected, but the services that are required.





Table 3.2 – Service Level Outcomes

Theme	Goal	Strategy	Accessibility	Quality	Affordability	Responsiveness	Health & Safety
	1.1 Growth sustained	1.1.1 Plan infrastructure and assets to meet needs of growing population	✓	✓	✓	✓	✓
CONNECTIVITY	by well-planned and accessible infrastructure	1.1.2 Deliver infrastructure and assets to meet community needs	✓	✓	✓	✓	✓
	1.2 Connected and integrated transport	1.2.1 Improve state and regional transport connections to and throughout the Strathfield LGA	✓	✓	✓	✓	
	networks servicing all areas of the Strathfield LGA	1.2.2 Connect and provide local transport networks within the Strathfield LGA	✓	✓	✓	✓	✓
	1.3 Transformed and connected information and service delivery	1.3.1 Improve service delivery and information access utilising technology	✓	✓	✓	✓	✓
		1.3.2 Utilise varied techniques to effectively communicate and inform the community	✓	✓	✓	✓	✓
	2.1 Socially cohesive and connected communities	2.1.1 Build community resilience, capacity and promote connected and social cohesive communities	✓	✓	✓	✓	✓
	2.2 Healthy and Active Communities	2.2.1 Deliver programs to meet identified community needs in partnership with key stakeholders, community and government agencies	✓	<b>✓</b>	✓	<b>✓</b>	✓
COMMUNITY		2.2.2 Provide and manage open space, recreation and community facilities and programs to meet community and recreational needs	✓	✓	✓	✓	✓
WELLBEING		2.2.3 Promote healthy and active living programs	✓	✓	✓	✓	✓
		2.3.1 Work with key stakeholders to address community safety issues	✓	✓	✓	✓	✓
	2.3 Safe and accessible places	2.3.2 Plan and deliver strategies to improve community safety in Strathfield LGA	✓	✓	✓	✓	✓
	'	2.3.3 Prepare plans and provide resourcing for emergencies and natural disasters	✓	✓	✓	✓	✓

Theme	Goal	Strategy	Accessibility	Quality	Affordability	Responsiveness	Health & Safety
		3.1.1 Revitalise Town and Village centres	✓	✓	✓	✓	✓
	3.1 Engaged and activated public places	3.1.2 Develop and implement place promotion strategies		✓	✓	✓	✓
CIVIC PRIDE AND PLACE	Facus Facus	3.1.3 Support productive and well managed local businesses	✓	✓	✓	✓	✓
MANAGEMENT	3.2 Creative and cultural	3.2.1 Facilitate and support cultural and learning programs and activities	✓	✓	✓	✓	✓
	community	3.2.2 Promote and deliver events that connect community and build social cohesion	✓	✓			✓
	4.1 Quality, liveable and sustainable urban design	4.1.1 Plan and deliver urban design and development that balances growth with quality living, sustainable and aesthetic outcomes	✓	✓	✓	✓	✓
	complementing local	4.1.2 Manage effective development assessment processes	✓	✓	✓	✓	✓
	character	4.1.3 Address housing affordability	✓		✓	✓	✓
	4.2 Clean, attractive and well maintained neighbourhoods	4.2.1 Reduce waste and improve reuse and recycling	✓	✓	✓	✓	✓
LIVEABLE NEIGHBOURHOODS		4.2.2. Maintain and enforce clean public areas and health standards	✓	✓	✓	✓	✓
	4.3 Thriving and resilient environment	4.3.1 Conserve, restore and enhance Strathfield's biodiversity and ecological health and resiliency	✓	✓	✓	✓	✓
		4.3.2 Develop environmental programs to educate and inform the community	✓	✓	✓	✓	✓
		4.3.3 Encourage sustainability and resource efficiency	✓	✓	✓	✓	✓
	5.1 Trust in Council's leadership and decision	5.1.1 Promote active community engagement and make decisions based on community priorities	✓	✓	✓	✓	✓
	making	5.1.2 Support integrity, transparency and accountability of decision making processes	✓	✓	✓	<b>✓</b>	✓
RESPONSIBLE		5.2.1 Undertake planning, review report and evaluate performance and progress	<b>✓</b>	✓	✓	<b>✓</b>	✓
LEADERSHIP		5.2.2: Employ and maintain a skilled workforce to deliver quality services	✓	✓	✓	✓	✓
	5.2 Accountable Council performance	5.2.3 Promote organisational culture of safety, best practice and continuous quality improvement	✓	✓	✓	✓	✓
		5.2.4 Maintain long-term financial sustainability of Strathfield Council	✓	✓	✓	✓	✓
		5.2.5 Deliver efficient and effective Council services to the community	✓	✓	✓	✓	✓

#### 4. Future Demand

#### 4.1 Demand forecast

The future infrastructure demand for community infrastructure and facilities is driven by changes and trends in:

- Population forecasts and density
- Changes in the demography of the community
- Lifestyle changes
- Residential occupancy levels
- Commercial/Industrial demand
- Technological changes which impact the asset
- Economic standing of the state
- Government policy
- Environmental needs, climate change etc.

#### 4.2 Population forecasts

The estimated current and forecast resident population of Strathfield LGA from the New South Wales Local Area Population Projections is shown in the table below using a projected annual growth rate of 2.7%:

The major component of the historic population increase relates to increases in medium to high density unit dwellings in Strathfield. The population trend in Strathfield indicate large numbers of persons aged 15 to 35 years (38% in Census 2016), which is significantly larger than the Greater Sydney average (29.1%). There is generally smaller numbers of persons aged 65 years and over against Greater Sydney averages.

The 'de-aging' of the population is due to a range of factors including increased numbers of medium to high density unit development and attraction of large numbers of students and persons of working age to Strathfield due to its transport and accessible geographical location. New development in Strathfield is characterised by a younger demographic. The majority of population growth is likely to occur within the northern section of Strathfield surrounding the rail stations and in the Parramatta Road corridor.

#### 4.3 Changes in technology

Technology changes may affect the delivery of buildings services as a result of improvements to construction materials and methods and more efficient operational costs. These may potentially increase the life of some assets and reduce susceptibility to damage.

Table 4.1 - Population Projections (2019 NSW Department of Planning and Environment projections)

Year	Total Population	% age population 0-14 years old	% age population 15-39 years old	% age population 40-64 years old	% age population >65 years old
2041	82,500	13,685	31,609	25,373	11,823
2036	80,750	13,664	32,808	23,738	10,521
2031	71,850	12,297	30,629	20,062	8,859
2026	64,100	10,587	29,494	16,711	7,285
2021	54,400	8,404	26,490	13,644	5,877
2016	42,400	6,572	19,719	11,296	4,828

## 4.4 Demand Management Plan

## Table 4.2 - Future Demand Impact on Assets

Demand Factor	Impact on services – Building Assets	Impact on services – Drainage Assets	Impact on services — Roads Assets	Impact on services — Parks Assets
Population	Population growth will place an increased demand on buildings assets, especially libraries and community centres.	Population growth itself will not have a significant impact on drainage services, however the associated increase in buildings and impermeable areas will lead to increased demand on drainage assets.	Population growth will place an increased demand for the provision of roads assets and increased private vehicle and public transport usage.	Population growth will lead to an increased demand for and usage of parks and associated assets.
Demographics	The trend towards an increasing and younger population will place an increased demand on some buildings assets, especially libraries and community centres.		The trend towards an aging population will place a higher demand on public transport.	The trend towards a younger population may lead to an increased demand for certain types of parks assets e.g. sporting and recreational facilities.
Social/Economic			The trend towards increased medium to high density units will place a higher demand on public transport.	The trend towards increased medium to high density units will lead to an increased demand for and usage of parks and associated assets.
Transportation Changes			The design and provision of transport networks will need to address future needs, including the increased demand for public transport, cycle ways and footpaths.	
Increasing costs	Requirement to continue to maximise service delivery within the funding limitations.	Requirement to continue to maximise service delivery within the funding limitations.	Requirement to continue to maximise service delivery within the funding limitations.	Requirement to continue to maximise service delivery within the funding limitations.
Environment and Climate	impacted by change such as more severe weather events.	Drainage assets will be impacted by change such as more severe weather events.	Some infrastructure assets may be impacted by change such as more severe weather events.	Some parks assets may be impacted by change such as more severe weather events.
Lifestyle	Will impact on the type and size of facilities provided into the future.			Will impact on the type and size of sports catered for with recreational assets.
Technology	May require improved environmental management of facilities.		May require improved environmental management of facilities.	

#### 5. Current Situation

## 5.1 Asset management roles and responsibilities

The responsibilities relating to infrastructure assets within Council are as follows:

**Council** – Owns all assets and acts as a steward for the assets. The Council will set the asset management policy and vision, and ensures that resources are available for asset management activities.

**Executive** – Reviews the Strategic Asset Management Plan (including the four-year Asset Delivery Program) and asset business cases in line with the asset management policy, and advises Council on asset matters.

**Executive Manger Urban Services** – Is delegated by Council to act in the capacity of asset owner and make recommendations to Council, and responsible for the development of the Strategic Asset Management Plan, which recommends the most sustainable use of available funds across the asset portfolios.

**Executive Manager Civic Services** – Responsible for the establishment and delivery of operations and maintenance and capital works programs for parks and building assets.

**Manager Civil Design** – With his team, assets engineers etc.

#### 5.2 Asset management Systems

All asset data for depreciation purposes is stored in the corporate financial system. The asset registers for asset management purposes are maintained in a series of standalone spread sheets maintained by the individual asset managers. It is recommended that to improve the asset management improvement program a single corporate asset register is established.

#### 5.3 Data Collection and Validation

In the preparation of this asset management strategy and the development of the asset management plans, Council has used the most current and up to date information that it has available. This information will be required to be updated on a regular basis. Currently there is no fixed regime of data collection and or data validation. Data is collected as and when required.

As part of the asset management improvement plan it is proposed that these matters be addressed on an ongoing basis.





## 6. Life Cycle Management

### 6.1 Life Cycle Management Strategy

Council has collected asset condition data for most of its assets. This data is based on a 1-5 condition assessment as detailed across:

Condition Rating	Condition	Descriptor
1	Excellent	No work required (normal maintenance)
2	Good	Only minor maintenance work required
3	Average	Satisfactory and routine work is required
4	Poor	Renewal required
5	Very poor	Urgent renewal/upgrading required

## 6.2 Asset Category – Roads

<b>Demand Factor</b>	Road Assets									
Holdings	<ul><li>99.1 km of Roads</li><li>187 km Kerb and C</li></ul>	·	-	rathfield Council area comprising:  • 15 Bridges • 5 shared bridges (with Canada (w						
Available Data	A condition assessmeremaining useful life of Roads surface Vioraths Visual Bridges and culverother transport a	of the asset groups was sual inspection	based on the following:		ıl inspection ual inspection	ll footpaths. The current condition	n and estimated			
	Condition Rating	Sealed Roads	Other road assets	Footpaths	Bulk earthworks	Kerb & Gutter	Bridges			
	1	16%	13%	29%	100%	0%	15%			
Condition Data	2	14%	55%	45%	0%	99%	10%			
	3	70%	32%	26%	0%	1.0%	75%			
	4	0%	0%	0%	0%	0%	0%			
	5	0%	0%	0%	0%	0%	0%			
Main Findings	Ongoing restoration of	of the road surface cause	ed by the service utility c	ompanies maintaining their ass	,	eatest impact on Council's over-all	road asset conditions.			
Budget Implications	Overall residents perceive roads as a very important asset and are somewhat satisfied with the performance and delivery of the asset.  Maintenance expenditure levels are considered adequate to meet current community levels of service.  Restoration work is undertaken to restore the assets following work on or under the asset carried out by others e.g. utilities companies. The restoration works are fully funded by the organisation that carried out the work on or under the road.  The estimated expenditure for maintenance and renewals on road assets is to remain at existing levels. All new asset expenditure will effectively be funded from grants and / or developer contributions. Section 7 - Financial Forecasts details the asset expenditure over the life of this strategy.  An ongoing works program will be developed to ensure optimal asset renewal expenditure, to achieve the adopted network service levels. It is anticipated that the financial projections will be reviewed in line with this approach on an annual basis and as required.									

## 6.3 Asset Category – Drainage

<b>Demand Factor</b>		Drainage Assets							
	Council provides a drainage network	throughout the Strathfield Council the area comprising:							
Holdings	<ul><li>65.95 km Stormwater Pipes</li><li>2,447 Stormwater Pits</li><li>3.2 km Box Culverts</li></ul>	<ul><li>2.8 km Open Channels</li><li>Water quality devices</li></ul>							
	Council undertook a valuation of its o	drainage asset in 2015. The valuation included a desk top based reassessment of	of asset condition of the following drainage assets:						
Available Data	<ul><li>Stormwater pipes</li><li>Stormwater pits</li><li>Box culverts</li></ul>		<ul><li>Open channels</li><li>Water quality devices were not included in the valuation</li></ul>						
	Condition is measured using a 1-5 ratio	ng system							
	Condition Rating	Stormwater Conduits	Stormwater Inlet & Junction Pits						
	1	0.58%	0.6%						
Condition Data	2	0.70%	7.8%						
condition but	3	98.72%	98.72%						
	4	0.0%.	0.0%						
	5	0.0%	0.0%						
		sed and are provided in accordance with the current industry design and safe life span when compared with other asset classes.	ty standards where required. Buried concrete reinforced drainage pipes						
	Council has targeted successful clearing of debris from pits in Homebush road and Highgate Street intersection, Homebush Road between Liverpool Road and High Street, and The Crescent between Homebush Road and End.								
Main Findings	Tree roots are generally the main source of obstructions encountered and the roots can be destructive. Council has an effective street sweeping operation in place with reliable contractors that sweep and vacuum away the leaves so that they don't enter the drainage system during storm events.								
	Council successfully upgrade the drain	nage line in Amaroo Street and also is completing an upgrade to drainage pipe	es along a section to The Boulevard and into Albyn Street.						
	land buy delaying the peak flows into engineered structures that manage the	Council also works closely with Property Owners, Developers and Builders to manage their extra storm water run off created by the increase in their impervious areas on their lots of land buy delaying the peak flows into the Council system and this is achieved by the construction of onsite water detention tanks both above ground and below ground. These are engineered structures that manage the slow discharge of water downstream ensuing no effect and or impact on flood zones and regions. These detention systems are formally recorded on the property title and owners are required to maintain them and keep them operational and fit for purpose.							
	Maintenance expenditure levels are c	onsidered adequate to meet current Community Levels of Service.							
Budget Implications		enance and renewals on Drainage assets is to remain at existing levels. All new able future. Section 7, Financial Forecasts details the asset expenditure over t							
impucations	An ongoing works program will be de reviewed in line with this approach or	veloped to ensure optimal asset expenditure, to achieve the adopted networn an annual basis.	rk service levels. It is anticipated that the financial projections will be						

## 6.4 Asset Category – Parks

<b>Demand Factor</b>	Road Assets									
Holdings	4 Multisport Hard Courts & 12 Tennis Courts	a comprising:  17 BBQs  7 Outdoor Gyms  6 Memorials		<ul> <li>13 Cricket Practice Nets and 12 Cricket Pitches</li> <li>234 Benches and Seats</li> <li>4 Synthetic Sports Fields</li> <li>1 Skatepark</li> </ul>						
Available Data	<ul> <li>Basic information regarding Parks assets is available in the following reg</li> <li>Horticulture - Lands register</li> <li>Arboriculture - Map info register</li> <li>Playground equipment - Playfix</li> </ul> The valuation includes a condition assessment. Condition is measured		<ul> <li>Floodlighting - Asset condition register</li> <li>Parks furniture - Asset condition register</li> <li>Sports equipment - Sports equipment lis</li> </ul> n.	it						
Condition Data	Condition Rating  1 2 3 4 5		Open Space/Recreational Assets 69.0% 13.0% 17.0% 0							
Main Findings	Council's Parks assets are fully utilised and provided in accordance with industry design and safety standards where relevant.  Evidence gathered through Council's community consultation suggests that Councils parks assets are generally in good condition and meeting community needs. Sporting oval capacity continues to be a challenge and strategies will need to be developed to ensure ongoing equitable access to playing fields.  Due to the nature of Parks assets, the majority of works being carried out is maintenance work. This is particularly true for sports fields and tree management. Recently, four new all weather synthetic fields were built at Strathfield Park, Cooke Park and Mason Park which can be utilised each at 40-60 hours a week and has increased the number of hours for passive and active play.									
Budget Implications	Maintenance expenditure levels are considered to be adequate to mee productivity and service improvements will offset any increases in mai The estimated expenditure for maintenance and renewals on Park assecontributions. Section 7, Financial Forecasts details the asset expenditual An ongoing works program will be developed to ensure optimal asset be reviewed in line with this approach on an annual basis.	ntenance and operation ets is to remain at existing the over the life of this	nal costs required to maintain the existing levent ng levels. All new asset expenditure will effect strategy.	els of service.  rively be funded from grants and / or developer						

## 6.5 Asset Category – Buildings

<b>Demand Factor</b>		Road Assets										
Holdings	Council provides a range of buildings across the Council area for public and Council use comprising:  • 5 Council Administration Buildings • 1 Residential building owned by Council • 8 Council Depot Buildings • 15 Park Buildings • 15 Park Buildings • 1 Community Centres • 5 Commercial Buildings											
Available Data	Council undertook a Buildings Asset Valuation in 2015. The valuation included a condition assessment of the various Council Buildings.  The valuation includes a condition assessment. Condition is measured using a 1-5 rating system.											
	Condition Rating	Council office/ administrative centres	Council Works Depot	Council Public Halls	Libraries	Cultural facilities (Amenities)	Community Centre	Council House				
	1	51.0%	57.0%	28.0%	78%	48.0%	0.0%	0.0%				
Condition Data	2	46.0%	8.0%	45.0%	22.0%	17.0%	39.0%	0.0%				
	3	3.0%	11.0%	27.0%	0.0%	23.0%	59.0%	72.0%				
	4	0.0%	24.0%	0.0%	0.0%	3.0%	2.0%	28.0%				
	5	0.0%	0.0%	0.0%	0.0%	9.0%	0.0%	0.0%				
Main Findings	Generally, Council's building assets are fully utilised and provided in accordance with industry design and safety standards where relevant.  Councils building portfolio is generally in good condition, however as a result of a recent condition audit of the building assets existing funding will be reallocated internally to priority areas and to ensure that the building assets are maintained in accordance with the adopted community levels of service.											
Budget Implications	The estimated experience funded from grants of An ongoing works pro-	diture levels are considered to a maintenance and and / or developer contribute rogram will be developed to ne with this approach on an	renewals on building asset tions. Section 7, Financial Fo ensure optimal asset renev	s may increase as a result precasts details the asset	t of the internal real expenditure over t	he life of this strategy.	·	ŕ				

#### 7. Financial Forecasts

The following general assumptions have been made in preparing the expenditure forecasts:

- Depreciation values are at 30 June 2019 as shown in the annual financial statement. No allowance has been made for inflation. Note that for buildings assets, information is included as at June 2018 fair value assessment.
- The renewals program and forecasts have been established on the basis of the most recent condition assessment and currently assessed replacement values and limited historical cost data
- Maintenance costs allow for the forecast increase in assets due to development and increase demand on assets due to demand changes
- The rate and pattern of development are as detailed in Section 4 Future Demand
- The average useful life and average remaining life of assets are based on current local knowledge, industry standards, historical trends and condition assessment.
- The expenditure data is reflected in the base case funding scenario in then Councils current Long Term Financial Plan. .

The method of valuation of Council's assets is by 'fair value' in accordance with the Local Government Code of Accounting Practice and Financial Reporting, International Accounting Standard AASB116 and the DLG Circulars No. 06-43 & 06-75. Data sourced from Note B 9 ended 30 June 2020.

Asset Class	Replacement Value ('000's)	Accumulated Depreciation ('000's)	Depreciated Replacement Cost ('000's)
Roads/Bridges/Footpaths	\$241,003	\$53,667	\$187,336
Drainage	\$77,856	\$35,091	\$42,765
Parks/Open Space	\$54,222	\$11,162	\$43,060
Buildings	\$59,308	\$18,824	\$40,484
Total	\$432,389	\$118,744	\$313,645

The Asset Consumption Ratio measures the average proportion of "as new" value remaining in the assets. This ratio shows the written down current value of a local government's depreciable assets relative to their "as new" value in up to date prices. The ratio highlights the aged condition of the Councils stock of physical assets.

A ratio less that 50% indicates a rapid deterioration of the local government's asset base. Urgent investment may be required to ensure service levels are maintained. A ratio of 60% indicates an adequate usable level of service across individual asset categories.

The asset valuation data suggests that Council's assets have been depreciated by approximately 30% on average which would indicate that the assets have sufficient residual life to effectively manage the existing services of the Council.

## Table 7.2 Asset operational and maintenance expenditure - highlights the expected asset expenditure projections for the period 2015-16 to 2028/29

The expenditure projection is based on maintaining the asset base. Operational activities are those carried out to keep the asset usable but have no impact on the condition of the asset such as cleaning, utilities and data collection. Maintenance activities are those required to maintain the ability of the asset to provide the required service levels. The expenditure projection also takes account of assets required to deliver the community strategic plan objectives.

**Table 7.2 - Asset Operational and Maintenance Expenditure** 

#### **OPERATIONS AND MAINTENANCE EXPENDITURE**

				Actuals	Current Year	Projected Years								
	2015/16	2016/17	2017/18	2018/19	2019/20	2020/21	2021/22	2022/23	2023/24	2024/25	2025/26	2026/27	2027/28	2028/29
	\$000	\$000	\$000	\$000	\$000	\$000	\$000	\$000	\$000	\$000	\$000	\$000	\$000	\$000
Roads, Bridges, Footpaths Other	3,245	2,009	4,552	3,270	330	3,157	3,196	3,236	3,276	3,317	3,359	3,401	3,486	3,573
Drainage	93	397	72	185	180	226	244	241	249	257	266	274	280	287
Open Space\ Recreation Assets	2,019	895	3,427	2,523	2,600	2,961	2,978	2,996	3,014	3,032	3,051	3,069	3,127	3,205
Buildings	2,108	712	2,508	1,543	1,750	1,764	1,778	1,792	1,806	1,821	1,836	1,851	1,882	1,929
TOTAL	7,465	4,012	10,559	7,521	7,830	8,108	8,196	8,265	8,345	8,427	8,512	8,596	8,775	8,994

Table 7.3 - Asset renewal expenditure

#### **ASSET RENEWAL EXPENDITURE**

					Actuals	Current Year	Projected Years							
	2015/16	2016/17	2017/18	2018/19	2019/20	2020/21	2021/22	2022/23	2023/24	2024/25	2025/26	2026/27	2027/28	2028/29
	\$000	\$000	\$000	\$000	\$000	\$000	\$000	\$000	\$000	\$000	\$000	\$000	\$000	\$000
Roads	1,278	7,343	5,735	7,419	2,660	5,887	3,377	3588	3599	6,402	8,402	9,084	9,300	9,540
Drainage	-	200	86	357	19	161	400	300	300	550	205	805	820	850
Open Space\ Recreation Assets	3,323	5,096	9,131	6,575	6,003	3,525	500	500	500	700	1,200	1,200	1,000	1,000
Buildings	660	1,534	1268	720	3,030	566	903	805	808	1,878	1,278	1,572	1,500	1,500
TOTAL	1,278	7,343	16,220	15,071	11,742	10,139	5,180	5,193	5,207	9,530	11,085	12,661	12,620	12,890

# Table 7.4 New Asset Expenditure Prediction - highlights the expected new asset expenditure projections for the period 2015/16 to 2028/29

The New Asset Expenditure Prediction is based on works that create a new asset that did not previously exist or increase the capacity of or an existing asset. New works detailed in the Developer Contribution Plan are included in the expenditure prediction. The expenditure prediction also takes account of assets required to deliver the Community Strategic Plan objectives and are consistent with the current Long Term Financial Plan for the Organisation.

**Table 7.4 - New Asset Expenditure Prediction** 

#### **NEW ASSET EXPENDITURE**

					Actuals	Current Year	Projected Years							
	2015/16	2016/17	2017/18	2018/19	2019/20	2020/21	2021/22	2022/23	2023/24	2024/25	2025/26	2026/27	2027/28	2028/29
	\$000	\$000	\$000	\$000	\$000	\$000	\$000	\$000	\$000	\$000	\$000	\$000	\$000	\$000
Road	-	-	413	500	-	-	-	-	-	-	-	-	,	
Drainage	-	-	-	312	-	-	-	-	-	-	-	-		
Parks	1,015	11,132	4,329	419	-	-	200	143	-	-	-	559		
Building	180	-	776	4,999	500	-	-	-	-	-	-	-		
TOTAL	1,195	11,132	5,518	6,230	500	-	200	143	-	-	-	559	0	0

Expenditure on new assets will in general terms be determined on development growth within the area and the rate of collection of contributions. Developer contributions will drive new asset expenditure.

<sup>\*</sup> It should be noted that there is no renewal expenditure for Council's Park assets. Currently Park asset renewal expenditure is included as part of the operation and maintenance expenditure. Part of Councils strategy for maintaining its assets, is to better determine the split between maintenance and renewal expenditure.

# Table 7.5 - Total asset expenditure prediction

Table 7.5 - Total asset expenditure prediction - highlights the total asset expenditure for the period 2015/16 to 2028/29

#### **TOTAL ASSET EXPENDITURE**

					Actuals	Current Year	Projected Years							
	2015/16	2016/17	2017/18	2018/19	2019/20	2020/21	2021/22	2022/23	2023/24	2024/25	2025/26	2026/27	2027/28	2028/29
	\$000	\$000	\$000	\$000	\$000	\$000	\$000	\$000	\$000	\$000	\$000	\$000	\$000	\$000
Road	1,278	7,343	6,148	7,919	6,609	5,887	3,377	3,588	3,599	6,402	8,402	9,084	9,300	9,540
Drainage	-	200	86	669	700	161	400	300	300	550	205	805	820	850
Parks	4,338	16,228	13,460	6,994	2,000	3,525	700	643	500	700	1,200	1,759	1,000	1,000
Building	840	1,535	2,044	5,719	3,072	566	903	805	808	1,878	1,278	1,572	1,500	1,500
TOTAL	6,456	25,306	21,738	21,301	12,376	10,139	5,380	5,336	5,207	9,530	11,085	13,220	12,620	12,890


#### 8. Critical Assets

Council has access to a team of professional who condition rate the roads assets which includes roads asphalt and concrete pavements, kerb and gutters, footpaths and drainage system. These assets are condition rates and all condition rated 4 or 5 assets are repaired as a priority.

Council works closely with TfNSW in maintaining the Regional Roads that include sections of Albert Road, Arthur Street, Beresford Road, Broughton Street, Elva Street, Homebush Road, Water Street, Cosgrove Road, Redmyre Rd, Underwood Road and Pomeroy Street.

Wentworth Street from Norfolk Road leading to the Enfield Logistics centre is a road that needs extra attention and submissions to TfNSW to reclassify it to a Regional Roads has been made to assist with the ongoing maintenance and repairs that are needed to be carried out at a more frequent nature due to the constant 24 hours per day heavy truck loads that use this road to feed the Enfield Logistics Businesses that have recently established themselves.

Similarly Bellfrog Road is a road that Council is required to attend to more often due to the heavy businesses that have established themselves and they all require heavy trucks to bring in and or distribute their products.



# 9. Asset Management Strategy 9.1

An asset management strategy focuses development and implementation of plans and programmes for asset creation, operation, maintenance, rehabilitation/ replacement, disposal and performance monitoring to ensure that the desired levels of service and other operational objectives are achieved to optimum cost for the lifecycle of the asset.

Lifecycle Management aims to develop decision support information, to model future asset maintenance and rehabilitation requirements and compare these predictions with historical expenditure trends.

The lifecycle management strategies for each asset category will outline:

- Supporting data for each asset category
  - Holdings
  - Available data
  - Condition data
- Main findings
- **Budget** implications

If the cost of all the asset strategies exceeds the available budget Council will need to allocate funds to those assets that are of the highest priority.

#### Asset strategy

Councils overall strategy is to maintain and improve current asset condition by improved work processes and productivity improvements without any significant increasing of budget allocations. We aim to achieve this by adopting the following strategies:

- Ongoing service reviews and the adoption of improved management and work practices.
- Continue to investigate asset rationalisation to ensure that Council has the right quantity and mix of assets.
- Continue to review the break-up of asset expenditure to ensure that maintenance and renewal expenditure is appropriately captured.
- Improve reporting on assets so that Council fully understand the long term implications of asset ownership.

Council recognises that it manages an extensive and complex range of assets and that the management of these assets must be undertaken in a responsible manner taking into account service delivery and Council's ability to manage the assets in a long term financially sustainable manner. Council will ensure that all assets are managed in long term sustainable manner which maximises productivity and utilisation of assets to meet the community and Council's objectives.

In order for Council's overall strategy to be achieved, it will be necessary to use at least core level asset management skills and practices across all asset classes. Council's strategy to achieve that is based on a gap analysis which has identified the gap between the current and desired practices and has a number of improvement actions to close the gap.

#### Gap analysis

An asset management gap analysis process has been undertaken for the overall Asset Management function.

The gap analysis process has included an:

- Assessment of current asset management practice against various desired asset management criteria and elements
- Assessment of desired/target asset management practice to be achieved within the target timeframe against various best practice asset management criteria and elements
- Identification of the gap between current asset management practice and desired/target asset management practice.

The results of the gap analysis are shown on the following page.

The results indicate that there are clear roles and responsibilities defined for the assets classes, however the areas showing the biggest gap include data processes and techniques and the strategic asset planning processes.

112

#### 9.3 Improving Asset Management Capability

As part of our ongoing commitment to asset management within the organisation each asset class has a number of improvement tasks which have been prioritised and as each task is actioned Council's capability and capacity for improved management of assets will be enhanced. Below are the actions which will lead to improved management of Council's assets as a whole. Specific actions related to individual asset categories are included in the individual asset management plans.

Table 9.1 - Asset management Improvement Plan

Task	Priority
Review, develop and implement data collection processes	On going
Undertake further asset data collection and condition assessment	On going
Develop and implement a management and maintenance system including works orders and costing	On going
Implement capitalisation policy	On going
Collect and record lifecycle cost and expenditure data	On going
Review and develop long term capital work programs and financial forecasts, including separate identification of renewals and new forecasts	1
Review and develop asset inspection processes	1
Review and determine data management responsibilities	1
Review organisation structure and resourcing for asset management focus including clear definition of roles and responsibilities	1
Establish a procedure for long term forecasts for new works expenditure	1
Revise and develop risk management plan for the management of assets	1
Prepare management plans to identify how technical levels of service performance targets will be achieved	1
Development of levels of service	1
Develop customer request classification and reporting system	1
Develop and implement strategies for managing planned and unplanned maintenance	2

Task	Priority
Develop a consolidated asset register	2
Develop asset disposal policy and procedure	2
Develop new asset take over procedure and process, including responsibility for operation and maintenance of new assets	2
Develop capital project approval process including life cycle cost forecasts	2
Develop spatial systems for asset management representation and strategic use	2
Develop and implement asset management training and awareness program	2
Develop and implement asset rationalisation strategy	2
Review and further develop the asset management plan	3
Develop and implement service specifications and service level agreements	3
Integrate and interface asset systems, spatial systems and corporate/finance system	3
Undertake life cycle costing/planning	3
Review asset management policy	3





# Appendix A – Self Assessment Checklist

Requirement	Reference	Yes	Partial	No	N/A	Link to evidence/examples
			Asset Ma	anagemen	t Plannin	g (AM)
Council has accounted for and planned for all existing assets and any new asset solutions proposed in CSP and Delivery Program	EE - 2.9	✓				All assets are accounted for in Schedule 7 of Council's Annual Statements of Accounts.
AM plan/s exist to support the CSP and Delivery Program	EE - 2.10	✓				Asset management plans have been developed for all major infrastructure assets and take into account the objectives and strategies defined in the Community Strategic plan and Council's Delivery Plan.
Asset management strategy and plan/s have a minimum 10 year timeframe	EE - 2.11	✓				The AM strategy AMPs and LTFP cover a period of 10 years.
AM strategy includes a council endorsed AM policy	EE - 2.12	✓				The AM strategy includes an adopted AM Policy.
AM strategy identifies assets critical to	EE - 2.13	✓				Critical assets have been identified in the asset management strategy.
Council's operations and outlines risk	EE – 2.14	✓				Asset management improvement plan is included as part of this strategy.
management strategies for these assets	EE — 2.15	✓				Asset management plans have been completed for all infrastructure assets. Asset management plans for minor assets will be completed as required.
AM plan/s identify asset service standards	EE – 2.16	✓				Levels of service for all assets have been included in the asset management plans and the asset management strategy also includes the service level outcomes for all infrastructure assets.
AM plan/s contain long-term projections of asset maintenance, rehabilitation and replacement costs.	EE – 2.17	✓				Long term asset expenditure requirements are included as part of the asset management strategy and outstanding maintenance requirements included as part of Schedule 7 of the Statements of Accounts.
Condition of assets is reported in annual financial statements in line with the Local Government Code of Accounting Practice and Financial Reporting.	EE – 2.18	<b>√</b>				Long term asset expenditure requirements are included as part of the asset management strategy and outstanding maintenance requirements included as part of Schedule 7 of the Statements of Accounts.



# Part 2C - Communities Asset Management Plan

#### 1. Introduction

This plan has been revised and developed to set out the plans on how Council assets are managed and maintained. The assets categorised include Facilities/Buildings, Roads, Drainage and Parks.

The primary role of asset management is to support the services that deliver Strathfield Council's long term objectives. As Council's assets age there are increased maintenance, refurbishment and disposal costs which increase the cost of the services that they support.

The current council planning framework has been revised to align with the legislated planning framework in the Local Government Act 1993 and the Integrated Planning and Reporting Guidelines for Local Government in NSW. This plan has been developed in line with the legislated framework and guidelines.

The legislated framework addresses the balance between the resources available against the long term aspiration objectives of Council. The long term community strategic plan for Strathfield Council is outlined in *Strathfield 2030*. This document provides a series of strategic drivers for the community with each driver having a number of goals and strategic actions to achieve the desired goals.

The key strategic priorities have been developed and linked to a strategy in the long term community strategic plan. These priorities also guide the four year delivery program. As both the long term community strategic plan and the four year delivery program require community consultation, a strategy has been implemented to ensure that the priorities align with community requirements.

#### **Current status of Council assets**

This Communities Assets Management Plan contributes to achieving the appropriate balance of social, cultural, environmental and economic services; the key to sustainability. Whilst asset planning is about the condition of existing assets, at the forefront to this planning is current and future community expectation for how they use the assets.

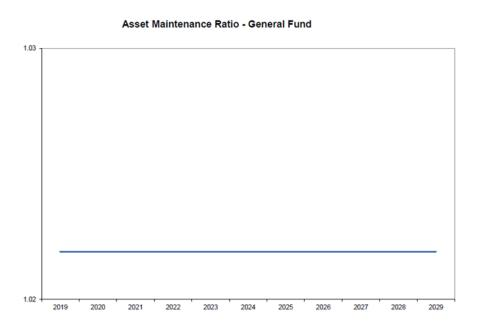
The current overarching report on infrastructure assets is best described by the indicators that present themselves form the actions that Council is taking.

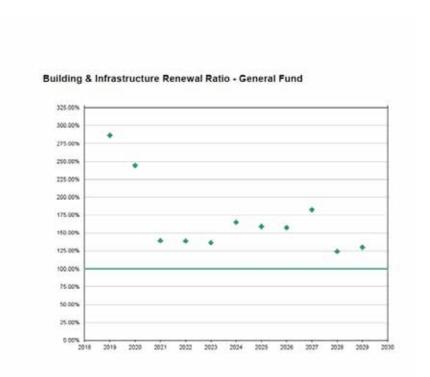
- **a. Infrastructure renewals ratio** is the assets renewals divided by depreciation, amortisation and impairment. The ratio is within TCorp benchmarks, which indicates that the management of assets is met by the allocation of appropriate resources to their maintenance. Council's renewals have improved in comparision to previous years. Council will continue to commit to addressing building and infrastructure renewals and maintain financial sustainability.
- **b. Infrastructure backlog ratio** are the estimated cost to bring assets to a satisfactory standard divided by the carrying value of the infrastructure assets. Currently, there is no infrastructure backlogs. The infrastructure backlog ratio indicates the proportion of backlog against the total value of the Council's Infrastructure Assets. It is a measure of the extent to which asset renewal is required to maintain or improve the delivery of services in a sustainable way. This measures how Council manages its infrastructure which is critical to effective sustainability.
- **c. Assets maintenance ratio** are the actual assets maintenance divided by the required assets maintenance expenditure. The ratio is currently 1.15% and within TCorp benchmarks. This indicates that Council is budgeting and spending appropriate funds to maintain its assets. Council's assets maintenance ratios have improved on prior years. Council will continue to focus on assets expenditure.
- **d.** Cost to bring assets to agreed service level is the estimated cost to bring assets to an agreed service level set by Council divided by the gross replacement cost. The ratio is approximately 1% and is currently 1.01%. This is a good result as costs have remained relatively stable over the period.

Overall Council is delivering on its responsibility of managing the communities' assets and delivering them at a condition 3 or better rating.

#### 1.1 Estimated Future Asset Maintenance and Renewal

Based on Council's long term financial plans, Council is forecast to meet and exceed financial benchmarks for asset maintenance and renewal from 2017-2028.





#### 1.2 Management Approach to Assets

It is the Council's intention to operate, have available and provide in a fit for purpose manner all the community's assets under management.

To do this, Council has hired suitably qualified persons to fill roles in Council administration that provide the experience and skills to assess assets and provide the technical skills to determine the maintenance regime and the scope of the repairs and reconstruction works required.

Specialist skills, where required to assist the investigation process and to meet the statutory regulations like fire suppression systems are outsourced and the services are provided through the procurement and purchasing system to ensure value for money and transparency.

Assets such as roads are inspected every five (5) years to enable the wear and deterioration to be categorised and in doing so financial forward planning is enabled to ensure Councils resources are allocated where required. The mitigation of trips and falls on footpaths is a high priority of Council and the condition assessment of footpath is a process that is ongoing to ensure Council is not exposed to any risk of injury. All roads were assessed in 2017. All footpaths have been checked in 2017 and reports and forward plans prepared.

Council management are conscious and intend to carry out all assets maintenance works in accordance with the current legislation, such as and not limited to:

- Local Government Act 1993
- Local Government (General ) Regulation 2005
- Roads Act 1993
- Environmental Planning and Assessment Act 1979
- Environmental Planning Legislation Amendment Act 2006
- Protection of the Environment Administration Act and Operation Act 2007
- Civil Liability Act 2002
- Work Health and Safety Act 2011
- Commonwealth Disability Discrimination Act 1992 (DDA)
- Building Code of Australia
- The suite of Australian Standards

#### 1.3 Development Population Forecasts

There is a recorded average growth of population numbers of approx. 1.32-3% and it is envisaged that population numbers will be approximately 64,10044,200 by the year 2026 with most increased to be clustered around transport nodes such as rail and main roads. The increased population will expose the community's assets to more use which is deemed manageable as the materials used to maintain our assets are of the best quality and the workmanship and quality is all carried out to the presiding standards hence it is forecast that the assets are durable and sufficient to welcome the increased population.



# 2. Community Assets Under Management

## 2.1 Roads Assets

Assets held	<ul> <li>99.1 km of Roads including both asphalt and concrete</li> <li>2 Pedestrian Bridges</li> <li>5 shared bridges (with Canada Bay Council)</li> <li>12 Community Car parks</li> <li>179 km Footpaths</li> <li>15 Road Bridges</li> </ul>
Available Data	The current condition and estimated remaining useful life of the asset groups is based on the engineering team inspecting the roads network every five (5) years as per the required reporting:  Roads surface - visual inspection assessing wearing, cracking & defection Footpaths - visual inspection Bridges and culverts - visual inspection and detailed engineering assessment where required Traffic facilities - visual inspection Roads pavement - the road formation base material is not depreciable Signs and Lines - visual assessment Condition ratings are from 1-5 rating system. Condition 1 is a brand new asset that has been commissioned. Commission 5 rating is where the asset has failed and requires immediate assessment as to its replacement, removal and or decommissioning.
Main Findings	The roads network presented to the community is in a Condition 3 rating and or better. There are no sections that are failed and/or unusable at the current point in time. Condition 3 is defined as satisfactory and does require maintenance. The roads are designed and maintained to the current best practice standards of workmanship and materials.  Council engages suitably qualified contractors to mill the surface of asphalt and replace with new quality controlled asphalt which lasts approximately 30 years in service.  Bridges located at Telopea Avenue, Fraser Street pedestrian bridge, Fraser Street culvert, Water Street bridge and Melville Reserve bridge have all been assessed and deemed satisfactory except Telopea Avenue, which needs some maintenance repairs to be carried out to the underside section. The shared ownership between Canada Bay and Strathfield Council's Pomeroy Bridge was assessed and certification was forthcoming on 3 July 2018 when a structural assessment was carried out. The structure was found to have full capacity for General Mass Limit loads and therefore the existing load limits were removed.  The impact of the Westconnex, NBN and general building development activity type works upon the roads network is being managed. Restorations are being carried out to minimise the impact and not affect the durability of the road surface.

# 2.2 Drainage Assets

Assets held	<ul><li>65.8 km Stormwater Pipes</li><li>2,447 Stormwater Pits</li></ul>	<ul><li>3.2 km Box Culverts</li><li>2.8 km Open Channels</li></ul>	<ul><li>3.2 km Box Culverts</li><li>187 km Kerb and Guttering</li></ul>
Available Data	reporting of kerb and guttering - visual inspect	tion and drainage pipes - visual and CCTV inspections ondition 1 is a brand new asset that has been commis	neering Team inspecting the drainage network every five (5) years as per the required is (as required).  Sioned. Condition 5 rating is where the asset has failed and requires immediate
Main Findings	pipes and pits have generally a much longer life.  Council has targeted successful clearing of det.  Crescent between Homebush Road and End.  Tree roots are generally the main source of obcontractors that sweep and vacuum away the.  Council successfully upgrade the drainage line.  Council also works closely with Property Own of land buy delaying the peak flows into the Care engineered structures that manage the slow	e span when compared with other asset classes.  pris from pits in Homebush road and Highgate Street structions encountered and the roots can be destructle leaves so that they don't enter the drainage system of the in Amaroo Street and also is completing an upgrade ters, Developers and Builders to manage their extra strouncil system and this is achieved by the construction	to drainage pipes along a section to The Boulevard and into Albyn Street.  orm water run off created by the increase in their impervious areas on their lots on of onsite water detention tanks both above ground and below ground. These and or impact on flood zones and regions. These detention systems are formally

## 2.3 Parks Assets

	Council provides parks services throughout the Strathfield Council area comprising:					
Assets held	<ul> <li>28 Playgrounds</li> <li>17 BBQs</li> <li>13 Cricket Practice Nets and 12 Cricket Pitches</li> <li>4 Multicourt Hard Court</li> <li>6 Outdoor Gyms</li> <li>234 Benches and Seats</li> <li>12 Tennis Courts at the Southend Tennis Complex</li> <li>6 Memorials</li> <li>4 Synthetic Sports Fields</li> <li>Others</li> </ul>					
Available Data	Basic information regarding Parks assets is available in the following registers  Horticulture Arboriculture Map info register  Playground equipment Playfix  Floodlighting Asset condition register  Parks furniture Asset condition register  Sports equipment Sports equipment list					
Condition Data	Council has number of asset registers covering the majority of the Council's parks assets. Importantly, high risk assets such as playground equipment are inspected quarterly in accordance with Australian Standards. Updating of all registers and management of condition data will be an ongoing challenge for the organisation. Condition should be measured using a 1-5 rating system.					
Main Findings	Council's Parks assets are fully utilised and provided in accordance with industry design and safety standards where relevant.  Evidence gathered through Council's community consultation suggests that Councils parks assets are generally in good condition and meeting community needs. Sporting oval capacity continues to be a challenge and strategies are being developed to ensure ongoing equitable access to playing fields. Recently, works were completed to establish all-weather surfacing in Strathfield, Cooke and Mason Parks. Due to the nature of Parks assets, the majority of works being carried out is maintenance work. This is particularly true for sportsfields and tree management.					
Budget Implications	Maintenance expenditure levels are considered to be adequate to meet current community levels of service. This is in accordance with Council's overall asset strategy where ongoing productivity and service improvements will offset any increases in maintenance and operational costs required to maintain the existing levels of service. An ongoing works program will be developed to ensure optimal asset renewal expenditure, to achieve the adopted network service levels.					

## 2.4 Facilities Assets

Assets held	<ul> <li>5 Council Administration buildings</li> <li>1 Hall</li> <li>4 Community Centres</li> <li>15 Park Buildings</li> <li>15 Park Buildings</li> <li>16 Park Buildings</li> </ul>
Available Data	Council undertook a Buildings Asset Valuation in 2015. The valuation included a condition assessment of all Council buildings which include:  Council Offices/Administration Centres Council Works Depot Council Public Halls Libraries Libraries Cultural Facilities (Amenities) Community Centre Council House  The valuation includes a condition assessment and condition is measured using a 1-5 rating system
Main Findings	Council's building assets are fully utilised and provided in accordance with industry design and safety standards where relevant.  Councils building portfolio is generally in good condition, however as a result of a recent condition audit of the building assets existing funding will be reallocated internally to priority areas and to ensure that the building assets are maintained in accordance with the adopted community levels of service.
Budget Implications	Maintenance expenditure levels are considered to be adequate to meet current required community levels of service.  The estimated expenditure for maintenance and renewals on building assets may increase as a result of the internal reallocation of funding. All new asset expenditure will effectively be funded from grants and/or developer contributions.  An ongoing works program will be developed to ensure optimal asset renewal expenditure, to achieve the adopted network service levels. It is anticipated that the financial projections will be reviewed in line with this approach on an annual basis.

# 3. Asset Condition and Estimated Replacement Value

# 3.1 Assets under management and their useful economic life before maintenance is required

Asset Category	Planned asset life (years)		
Road base formation material	100		
Road wearing top surface	35		
Kerb and gutter	100		
Bridges and culverts	100-120		
Footpaths	80		

# 3.2 Condition rating methodology

Condition Rating	Condition	Descriptor	Guide	Residual Life as a % of Total Life	Mean % Age Residual Life
1	Excellent	Sound physical condition. Asset likely to perform adequately without major work.	Normal maintenance required	>86	95
2	Good	Acceptable physical condition, minimal short term risk of failure.	Normal maintenance plus minor repairs required (to 5% or less of the asset)	65 to 85	80
3	Satisfactory	Deterioration evident, failure in the short term unlikely. Minor components need replacement or repair now but asset still functions safely.	Significant maintenance and/or repairs required (to 10 - 20% of the asset)	41 to 64	55
4	Worn	Deterioration of the asset is evident and failure is possible in the short term. No immediate risk to health and safety.	Significant renewal required (to 20 - 40% of the asset)	10 to 40	35
5	Poor	Failed or failure is imminent or there is significant deterioration of the asset. Health and safety hazards exist which present a possible risk to public safety.	Over 50% of the asset requires renewal	<10	5

# 3.3 Assets under management and their estimated replacement value as at 30 June 2020

#### **REPORT ON INFRASTRUCTURE ASSETS AS AT 30 JUNE 2020**

Asset Class	Asset category	Gross replacement value
Buildings	Council offices, administration centre	\$11,214,000
	Council works depot	\$3,287,000
	Council Public Halls	\$9,482,000
	Libraries	\$9,116,000
	Cultural Facilities ( amenities)	\$10,493,000
	Community centre	\$6,729,000
	Council House	\$ 1,807,000
	Other	-
	Sub total	\$52,128,000
Roads	Sealed roads	\$79,884,000
	Bridges	\$14,227,000
	Footpaths	\$36,586,000
	Other roads assets	\$12,409,000
	Bulk earthworks	\$ 31,065,000
	Kerb and gutter	(\$32,865,000
	Sub total	\$207,036,000
Stormwater drainage	Stormwater conduits	\$51,530,000
	Stormwater inlets and junction pits	\$5,535,000
	Sub total	\$57,065,000
Open space / recreational assets	Open space / recreational assets	\$39,536,000
	Sub total	\$39,536,000
	Total	\$355,765,000

# 3.4 Alignment of asset management with the Community Strategic Plan

Theme	Goal	Strategy	Roads	Drainage	Parks	Building
	1.1 Growth sustained by well-planned	1.1.1 Plan infrastructure and assets to meet needs of growing population	✓	✓	✓	✓
	and accessible infrastructure	1.1.2 Deliver infrastructure and assets to meet community needs	✓	✓	✓	✓
	1.2 Connected and integrated	1.2.1 Improve state and regional transport connections to and throughout the Strathfield LGA	✓	✓	✓	✓
CONNECTIVITY	transport networks servicing all areas of the Strathfield LGA	1.2.2 Connect and provide local transport networks within the Strathfield LGA	✓	✓	✓	✓
CONNECTIVITY  COMMUNITY WELLBEING  CIVIC PRIDE AND PLACE MANAGEMENT	1.3 Transformed and connected	1.3.1 Improve service delivery and information access utilising technology	✓	✓	✓	✓
	information and service delivery 1.3.2 Utilise varied techniques to effectively communicate and inform the community		✓	✓	✓	✓
	2.1 Socially cohesive and connected communities	2.1.1 Build community resilience, capacity and promote connected and social cohesive communities	✓	✓	✓	✓
	2.2 Healthy and Active Communities	2.1.2 Deliver programs to meet identified community needs in partnership with key stakeholders, community and government agencies	✓	✓	✓	<b>✓</b>
		2.2.1 Provide and manage open space, recreation and community facilities and programs to meet community and recreational needs	✓	✓	✓	✓
		2.2.2 Promote healthy and active living programs	✓	✓	✓	✓
		2.3.1 Work with key stakeholders to address community safety issues	✓	✓	✓	✓
	2.3 Safe and accessible places	2.3.2 Plan and deliver strategies to improve community safety in Strathfield LGA	✓	✓	✓	✓
		2.3.3 Prepare plans and provide resourcing for emergencies and natural disasters	✓	✓	✓	✓
		3.1.1 Revitalise Town and Village centres	✓	✓	✓	✓
	3.1 Engaged and activated public places	3.1.2 Develop and implement place promotion strategies	✓	✓	✓	✓
		3.1.3 Support productive and well managed local businesses	✓	✓	✓	✓
	3.2 Creative and cultural community	3.2.1 Facilitate and support cultural and learning programs and activities	✓	✓	✓	✓
	3.2 Creative and cultural community	3.2.2 Promote and deliver events that connect community and build social cohesion	✓		✓	✓

Theme	Goal	Strategy	Roads	Drainage	Parks	Building
	4.1 Quality, liveable and sustainable urban design complementing local character	4.1.1 Plan and deliver urban design and development that balances growth with quality living, sustainable and aesthetic outcomes	✓	<b>✓</b>	✓	<b>√</b>
	4.2 Clean, attractive and well	4.2.1 Reduce waste and improve reuse and recycling	✓	✓	✓	✓
LIVEABLE NEIGHBOURHOODS	maintained neighbourhoods	4.2.2. Maintain and enforce clean public areas and health standards	✓	✓	✓	✓
		4.3.1 Conserve, restore and enhance Strathfield's biodiversity and ecological health and resiliency	✓	✓	✓	✓
	4.3 Thriving and resilient environment	4.3.2 Develop environmental programs to educate and inform the community	✓	✓	✓	✓
		4.3.3 Encourage sustainability and resource efficiency	✓	✓	✓	✓
	5.1 Trust in Council's leadership and	5.1.1 Promote active community engagement and make decisions based on community priorities	✓	✓	✓	✓
LIVEABLE	decision making	5.1.2 Support integrity, transparency and accountability of decision making processes	<b>✓</b>	✓	✓	✓
		5.2.1 Undertake planning, review report and evaluate performance and progress	✓	✓	✓	✓
		5.2.2 Employ and maintain a skilled workforce to deliver quality services	✓	✓	✓	✓
	5.2 Accountable Council performance	5.2.3 Promote organisational culture of safety, best practice and continuous quality improvement	✓	✓	✓	✓
		5.2.4 Maintain long-term financial sustainability of Strathfield Council	✓	✓	✓	✓
		5.2.5 Deliver efficient and effective Council services to the community	✓	✓	✓	✓

# 4. Service Levels

## 4.1 Roads Assets - Service Levels

Theme	Goal	Strategy	Accessibility	Quality	Affordability	Responsiveness	Health & Safety
	1.1 Growth sustained	1.1.1 Plan infrastructure and assets to meet needs of growing population	✓	✓	✓	✓	✓
	by well-planned and accessible infrastructure	1.1.2 Deliver infrastructure and assets to meet community needs	✓	✓	✓	✓	✓
	1.2 Connected and integrated transport	1.2.1 Improve state and regional transport connections to and throughout the Strathfield LGA $$	✓	✓	✓	✓	✓
CONNECTIVITY	networks servicing all areas of the Strathfield LGA	1.2.2 Connect and provide local transport networks within the Strathfield LGA	✓	✓	✓	✓	✓
	1.3 Transformed and connected information and service delivery	1.3.1 Improve service delivery and information access utilising technology	✓	✓	✓	✓	✓
		1.3.2 Utilise varied techniques to effectively communicate and inform the community	✓	✓	✓	✓	✓
	2.1 Socially cohesive and connected	2.1.1 Build community resilience, capacity and promote connected and social cohesive communities	✓	✓	✓	✓	✓
	communities	2.1.2 Deliver programs to meet identified community needs in partnership with key stakeholders, community and government agencies	✓	✓	✓	✓	✓
COMMUNITY	2.2 Healthy and Active	2.2.1 Provide and manage open space, recreation and community facilities and programs to meet community and recreational needs	✓	✓	✓	✓	✓
WELLBEING	Communities	2.2.2 Promote healthy and active living programs	✓	✓	✓	✓	✓
		2.3.1 Work with key stakeholders to address community safety issues	✓	✓	✓	✓	✓
	2.3 Safe and accessible places	2.3.2 Plan and deliver strategies to improve community safety in Strathfield LGA	✓	✓	✓	✓	✓
	places	2.3.3 Prepare plans and provide resourcing for emergencies and natural disasters	✓	✓	✓	✓	✓

Theme	Goal	Strategy	Accessibility	Quality	Affordability	Responsiveness	Health & Safety
		3.1.1 Revitalise Town and Village centres	✓	✓	✓	✓	✓
CIVIC PRIDE AND PLACE	3.1 Engaged and	3.1.2 Develop and implement place promotion strategies	✓	✓	✓	✓	✓
	activated public places	3.1.3 Support productive and well managed local businesses	✓	✓	✓	✓	✓
MANAGEMENT	226	3.2.1 Facilitate and support cultural and learning programs and activities	✓	✓	✓	✓	✓
	3.2 Creative and cultural community	3.2.2 Promote and deliver events that connect community and build social cohesion	✓	✓	✓	✓	✓
	4.1 Quality, liveable and sustainable urban	4.1.1 Plan and deliver urban design and development that balances growth with quality living, sustainable and aesthetic outcomes	✓	✓	✓	✓	✓
	design complementing	4.1.2 Manage effective development assessment processes	✓	✓	✓	✓	✓
	local character	4.1.3 Address housing affordability	✓	✓	✓	✓	✓
	4.2 Clean, attractive and well maintained neighbourhoods	4.2.1 Reduce waste and improve reuse and recycling	✓	✓	✓	✓	✓
LIVEABLE NEIGHBOURHOODS		4.2.2. Maintain and enforce clean public areas and health standards	✓	✓	✓	✓	✓
	4.3 Thriving and resilient environment	4.3.1 Conserve, restore and enhance Strathfield's biodiversity and ecological health and resiliency	✓	✓	✓	✓	✓
		4.3.2 Develop environmental programs to educate and inform the community	✓	✓	✓	✓	✓
		4.3.3 Encourage sustainability and resource efficiency	✓	✓	✓	✓	✓
	5.1 Trust in Council's leadership and decision	5.1.1 Promote active community engagement and make decisions based on community priorities	✓	✓	✓	✓	✓
	making	5.1.2 Support integrity, transparency and accountability of decision making processes	✓	✓	✓	✓	✓
RESPONSIBLE		5.2.1 Undertake planning, review report and evaluate performance and progress	✓	✓	✓	✓	✓
LEADERSHIP		5.2.2 Employ and maintain a skilled workforce to deliver quality services	✓	✓	✓	✓	✓
	5.2 Accountable Council performance	5.2.3 Promote organisational culture of safety, best practice and continuous quality improvement	✓	✓	✓	✓	✓
		5.2.4 Maintain long-term financial sustainability of Strathfield Council	✓	✓	✓	✓	✓
		5.2.5 Deliver efficient and effective Council services to the community	✓	✓	✓	✓	✓

# 4.2 Drainage - Service Levels

Theme	Goal	Strategy	Accessibility	Quality	Affordability	Responsiveness	Health & Safety
	1.1 Growth sustained by well-planned and accessible	1.1.1 Plan infrastructure and assets to meet needs of growing population	✓	✓	✓	✓	✓
	infrastructure	1.1.2 Deliver infrastructure and assets to meet community needs	✓	✓	✓	✓	✓
	1.2 Connected and integrated transport	1.2.1 Improve state and regional transport connections to and throughout the Strathfield LGA	✓	✓	✓	✓	✓
CONNECTIVITY	networks servicing all areas of the Strathfield LGA	1.2.2 Connect and provide local transport networks within the Strathfield LGA	✓	✓	✓	✓	✓
	1.3 Transformed and	1.3.1 Improve service delivery and information access utilising technology	✓	✓	✓	✓	✓
	connected information and service delivery	1.3.2 Utilise varied techniques to effectively communicate and inform the community	✓	✓	✓	✓	✓
	2.1 Socially cohesive and connected communities	2.1.1 Build community resilience, capacity and promote connected and social cohesive communities	✓	✓	✓	✓	✓
		2.1.2 Deliver programs to meet identified community needs in partnership with key stakeholders, community and government agencies	✓	✓	<b>√</b>	✓	✓
COMMUNITY	2.2 Healthy and Active	2.2.1 Provide and manage open space, recreation and community facilities and programs to meet community and recreational needs	✓	✓	✓	✓	✓
WELLBEING	Communities	2.2.2 Promote healthy and active living programs	✓	✓	✓	✓	✓
		2.3.1 Work with key stakeholders to address community safety issues	✓	✓	✓	✓	✓
	2.3 Safe and accessible places	2.3.2 Plan and deliver strategies to improve community safety in Strathfield LGA	✓	✓	✓	✓	✓
	piaces	2.3.3 Prepare plans and provide resourcing for emergencies and natural disasters	✓	✓	✓	✓	✓

Theme	Goal	Strategy	Accessibility	Quality	Affordability	Responsiveness	Health & Safety
	3.1 Engaged and activated	3.1.1 Revitalise Town and Village centres	✓	✓	✓	✓	✓
	public places	3.1.2 Develop and implement place promotion strategies	✓	✓	✓	✓	✓
CIVIC PRIDE		3.1.3 Support productive and well managed local businesses	✓	✓	✓	✓	✓
AND PLACE MANAGEMENT	3.2 Creative and cultural	3.2.1 Facilitate and support cultural and learning programs and activities	✓	✓	✓	✓	✓
	community	3.2.2 Promote and deliver events that connect community and build social cohesion	✓	✓	✓	✓	✓
	4.1 Quality, liveable and sustainable urban design	4.1.1 Plan and deliver urban design and development that balances growth with quality living, sustainable and aesthetic outcomes	✓	✓	✓	✓	✓
	complementing local	4.1.2 Manage effective development assessment processes	✓	✓	✓	✓	✓
	character	4.1.3 Address housing affordability	✓	✓	✓	✓	✓
LIVEABLE	4.2 Clean, attractive and well	4.2.1 Reduce waste and improve reuse and recycling	✓	✓	✓	✓	✓
NEIGHBOURHOODS	maintained neighbourhoods	4.2.2 Maintain and enforce clean public areas and health standards	✓	✓	✓	✓	✓
	4.3 Thriving and resilient environment	4.3.1 Conserve, restore and enhance Strathfield's biodiversity and ecological health and resiliency	✓	✓	✓	✓	✓
		4.3.2 Develop environmental programs to educate and inform the community	<b>✓</b>	✓	✓	✓	✓
		4.3.3 Encourage sustainability and resource efficiency	✓	✓	✓	✓	✓
	5.1 Trust in Council's leadership and decision	5.1.1 Promote active community engagement and make decisions based on community priorities	✓	✓	✓	✓	✓
	making	5.1.2 Support integrity, transparency and accountability of decision making processes	✓	✓	✓	✓	✓
		5.2.1 Undertake planning, review report and evaluate performance and progress	✓	✓	✓	✓	✓
RESPONSIBLE LEADERSHIP		5.2.2 Employ and maintain a skilled workforce to deliver quality services	✓	✓	✓	✓	✓
	5.2 Accountable Council performance	5.2.3 Promote organisational culture of safety, best practice and continuous quality improvement	<b>✓</b>	✓	✓	✓	✓
		5.2.4 Maintain long-term financial sustainability of Strathfield Council	✓	✓	✓	✓	✓
		5.2.5 Deliver efficient and effective Council services to the community	✓	✓	✓	✓	✓

## 4.3 Parks – Service Levels

Theme	Goal	Strategy	Accessibility	Quality	Affordability	Responsiveness	Health & Safety
	1.1 Growth sustained by well-planned and accessible infrastructure	1.1.1 Plan infrastructure and assets to meet needs of growing population	✓	✓	✓	✓	✓
		1.1.2 Deliver infrastructure and assets to meet community needs	✓	✓	✓	✓	✓
	1.2 Connected and integrated transport	1.2.1 Improve state and regional transport connections to and throughout the Strathfield LGA	✓	✓	✓	✓	✓
CONNECTIVITY	networks servicing all areas of the Strathfield LGA	1.2.2 Connect and provide local transport networks within the Strathfield LGA	✓	✓	✓	✓	✓
	1.3 Transformed and	1.3.1 Improve service delivery and information access utilising technology	✓	✓	✓	✓	✓
	connected information and service delivery	1.3.2 Utilise varied techniques to effectively communicate and inform the community	✓	✓	✓	✓	✓
	2.1 Socially cohesive and	2.1.1 Build community resilience, capacity and promote connected and social cohesive communities	✓	✓	✓	✓	✓
	connected communities	2.1.2 Deliver programs to meet identified community needs in partnership with key stakeholders, community and government agencies	rship 🗸 🗸	✓	✓	✓	✓
COMMUNITY	2.2 Healthy and Active Communities	2.2.1 Provide and manage open space, recreation and community facilities and programs to meet community and recreational needs	✓	✓	✓	✓	✓
WELLBEING		2.2.2 Promote healthy and active living programs	✓	✓	✓	✓	✓
		2.3.1 Work with key stakeholders to address community safety issues	✓	✓	✓	✓	✓
	2.3 Safe and accessible places	2.3.2 Plan and deliver strategies to improve community safety in Strathfield LGA	✓	✓	✓	✓	✓
	places	2.3.3 Prepare plans and provide resourcing for emergencies and natural disasters	✓	✓	✓	✓	✓
	3.1 Engaged and activated	3.1.1 Revitalise Town and Village centres	✓	✓	✓	✓	✓
	public places	3.1.2 Develop and implement place promotion strategies	✓	✓	✓	✓	✓
CIVIC PRIDE AND PLACE		3.1.3 Support productive and well managed local businesses	✓	✓	✓	✓	✓
MANAGEMENT	226	3.2.1 Facilitate and support cultural and learning programs and activities	✓	✓	✓	✓	✓
	3.2 Creative and cultural community	3.2.2 Promote and deliver events that connect community and build social cohesion	✓	✓	✓	✓	✓

Theme	Goal	Strategy	Accessibility	Quality	Affordability	Responsiveness	Health & Safety
	4.1 Quality, liveable and sustainable urban design	4.1.1 Plan and deliver urban design and development that balances growth with quality living, sustainable and aesthetic outcomes	✓	✓	✓	✓	✓
	complementing local	4.1.2 Manage effective development assessment processes	✓	✓	✓	✓	✓
	character	4.1.3 Address housing affordability	✓	✓	✓	✓	✓
	4.2 Clean, attractive and well maintained	4.2.1 Reduce waste and improve reuse and recycling	✓	✓	✓	✓	✓
LIVEABLE NEIGHBOURHOODS	neighbourhoods	4.2.2 Maintain and enforce clean public areas and health standards	✓	✓	✓	✓	✓
	4.3 Thriving and resilient environment	4.3.1 Conserve, restore and enhance Strathfield's biodiversity and ecological health and resiliency	✓	✓	✓	✓	✓
		4.3.2 Develop environmental programs to educate and inform the community	✓	✓	✓	✓	✓
		4.3.3 Encourage sustainability and resource efficiency	✓	✓	✓	✓	✓
	5.1 Trust in Council's	5.1.1 Promote active community engagement and make decisions based on community priorities	✓	✓	✓	✓	✓
	leadership and decision making	5.1.2 Support integrity, transparency and accountability of decision making processes	✓	✓	✓	✓	✓
RESPONSIBLE		5.2.1 Undertake planning, review report and evaluate performance and progress	✓	<b>✓</b>	<b>✓</b>	✓	✓
LEADERSHIP		5.2.2 Employ and maintain a skilled workforce to deliver quality services	✓	✓	✓	✓	✓
	5.2 Accountable Council performance	5.2.3 Promote organisational culture of safety, best practice and continuous quality improvement	✓	<b>✓</b>	<b>✓</b>	✓	✓
		5.2.4 Maintain long-term financial sustainability of Strathfield Council	✓	✓	✓	✓	✓
		5.2.5 Deliver efficient and effective Council services to the community	✓	✓	✓	✓	✓

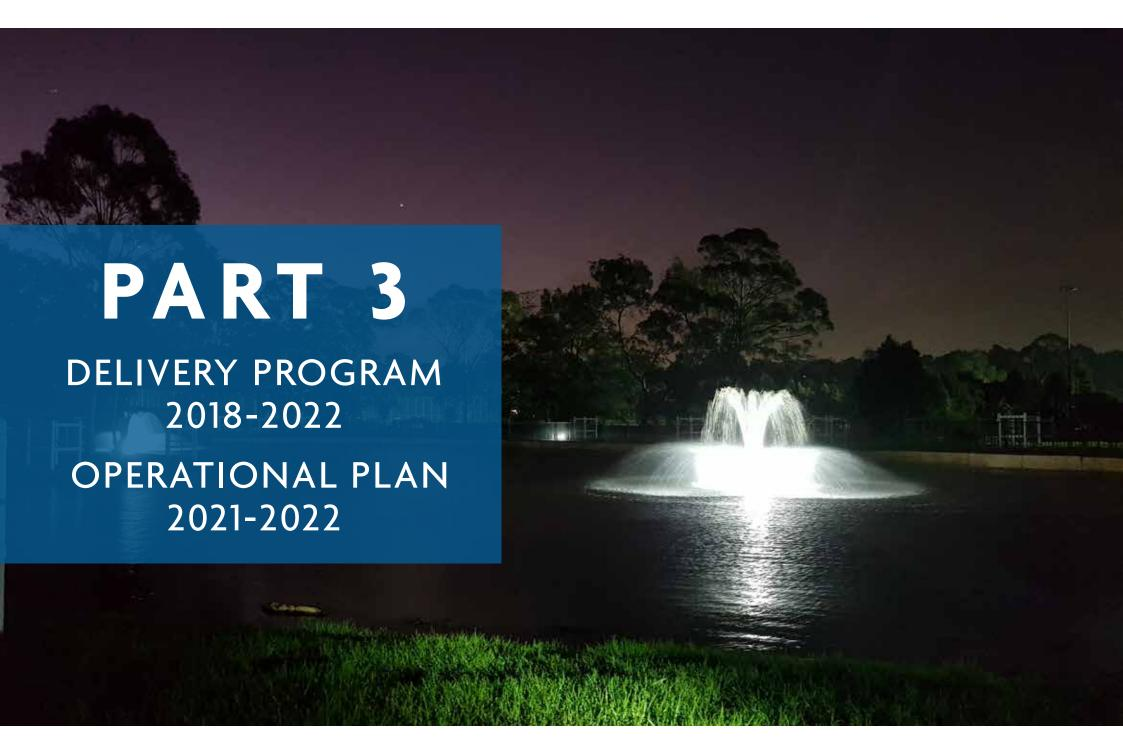
# 4.4 Buildings – Service Levels

Theme	Goal	Strategy	Accessibility	Quality	Affordability	Responsiveness	Health & Safety
	1.1 Growth sustained by well-planned and accessible	1.1.1 Plan infrastructure and assets to meet needs of growing population	✓	✓	✓	✓	✓
	infrastructure	1.1.2 Deliver infrastructure and assets to meet community needs	✓	✓	✓	✓	✓
	1.2 Connected and integrated transport networks servicing	1.2.1 Improve state and regional transport connections to and throughout the Strathfield LGA	✓	✓	✓	✓	✓
CONNECTIVITY	all areas of the Strathfield LGA	1.2.2 Connect and provide local transport networks within the Strathfield LGA	✓	✓	✓	✓	✓
	1.3 Transformed and connected information and	1.3.1 Improve service delivery and information access utilising technology	✓	✓	✓	✓	✓
	service delivery	1.3.2 Utilise varied techniques to effectively communicate and inform the community	✓	✓	✓	✓	✓
		2.1.1 Build community resilience, capacity and promote connected and social cohesive communities	✓	✓	✓	✓	✓
	2.1 Socially cohesive and connected communities	2.1.2 Deliver programs to meet identified community needs in partnership with key stakeholders, community and government agencies	<b>√</b>	✓	✓	✓	✓
COMMUNITY	2.2 Healthy and Active	2.2.1 Provide and manage open space, recreation and community facilities and programs to meet community and recreational needs	✓	✓	✓	✓	✓
WELLBEING	Communities	2.2.2 Promote healthy and active living programs	✓	✓	✓	✓	✓
		2.3.1 Work with key stakeholders to address community safety issues	✓	✓	✓	✓	✓
	2.3 Safe and accessible places	2.3.2 Plan and deliver strategies to improve community safety in Strathfield LGA	<b>✓</b>	✓	✓	✓	✓
		2.3.3 Prepare plans and provide resourcing for emergencies and natural disasters	<b>√</b>	✓	✓	✓	✓
		3.1.1 Revitalise Town and Village centres	✓	✓	✓	✓	✓
	3.1 Engaged and activated public places	3.1.2 Develop and implement place promotion strategies	✓	✓	✓	✓	✓
CIVIC PRIDE AND PLACE	,	3.1.3 Support productive and well managed local businesses	✓	✓	✓	✓	✓
MANAGEMENT	3.2 Croative and cultural	3.2.1 Facilitate and support cultural and learning programs and activities	✓	✓	✓	✓	✓
	3.2 Creative and cultural community	3.2.2 Promote and deliver events that connect community and build social cohesion	✓	✓	✓	✓	✓

Theme	Goal	Strategy	Accessibility	Quality	Affordability	Responsiveness	Health & Safety
	4.1 Quality, liveable and sustainable urban design complementing local character	4.1.1 Plan and deliver urban design and development that balances growth with quality living, sustainable and aesthetic outcomes	<b>√</b>	<b>√</b>	<b>√</b>	<b>√</b>	<b>√</b>
	4.2 Clean, attractive and well	4.2.1 Reduce waste and improve reuse and recycling	✓	✓	✓	✓	✓
LIVEABLE NEIGHBOURHOODS	maintained neighbourhoods	4.2.2. Maintain and enforce clean public areas and health standards	✓	✓	✓	✓	✓
NEIGHBOOKHOODS		4.3.1 Conserve, restore and enhance Strathfield's biodiversity and ecological health and resiliency	✓	✓	✓	✓	<b>✓</b>
	4.3 Thriving and resilient environment	4.3.2 Develop environmental programs to educate and inform the community	✓	✓	✓	✓	✓
		4.3.3 Encourage sustainability and resource efficiency	✓	✓	✓	✓	✓
	5.1 Trust in Council's leadership and decision	5.1.1 Promote active community engagement and make decisions based on community priorities	✓	✓	✓	✓	✓
	making	5.1.2 Support integrity, transparency and accountability of decision making processes	<b>✓</b>	✓	✓	✓	✓
DECDONICIDI E		5.2.1 Undertake planning, review report and evaluate performance and progress	<b>✓</b>	✓	✓	✓	✓
RESPONSIBLE LEADERSHIP		5.2.2 Employ and maintain a skilled workforce to deliver quality services	<b>✓</b>	✓	✓	✓	✓
	5.2 Accountable Council performance	5.2.3 Promote organisational culture of safety, best practice and continuous quality improvement	✓	✓	✓	✓	✓
		5.2.4 Maintain long-term financial sustainability of Strathfield Council	✓	✓	✓	✓	✓
		5.2.5 Deliver efficient and effective Council services to the community	✓	✓	✓	✓	✓









# Section 1: Introduction to Delivery Program 2018-2022 and Operational Plan 2021-2022

Thank you for taking the time to read through Strathfield Council's Delivery Program for 2018-2022 and its Operational Plan for 2021-2022.

In accordance with the Integrated Planning and Reporting framework, Council has adopted its Community Strategic Plan *Strathfield 2030* after extensive community engagement. The goals and strategies of *Strathfield 2030* are implemented via Council's Delivery Program and Operational Plan.

The Council Operational Plan 2021-2022 is derived from the Delivery Program 2018-2022 which outlines what Council intends to achieve over the life of the plan, in order to work towards realising the community's long term vision as set out in the Strathfield 2030 Community Strategic Plan.

The annual Operational Plan details individual projects and services that Council will undertake for the 12 month period in line with allocated resources.

The Integrated Planning and Reporting framework is also focused on the financial sustainability of Council, which involves ensuring that services, facilities and functions are properly resourced. Council is constantly assessing performance and efficiency in the short-term and the long-term to ensure that Council maintains its focus on providing quality and cost effective services to residents and ratepayers.

Council's continuing financial sustainability requires continuing investment and maintenance of the community's assets and improving efficiencies and services throughout the organisation.

To ensure the community is kept informed of Council's progress against its strategic goals and delivery objectives, Council reports quarterly to the community on its progress against the Budget, with a progress report on the performance of the Delivery Program presented at minimum every six months.

# Highlights from this Plan

This financial year is the final year in the current Delivery Program cycle. Many of the projects initiated under the Delivery Program have been completed in prior years which include upgrades of parks, sportsgrounds, playgrounds, roads and footpaths. This plan is focused on completing projects and works that were identified as priority projects.

In 2021-2022, Council will focus on:

- Upgrades of Strathfield South and Homebush retail centres
- Upgrades of pedestrian bridges at Powells Creek and improved public domains at Parramatta Road and adjoining streets
- Continuation of upgrades to the Hudson District Park including fragrant garden, courts, kiosk and redevelopment of the golf driving range (conditional on available grant funding)
- New amenities and kiosk for Strathfield Park
- Review of Strathfield's Local Environmental Plan and preparation of Development Control Plans
- Delivering transport across the Council area via the Strathfield Connector Bus service
- Provision and enhancement of the quality of Council's core service areas in community, environmental, information, cultural and learning, waste, planning and development services
- Renewal and maintenance of parks, roads, footpath and drainage infrastructure across all areas of the Strathfield Council area







### **Councillors**

'Strathfield's Councillors were elected in September 2017 and will serve until the next election in September 2021. The Mayor and Deputy Mayor, Cr Antoine Doueihi and Cr Karen Pensabene were elected to serve until September 2021.



CR ANTOINE DOUEIHI

Mayor of Strathfield

T: 0428 098 069

E: cr.doueihi@strathfield.nsw.gov.au



CR KAREN PENSABENE
Deputy Mayor of Strathfield
T: 0428 410 856
E: cr.pensabene@strathfield.nsw.gov.au



CR MATTHEW BLACKMORE
T: 0428 952 095
E: cr.blackmore@strathfield.nsw.gov.au



CR MARYANNE DUGGAN
T: 0428 779 701
E: cr.duggan@strathfield.nsw.gov.au



CR NELLA HALL
T: 0428 307 097
E: cr.hall@strathfield.nsw.gov.au



CR STEPHANIE KOKKOLIS
T: 0427 521 467
E: stephanie.kokkolis@strathfield.nsw.gov.au



CR GULIAN VACCARI
T: 0498 201 304
E: gulian.vaccari@strathfield.nsw.gov.au



### **Community Vision**

The community vision describes the community's aspirations for the future of the Strathfield Local Government Area by 2030:

"Strathfield is a culturally diverse and socially cohesive community with respect for its heritage and environment and proud of its well-connected transport, business and educational institutions".

### **Our Values**

Strathfield Council has adopted a statement of values which expresses the commitment to serving the community.

#### Teamwork

I am constructive
I contribute positively to the team and the organisation
I provide good customer service to other teams, in a timely fashion

#### Integrity

I communicate in an open and genuine manner I do what I say I treat everyone equally, with fairness and respect

#### • Accountability

I will deliver / do what I say I will
I take responsibility for the part I play in this organisation
I am clear and transparent in all that I do

#### • Wellbeing and Safety

I will ensure that everyone gets home at night, safely I raise safety concerns immediately I ask 'are you ok' if I notice that someone might be struggling

## **Snapshot of the Strathfield Area**

Strathfield Council was incorporated in 1885 and is centrally located in Sydney's Inner West. The area is well known for its transport, schools, attractive streetscapes, parks and buildings.

#### Strathfield - the Place

The Strathfield Council area is located in Sydney's Inner West about 10.5 kilometres from the City Centre and half way between Parramatta and the City. Strathfield Council has a total area of approximately 14.1 square kilometres.

Strathfield Council is bounded by Homebush Bay Drive to the north, Powells Creek, The Boulevarde and Coronation Parade to the east, Punchbowl Road and Juno Parade in the south and Roberts Road, Chullora rail yards, Rookwood Cemetery and the Sydney Olympic Park rail line to the west.

The Council area includes the suburbs of Strathfield (postcode 2135), Strathfield South (2136), Homebush (2140), Homebush West (2140), part of Belfield (2191) and part of Greenacre (2190). Sydney Markets is also located within the Strathfield Local Government Area and has its own postcode, 2129.

Strathfield is predominantly residential but has significant commercial and industrial areas. The major commercial centre is the Strathfield Town Centre adjacent to Strathfield Station, with commercial areas also located at Homebush, Homebush West, Sydney Markets, Strathfield South and Cave Road. The Strathfield Council area is a major transport hub with three train stations at Strathfield, Homebush and

Flemington. Strathfield Rail Station is one of the largest stations in NSW featuring metro, regional, freight, country and state rail connections. Major roadways such as Parramatta Road, Hume Highway (Liverpool Road), Homebush Bay Drive/Centenary Drive and the M4/Westconnex pass through Strathfield.

Strathfield is considered the educational centre of the Inner West with 15 public and private schools and a university.

#### Strathfield – its People

As at 30 June 2019, the estimated residential population (ERP) of Strathfield was 46,926. From 2006 to 2019, the population of Strathfield LGA has increased by over 14,000 persons, representing an increase of more than 30%. This steady growth is primarily due to construction of new unit developments. There has been a slight increase in persons per dwelling from 2.87 in 2011 to 2.91 in 2016.

Strathfield has a larger percentage of persons aged 25 to 34 years than Greater Sydney, 20.1% compared to 15.4%, and larger percentage of persons aged 18 to 24 years than Greater Sydney 12.1% to 9.5%. Correspondingly, other age groups are lower in proportion though most age groups increased numerically in the 2016 Census. The largest changes in age structure in the Strathfield area between 2011 and 2016 were in the following age groups:

- 25 to 34 years (+2,245 people)
- 18 to 24 years (+727 people)
- 35 to 49 years (+658 people)
- 50 to 59 years (+410 people)

Analysis of the household/family types in Strathfield Council area in 2016 compared to Greater Sydney and Inner West shows that there were a higher proportion of couple families with children and a lower proportion of lone households. Overall, 37.5% of households were couple families with children compared to 35.3% in Greater Sydney and 16.3% are lone households in Strathfield compared to 20.4% in Greater Sydney (2016 ABS Census).

The Indigenous population represents 0.3% of the Strathfield population or 115 people (2016 ABS Census).

The Strathfield Council area has greater cultural diversity than the rest of NSW with approximately 56.3% of residents born overseas compared to 36.7% for Greater Sydney Area (2016 ABS Census). Outside of those born in Australia, the main countries of birth are India, China, South Korea, Sri Lanka, Nepal, Vietnam, Hong Kong, Lebanon, Philippines and Italy. Nearly 64% of residents speak a language other than English at home which includes Cantonese, Mandarin, Korean, Tamil and Arabic.

### Strathfield's Natural and Built Environment

The Strathfield Council area has a large number of parks and natural areas, which include bush remnants, revegetated parkland, open parkland, urban neighbourhood parks and wetlands. About 9% of Council's total area is public parks and open space.

Strathfield Council's main waterways are: Saleyards and Powells Creek, in the north of the council area, which

flow to join the Parramatta River at Homebush Bay and Coxs Creek and the Cooks River, which flow to the southeast to Botany Bay.

The Council area contains a high proportion of medium and high density type dwellings, 57.88% compared to 40.3% of separate houses (ABS 2016). This is a significant difference to Greater Sydney, where 47.8% are houses and 43.8% are medium to high density.

In the Strathfield Council area, 50% of households were purchasing or fully owned their home, 35.7% were renting privately, and 3.9% were in social housing in 2016. In the Strathfield Council area, 37.1% of households with a mortgage were making high loan repayments of \$2,600 or more per month in 2016 and 18.2% were paying low repayments, compared with 36.5% and 17.3% respectively in Greater Sydney.

#### **Strathfield's Socio-Economic Profile**

On the socio-economic index (SEIFA) Strathfield Council ranks in the top 20% of NSW as the least disadvantaged Council areas with a Socio-Economic Index of Disadvantage and Advantage rating of 1063. The index summarises information about the economic and social conditions of people and households within Council areas, including both relative advantage and disadvantage measures.

#### Strathfield's Economy

Strathfield Council has the highest amount of developed and undeveloped employment land in the Inner West.

Estimated Gross Regional Product (GRP) of Strathfield area was \$4.28 billion as at 30 June 2019 (NIEIR 2019)

6,244 businesses are registered in the Strathfield Council area (ABS 2019).

There is an estimated 29,805 jobs in the Strathfield Council area and 24,219 residents of Strathfield LGA are employed (NIEIR 2019).

The largest industry in the Strathfield LGA is Transport, Postal and Warehousing with 14.8% of total employment (4.7% NSW) followed by Retail Trade on 13.9% (9.7% NSW) and Wholesale Trade on 9.3% (3.1% NSW).

The resident labour force of the Strathfield LGA was composed of 64.6% full-time workers and 32.9% part-time; 55.8% were male and 44.2% were female.

#### The Governance of Strathfield

The Strathfield Council area is located in the federal electorates of Reid and Barton. Since the 2016 federal election, the elected representatives are for the electorate of Reid, Fiona Martin MP (Liberal Party) and the electorate of Watson, Tony Bourke MP (Labor Party).

Strathfield Council is located mainly in the state electorate of Strathfield and a small area in Greenacre in the electorate of Lakemba. Since the 2019 State election, the electorate of Strathfield is represented by Jodi McKay MP and electorate of Lakemba by Jihad Dib MP (Labor Party).

Strathfield Council has seven councillors including the Mayor. Council has no wards. The Council election will be held in September 2021.

Strathfield Council was incorporated on 2 June 1885, which included the suburbs of Redmyre (renamed Strathfield), Homebush and Druitt Town (renamed Strathfield South). The Council area has expanded in size with addition of new areas. This includes additions of the Flemington area (now Homebush West) in 1892 and the Richmond Road precinct in 1930, the former Homebush Council in 1947 and the west ward of the former Enfield Council (including parts of Strathfield South, Belfield and Greenacre) in 1949. There have been two minor boundary adjustments in 1953 with Bankstown Council and 1992 with Auburn Council.

### **How Council Works**

Local government in NSW is based on the principle of representative democracy. This means that the people elect representatives (councillors) to their local council to make decisions on their behalf. In New South Wales, local government elections are generally held in September every four years. The last election was held in September 2017.

All residents of Strathfield Local Government Area (LGA) who are eligible to vote must vote. Property owners who live outside of the LGA may vote by registering their intention to vote on the non-residential roll.

Strathfield Council is made up of seven Councillors. The Mayor is elected from and by the Councillors. The Mayor chairs Council meetings, represents Council at official functions and is Council's official spokesperson.

The Mayor and Councillors meet regularly at formal Council Meetings to make decisions on policies and other important issues. It is the responsibility of the Chief Executive Officer and Council staff to implement the decisions of Council.

The General Manager is the Chief Administrative Officer and is appointed by Council. The responsibilities of this position include the overall administration of the Council organisation and employee matters, management of the Council's financial affairs, the implementation of policies and advising Council on all aspects of local government.

Council's main sources of revenue are rates, government grants, investments, fees and other charges. This income is used to provide a range of services. The powers of Council are derived from the Local Government Act 1993 and other Acts enacted by the Parliament of NSW.

It is the responsibility of Councillors to make decisions on all areas of policy and resourcing priorities, including the level and extent of works and services to be provided throughout the year. These decisions are adopted through a majority voting system, with each Councillor having one vote. In the case of an equal number of votes, the Chairperson has the casting vote.

#### **Meetings Open to the Public**

Council's Ordinary meetings are held on the first Tuesday of the month commencing at 6.30pm at Strathfield Council Chambers. At these meetings, reports from Council officers are submitted, with a recommendation, for the consideration of the councillors. The councillors then make a resolution based on these reports that can be acted upon immediately by Council staff. Council Meetings are open to the public and are broadcast live on the internet, but there are occasions when a meeting will be closed to the public as discussions may relate to legal, or other confidential matters.

# Section 2: Understanding the Delivery Program and Operational Plan

## Understanding the Delivery Program and Operational Plan

Council, in consultation with the community, developed *Strathfield 2030*, our Community Strategic Plan. This plan reflects the aspirations and needs of the community for the area they live and operate in. *Strathfield 2030* was first adopted following extensive community consultation. The program is regularly reviewed to ensure the strategic directions set in the Plan are achievable, particularly in consideration of Council's resourcing capacity and state and regional planning frameworks.

In developing the Operational Plan, assumptions are made about the Council's capacity to deliver the targets identified, however as noted, should financial, workforce and capital resources or the framework in which local government operates change, further review of programs and plans will occur which may change priorities and activities undertaken by Council.

#### 2030 Community Strategic Plan

The Strathfield 2030 Community Strategic Plan guides and informs Council's medium to long term planning and decision making by setting goals and strategies for Strathfield's growth to 2030 and beyond. Council is the key driver of Strathfield 2030, but its implementation is also the shared responsibility of all community stakeholders. Council does not have full responsibility for implementing nor resourcing all the community's aspirations. Other stakeholders, including government agencies, non-government organisations, community groups and individuals also have a role to play in delivering these outcomes. Strathfield 2030 established five strategic themes which sets out the principle activities of the Council.

These themes include:

- CONNECTIVITY
- COMMUNITY WELLBEING
- CIVIC PRIDE AND PLACE MANAGEMENT
- LIVEABLE NEIGHBOURHOODS
- RESPONSIBLE LEADERSHIP

#### **Delivery Program 2018-2022**

The Strathfield Council Delivery Program 2018-2022 outlines how the goals and strategies of the *Strathfield 2030* plan will be implemented. The Delivery Program is a fixed-term four year plan, designed as a single point of reference for all projects and services to be undertaken by Council. Plans, activities and funding allocations must be directly linked to this Program.

#### **Operational Plan 2021-2022**

The Operational Plan is a subset of the Delivery Program and is prepared annually in line with a detailed annual budget and statement of Council's Revenue Policy, including proposed rates, fees and charges. It sets out individual actions for each project, activity or service to be undertaken and targets.

#### **Resourcing Strategies**

Strathfield 2030 is supported by resourcing strategies including Long Term Financial Plan, Asset Management Strategies and Plans and Workforce Management Plan.





## How will we measure our progress?

#### **Monitoring and Reporting**

In accordance with Integrated Planning and Reporting requirements, the Operational Plan is prepared each year in conjunction with the periodic review of Council's Delivery Program and Resourcing Strategy.

A financial assessment of performance is reported quarterly to Council in accordance with the *Local Government Act 1993*.

A progress report on the performance of the Delivery Program is presented at minimum every six months to Council.

#### **Annual Report and End of Term Report**

The Annual Report details Council's performance in meeting the targets outlined in the Operational Plan and provides information that must be disclosed under the Local Government Act 1993. The Report also contains detailed externally audited financial statements. The End of Term Report will be presented in 2021 to report on 'Council's progress against its CSP goals and strategies over the Council term.

## **Connectivity Theme**

The community strategic plan, *Strathfield 2030*, was developed from extensive consultation with the Strathfield community and reviews of state, regional and council plans and strategies. Strathfield is situated in one of the fastest growing regions in Australia, which poses challenges and opportunities for Strathfield to the year 2030 and beyond.

The broad theme of connectivity is divided up into three key goals: transport, integrated planning and communication technologies. The key goals that are seen as important to achieving the aspirations of a more connected community are as follows:

#### Goal 1.1 - Growth sustained by well-planned and accessible infrastructure

Plan at a regional and local level for infrastructure and assets to meet the needs of a growing population; and deliver infrastructure and assets to meet community needs.

#### Goal 1.2 - Connected and integrated transport networks servicing all areas of the Strathfield LGA

Improve state and regional transport connections to and through the Strathfield area such as trains and buses; and connect and provide local transport networks within the Strathfield area such as community transport, local roads and footpaths etc.

#### Goal 1.3 - Transformed and connected information and service delivery

Technology provides opportunities to better communicate information as well as deliver more effective services and improved use of facilities and utilise varied techniques to effectively communicate and inform the community.

Strath	nfield 2030 Goals	Strathf	eld 2030 Strategies	Deliver	y Program 2018-2022	Operati	onal Plan 2021-2022 Actions	Responsibility
		1.1.1	Plan and deliver infrastructure and assets to meet needs of growing	1.1.1.1	Provide timely and effective advocacy to Government and leadership on issues affecting current and future populations of the Strathfield area	1.1.1.1	Make representations and engage with Government Agencies concerning planning and delivery of major and regional infrastructure and services consistent with population growth	Planning, Environment & Urban Services
			population	1.1.1.2	Prepare short to long term infrastructure and asset strategies to support needs of growing community	1.1.1.2.1	Review and update local infrastructure, assets strategies and plans	Planning, Environment & Urban Services
						1.1.2.1.1	Inspect and monitor Council managed infrastructure and carry out maintenance schedules and repairs/renewal where required	Planning, Environment & Urban Services
	Growth sustained					1.1.2.1.2	Implement roads, footpath, drainage, kerb and gutter renewal and/or upgrades in accordance with 2021-2022 Capital Works program	Planning, Environment & Urban Services
1.1	by well-planned and accessible infrastructure					1.1.2.1.3	Implement parks maintenance and minor upgrades	People, Place and Civic Services
		1.1.2	Deliver infrastructure and assets to meet community needs	1.1.2.1	Plan and deliver infrastructure and assets to meet needs of growing population	1.1.2.1.4	Implement upgrades of Strathfield South and Homebush Town Centre commencing 2021	Planning, Environment & Urban Services
						1.1.2.1.5	Plan and construct new Council Depot and SES building	Planning, Environment & Urban Services
						1.1.2.1.6	Construction of three pedestrian bridges across Powells Creek at Lorraine, Hamilton and George Streets connecting Strathfield and City of Canada Bay LGA (Parramatta Road Urban Amenity Improvement Plan - PRUAIP)	Planning, Environment & Urban Services
						1.1.2.1.7	Upgrade Parramatta Road public domain at Station Street and between George St and Smallwood Ave (PRUAIP)	Planning, Environment & Urban Services

Stratl	hfield 2030 Goals	Strathfi	eld 2030 Strategies	Deliver	y Program 2018-2022	Operati	onal Plan 2021-2022 Actions	Responsibility
	Growth sustained					1.1.2.2.1	Plan and progress Hudson Park projects including fragrant garden, courts and redevelopment of golf driving range (conditional on funding availability)	People, Place and Civic Services
1.1	by well-planned and accessible infrastructure	1.1.2	Deliver infrastructure and assets to meet community needs	1.1.2.2	Plan and deliver major community and recreational facilities	1.1.2.2.2	Complete building and fitout of new Strathfield Park Public Amenities Building and Kiosk	People, Place and Civic Services
						1.1.2.2.3	Finalisation of construction and administration of kiosk licence and opening of facility in Hudson Park	People, Place and Civic Services
				1.2.1.1	Make representations to NSW Government on regional transport planning and services affecting Strathfield LGA	1.2.1.1.1	Make representations and engage with NSW Government concerning integrated and interchange transport planning, service delivery and improved timetabling of rail services	Planning, Environment & Urban Services
1.2	Connected and integrated transport networks across Strathfield LGA	transport connections to and through and across the Strathfield LGA	1212	Maintain and embellish regionally	1.2.1.2.1	Maintain and upgrade cycle and pedestrian pathways along Cooks River and Powells Creek	Planning, Environment & Urban Services	
	networks across			1.2.1.2	connected cycleways	1.2.1.2.2	Improve and upgrade cycleway and Bridge Road domain (GSC program 2021)	Planning, Environment & Urban Services

Strat	hfield 2030 Goals	Strathf	ield 2030 Strategies	Deliver	y Program 2018-2022	Operati	onal Plan 2021-2022 Actions	Responsibility
				1.2.2.1	Plan and implement integrated and connected public and private transport	1.2.2.1.1	Operate and monitor usage and timetabling of the Strathfield Connector Bus service	Planning, Environment & Urban Services
				1.2.2.1	networks in Strathfield LGA	1.2.2.1.2	Review and implement the priority actions of Active Transport Plan	Planning, Environment & Urban Services
1.2	Connected and integrated transport	1.2.2	Connect and provide local transport networks within the		Manage and provide accessible parking in high demand areas	1.2.2.2.1	Monitor parking scheme programs and strategies that address traffic movement and parking accessibility	Planning, Environment & Urban Services
	networks across Strathfield LGA	1.2.2	Strathfield LGA	1.2.2.2		1.2.2.2.2	Manage daily traffic and parking patrols in areas with high volume movement or parking demand eg schools, shopping areas, town centres, transport hubs, parks and sportsgrounds	Planning, Environment & Urban Services
				1.2.2.3	Plan and implement programs to improve road safety	1.2.2.3.1	Prepare and deliver the annual roads safety program and audit traffic signs, road markings and maintenance	Planning, Environment & Urban Services
				1211	Identify and implement technologies	1.3.1.1.1	Maintain and improve the public wifi infrastructure	Corporate
	Transformed		Improve service delivery and	1.3.1.1	1.3.1.1 and strategies to transform services and public access	1.3.1.1.2	Implement upgrades to Council's systems to improve organisational efficiencies and capacity	Services
1.3	and connected information and service delivery	1.3.1	information access utilising technology			1.3.1.2.1	Provide regular updates to the community on actions, proposals and decisions affecting the local community	
				1.3.1.2	Provide informative, accurate and timely communications	1.3.1.2.2	Review communication strategies.  Maintain, monitor and issue Council's communication including print, website, social media ensuring information is available and up-to-'date'	Office of CEO

## Community Wellbeing Theme

The community strategic plan, *Strathfield 2030*, was developed from extensive consultation with the Strathfield community and reviews of state, regional and council plans and strategies.

The broad theme of community wellbeing is divided up into three key goals: social cohesiveness, healthy and active community and safe and accessible places. The key goals that are seen as important to achieving the aspiration of a safe, healthy, inclusive and harmonious community are as follows:

#### Goal 2.1 - Socially cohesive and connected communities

Build community resilience, capacity and promote connected and socially cohesive communities and deliver programs to meet identified community needs in partnership with key stakeholders, community and government agencies.

#### Goal 2.2 - Healthy and active community

Provide and manage open space, recreation and community facilities and programs to meet community and recreational needs and promote healthy and active living programs.

#### Goal 2.3 - Safe and accessible places

Work with key stakeholders to address community safety issues, plan and deliver strategies to improve community safety in Strathfield Local Government Area and prepare plans and provide resourcing for emergencies and natural disasters.

Strat	thfield 2030 Goals	Strath	field 2030 Strategies	Deliver	y Program 2018-2022	Operatio	nal Plan 2021-2022 Actions	Responsibility
		2.1.1	Build community resilience, capacity and promote connected and social cohesive communities	2.1.1.1	Plan and facilitate community development programs that promote connected and socially cohesive communities	2.1.1.1	Facilitate and in partnership with key stakeholders, the use of 'Council's community facilities to provide program and services to meet the needs of local community including Homebush West Community Centre, Bates St Community Centre and High St Centre	
2.1	Socially cohesive and connected communities		Deliver programs to meet identified	2.1.2.1	Support and provide opportunities for carers and people with a disability to participate in community life.	2.1.2.1.1	Facilitate and in partnership with disability and carer providers, promote disability inclusion, provide information and address actions in Council's Disability Inclusion Plan	
		2.1.2	and government agencies	2.1.2.2	Support an age friendly community to facilitate social connections, healthy and independent lives for older residents	2.1.2.2.1	Facilitate and work in partnerships to provide programs and events to support older residents	People, Place and Civic Services
				2.1.2.3	Provide opportunities for social inclusion and connection for CALD communities, particularly new settlers	2.1.2.3.1	Facilitate programs and partnerships to support CALD community and new settlers	
		2.1.2	Deliver programs to meet identified community needs in partnership with key stakeholders, community	2.1.2.4	Facilitate programs and services for children and their families	2.1.2.4.1	Facilitate programs that support children and their families	
			and government agencies	2.1.2.5	Facilitate programs and services for young people	2.1.2.5.1	Facilitate programs and events that meet needs of young people	
2.1	Socially cohesive and connected communities			2.1.3.1	Develop or support programs to	2.1.3.1.1	Manage and facilitate volunteer programs for Council and with local community based and not for profit organisations	Office of CEO
	Provide opportunities for  2.1.3 community participation in local activities		encourage community participation	2.1.3.1.2	Coordinate Strathfield community choir activities and participation	Office of CEO		
				2.1.3.2	Provide financial assistance and incentives for local community programs and events	2.1.3.2.1	Review, promote and administer local community grants	People, Place and Civic Services

Stra	thfield 2030 Goals	Strath	field 2030 Strategies	Delive	ry Program 2018-2022	Operatio	nal Plan 2021-2022 Actions	Responsibility	
2.2				Provide and manage open space,	2.2.1.1	Review planning strategies for open space, community and recreational facilities.	2.2.1.1.1	Review planning strategies and management plans for parks and open space, community and recreational facilities to protect and beautify Strathfield's parklands and open areas	People, Place and Civic Services Office of CEO
	Healthy and Active	2.2.1	recreation and community facilities and programs to meet community and recreational needs	2.2.1.2	Manage and optimise use of parks,	2.2.1.2.1	Manage hire and agreements for formal use of sportsgrounds, parks and facilities	Corporate Services Office of CEO	
	Communities				sportsgrounds and recreational facilities	2.2.1.2.2	Monitor and maintain parks, amenities, playgrounds and recreational facilities to a high standard	People, Place and Civic Services	
		2.2.2	Promote healthy and active living programs	2.2.2.1	Facilitate community participation and partnerships to promote active and healthy living programs	2.2.2.1.1	Promote programs and liaise with local sporting, community and recreation organisations to deliver learning, health and social wellbeing for general community and specific target groups	People, Place and Civic Services	
2.2	Safe and accessible	2.3.1	Work with key stakeholders to address community safety issues	2.3.1.1	Liaise with key stakeholders and implement community safety programs eg police	2.3.1.1.1	Work in partnership with Police to deliver community safety education campaigns on issues of community concern	People, Place and Civic Services	
2.3	places	2.3.2	Plan and deliver strategies to improve community safety in Strathfield LGA	2.3.2.1	Plan and deliver community safety strategies and actions	2.3.2.1.1	Implement actions prioritised from the Strathfield Community Safety Plan including Safety Audits	People, Place and Civic Services	

Stra	thfield 2030 Goals	Strathf	field 2030 Strategies	Deliver	y Program 2018-2022	Operational Plan 2021-2022 Actions		Responsibility
						2.3.2.2.1	Maintain and implement CCTV programs in town centres and key locations and support community safety programs	People, Place and Civic Services Corporate Services
		2.3.2	Plan and deliver strategies to improve community safety in	2.3.2.2	Maintain safe public areas in Strathfield	2.3.2.2.2	Review street and park lighting and action changes as required	Planning, Environment & Urban Services
2.3	Safe and accessible	2.3.2	Strathfield LGA		,	2.3.2.2.3	Manage effective tree pruning programs in streets and public areas	People, Place and Civic Services
2.3	places				2.3.2.2.4	Respond and address anti-social behaviours, graffiti, vandalism and illegal waste dumping and support community safety initiatives. Continue the night patrols introduced in 2020	Planning, Environment & Urban Services People, Place and Civic Services	
		2.3.3	Prepare plans and provide resourcing for emergencies and natural disasters	2.3.3.1	Prepare plans and support local emergency management	2.3.3.1.1	Participate and work in partnerships to implement local emergency management plans, educate community and respond to emergencies	Planning, Environment & Urban Services

## Civic Pride & Place Management Theme

The community strategic plan, *Strathfield 2030*, was developed from extensive consultation with the Strathfield community and reviews of plans and strategies. The broad theme of Civic Pride and Place Management is divided up into two key goals: Engaging and Activated Public Places and Creative and Cultural Community.

These goals are concerned with revitalising town and village centres, improving Strathfield's public domains, embracing cultural and learning, maintaining the image of Strathfield and celebrating and promoting Strathfield as a place and community, thereby promoting civic pride.

The key goals that are seen as important are as follows:

#### Goal 3.1 - Engaging and activated public places

Revitalise Town and Village centres, develop and implement place promotion strategies and support productive and well managed local businesses

#### Goal 3.2 - Creative and cultural community

Facilitate and support cultural and learning programs and activities and promote and deliver events that connect community and build social cohesion

Strat	hfield 2030 Goals	Strath	field 2030 Strategies	Delive	ry Program 2018-2022	Operatio	nal Plan 2021-2022 Actions	Responsibility
					Plan and implement strategies and	3.1.1.1	Centres Strategy developed 2021 and monitor plans for upgrading Strathfield Town Centre and integrating transport services	Planning, Environment &
		3.1.1	Revitalise Town and Village Centres	3.1.1.1		3.1.1.1.2	Dedicate resources to and promote cleanliness and safety in town and village centres in the Strathfield LGA	Urban Services
			3.1.1.1.3	Manage and monitor footpath trading, leases and promote alfresco dining in town centres				
						3.1.2.1.1	Implement programs that promote Strathfield LGA	
3.1	Engaging and activated public places	3.1.2	Develop and implement place promotion strategies	3.1.2.1	Develop and manage Strathfield place promotion	3.1.2.1.2	Review and upgrade gateway and directional signage in key sites and town centre locations. Investigate integration of electronic signage to promote events and provide timely information.	Office of CEO
					3.1.2.1.3	Provide festive decorations at Strathfield Council Chambers, retail precincts and selected residential streets during Christmas/New Year season		
		3.1.3	Support productive and well	3.1.3.1	Implement programs to educate, improve and monitor business regulation compliance	3.1.3.1.1	Implement inspections of food businesses and achieve 80% of 3 stars and above Food Safety 'Scores on Doors' program	Planning, Environment &
			3.1.3.1 managed local businesses 3.1.3.1			3.1.3.1.2	Conduct Business Compliance, Environmental Audit and Monitoring Program	Urban Services

Strat	hfield 2030 Goals	Strath	field 2030 Strategies	Delive	y Program 2018-2022	Operational Plan 2021-2022 Actions		Responsibility	
				3.2.1.1	Promote and provide library and information services to meet community	3.2.1.1.1	Design and deliver programs that facilitate and promote learning, literacy and technology across all ages and groups including children, youth, adults, disabilities, seniors and cultural and linguistic diversity	People, Place and Civic Services	
3.2	Creative and cultural community	3.2.1	Facilitate and support cultural and learning programs and activities		and cultural needs	3.2.1.1.2	Provide information services, including loans, reference services, target group collections and digital resources		
	Community			3.2.1.2	Facilitate and deliver programs to embrace and celebrate culture	3.2.1.2.1	Coordinate and present exhibitions and programs promoting cultural, artistic, and historical information and works		
			Pr	Promote and deliver events that	3.2.2.1	Promote and facilitate events that respect and recognise civic and community achievements	3.2.2.1.1	Undertake recognition and celebrate civic and community achievements	
		connect community and build social cohesion	3.2.2.2	Facilitate events to connect and strengthen the community	3.2.2.2.1	Design, facilitate and promote events that provide a range of opportunities for community participation	Office of CEO		



## Liveable Neighbourhoods Theme

The community strategic plan, Strathfield 2030, was developed from extensive consultation with the Strathfield community and reviews of plans and strategies. The broad theme of Liveable Neighbourhoods is divided up into three goals: quality, liveable and sustainable urban design and development, clean, attractive and well maintained neighbourhoods and thriving and resilient environments. The major goals that support Liveable Neighbourhoods are:

#### Goal 4.1 - Quality, liveable and sustainable urban design and development

Plan and deliver urban design and development that balances growth with quality living, sustainable and aesthetic outcomes, manage effective development assessment processes and address housing affordability.

#### Goal 4.2 - Clean, attractive and well maintained neighbourhoods

Reduce waste and improve reuse and recycling, maintain and enforce clean public areas and health standards.

#### Goal 4.3 - Thriving and resilient environments

Conserve, restore and enhance Strathfield's biodiversity and ecological health and resiliency, develop environmental programs to educate and inform the community and encourage sustainability and resource efficiency.

Stra	thfield 2030 Goals	S	trathfield 2030 Strategies		Delivery Program 2018-2022		Operational Plan 2021-2022 Actions	
					Prepare, review and implement planning	4.1.1.1.1	Completion of heritage study in 2021	
		4.1.1	Plan and deliver urban design and development that balances growth with quality living, sustainable and	4.1.1.1	controls that respect local character, heritage and deliver quality liveability, aesthetics and sustainable development in the Strathfield LGA	4.1.1.2	As part of LEP review and preparation, undertake associated reviews and studies including but not limited to review of conflicts arising from zoning	
	Quality, liveable	aesthetic outcomes	4.1.1.2	Work with the NSW Planning and Greater Sydney Commission planning strategies to deliver quality design and development outcomes in Strathfield LGA	4.1.1.2.1	Finalise and implement new Local Environmental Plan (LEP) and prepare Development Control Plans (DCP)		
4.1	and sustainable urban design and development					4.1.2.1.1	Advertise and notify development proposals on Council's website and in accordance with Community Participation Plan guidelines	Planning, Environment & Urban Services
		4.1.2	Manage effective development assessment processes	4.1.2.1	Provide and monitor effective and efficient planning and development	4.1.2.1.2	Assess and determine development applications and planning proposals	
						4.1.2.1.3	Provide support for planning panels	
		4.1.3	Address housing affordability	4.1.3.1	Develop plans and make representations to improve housing affordability	4.1.3.1.1	Work with State Agencies and advocate to NSW Government for programs to support housing affordability	

Stra	thfield 2030 Goals	S	trathfield 2030 Strategies		Delivery Program 2018-2022	Op	perational Plan 2021-2022 Actions	Responsibility
						4.2.1.1.1	Provide general and green waste, recycling and on-call collection services to residential properties	
		4.2.1	Reduce waste and improve reuse and recycling	4.2.1.1	Provide effective waste management and street cleaning services	4.2.1.1.2	Prepare and implement programs in accordance with Waste Management Plan	
						4.2.1.1.3	Manage street sweeping programs	
4.2	Clean, attractive and well maintained neighbourhoods				Review and deliver public health and	4.2.2.1.1	Investigate and monitor pollution events and take action on compliance breaches of the POEO Act 1997	Planning, Environment & Urban Services
	Heighbourhoods	4.2.2	Maintain and enforce clean public	4.2.2.1	pollution control programs	4.2.2.1.2	Investigate complaints and/or breaches of permits	Urban Services
		7.2.2	areas and health standards	4.2.2.2	Implement and enforce responsible animal management program	4.2.2.2.1	Deliver responsible animal management programs	
				4.2.2.3	Maintain high standards of public domain maintenance	4.2.2.3.1	Implement public domain maintenance programs	People, Place and Civic Services

Stra	thfield 2030 Goals	S	trathfield 2030 Strategies		Delivery Program 2018-2022	Op	perational Plan 2021-2022 Actions	Responsibility
				4211	Prepare and monitor plans to improve and protect Strathfield's ecological	4.3.1.1.1	Maintain trees, review and monitor tree canopy coverage and hotspots in Strathfield LGA	People, Place and Civic Services
				4.3.1.1	habitat and aquatic systems	4.3.1.1.2	Continue restoration and/or nautralisation projects at Mason Park Wetlands, Cooks River and Cox's Creek with Sydney Water	
		4.3.1	Conserve, restore and enhance Strathfield's biodiversity and ecological health and resiliency			4.3.2.1.1	Participate in multi-council and regional partnerships to improve urban ecosystems across regional or catchment areas.	
4.3	Thriving and resilient environment			4.3.2.1	Work in partnership with key  stakeholders and community to maintain, restore and improve natural environment	4.3.2.1.2	Address rubbish dumping in Cooks River in accordance with Waste Strategy	
						4.3.2.1.3	Promote and manage National Tree Day, volunteers and Bushcare programs to align with Council's biodiversity and conservation strategies	Planning, Environment & Urban Services
		Develop environmental programs 4.3.2 to educate and inform the community	4.3.3.1	Plan and facilitate environmental community education and information programs	4.3.3.1.1	Engage with schools and general community in programs concerning environmental and stormwater education		
		4.3.3	Encourage sustainability and resource efficiency	4.3.4.1	Develop and implement energy savings and resource efficiency programs	4.3.4.1.1	Make representations to State and Federal Governments for incentivisation of waste recycling and develop and implement local resource savings and efficiency programs	

## Responsible Leadership

The community strategic plan, Strathfield 2030, was developed from extensive consultation with the Strathfield community and reviews of plans and strategies. Trust in Council's leadership and decision making and accountable Council performance is required to implement the community's vision and priorities identified by community engagement.

The goals, strategies and actions in the Responsible Leadership theme are aimed at enhancing trust in Council's decision making, effective engagement with the community in key decision making and ensuring Council is accountable in its performance which involves sound financial management, ethical conduct, integrity, openness and transparency.

The major goals that support Responsible Leadership are:

#### Goal 5.1 - Trust in Council's leadership and decision making

Promote active community engagement and make decisions based on community priorities and support integrity, transparency and accountability of decision making processes.

#### Goal 5.2 - Accountable Council performance

Undertake planning, review report and evaluate performance and progress, employ and maintain a skilled workforce to deliver quality services, promote organisational culture of safety, best practice and continuous quality improvement, maintain long-term financial sustainability of Strathfield Council and deliver efficient and effective Council services to the community.

Stra	thfield 2030 Goals	s	trathfield 2030 Strategies		Delivery Program 2018-2022	o	perational Plan 2021-2022 Actions	Responsibility
		5.1.1	Promote active community engagement and make decisions based on community priorities	5.1.1.1	Consult and engage with the community on significant plans and policies and take action on community priorities	5.1.1.1.1	Prepare and implement community engagement processes for major projects and proposals. Utilise community panel for feedback and validation. Investigate engagement tools and applications that incorporate community languages	Office of CEO
			based on community phonices		action on community priorities	5.1.1.1.2	Make representations on issues of relevance to Strathfield LGA where required	
						5.1.2.1.1	Administer Council meeting proceedings including live broadcast of meeting proceedings	
5.1	Trust in Council's leadership and decision making			5.1.2.1	Facilitate Council and Committee 1.2.1 meetings and ensure compliance with statutory and policy obligations	5.1.2.1.2	Publish and Council business paper and issue minutes within required timeframes	
	decision making		Support integrity, transparency			5.1.2.1.3	Facilitate and support Council advisory committees	Corporate Services
		5.1.2	and accountability of decision making processes			5.1.3.1.1	Undertake Councillor Induction programs post-election and manage and report on ongoing Councillor learning and development programs	
				5.1.2.1.3  Facilitate and support Council advisory committees  Undertake Councillor Induction programs post-election and manage and report on ongoing Councillor learning and development programs  Provide support to Councillors in order to perform and meet their responsibilities  Provide support to Councillors in order to perform and meet their responsibilities  Facilitate and support Council advisory committees  Undertake Councillor Induction programs post-election and manage and report on ongoing Councillor learning and development programs  Frovide timely and accurate information to Councillors and, utilise informal settings to encourage constructive participation and open discussions  Ensure s.4.21 returns are updated within				
						5.1.3.1.3	timeframes and training provided for	Office of CEO

Strathfield 2030 Goals		Strathfield 2030 Strategies		Delivery Program 2018-2022		Operational Plan 2021-2022 Actions		Responsibility
	Accountable Council performance	5.2.1	Undertake planning, reporting and evaluation performance and progress	5.2.1.1	Undertake planning, reporting and maintain an effective monitoring, review and evaluation process for Strathfield 2030	5.2.1.1.1	Prepare plans, reviews and reports as required under the Integrated Planning and Reporting framework including End of Term Report 2021 and CSP Review 2021-2022	Office of CEO
						5.2.1.1.2	Regularly survey, monitor and report on Council's performance	
		5.2.2	Employ and maintain a skilled workforce to deliver quality services	5.2.2.1	Ensure Council's workforce has skills and capacity to deliver the Community Strategic Plan.	5.2.2.1.1	Implement strategies and actions set out in the Workforce Management Strategy and Plan	
		5.2.3 Council	Promote organisational culture of safety, best practice and continuous quality improvement	5.2.3.1	Implement practices that promote safety and quality service outcomes	5.2.3.1.1	Implement Enterprise Risk, Internal Audit and business continuity plans	Corporate Services
5.2						5.2.3.1.2	Implement Work, Health and Safety programs to ensure compliance with statutory requirements	
		5.2.4 Maintain long-term financial sustainability of Strathfield Cou	Maintain long-term financial sustainability of Strathfield Council		Manage, monitor and report Council's financial sustainability	5.2.4.1.1	Prepare financial plans that achieve local government financial and assets performance benchmark	
						5.2.4.1.2	Manage Council's property and business undertakings	Office of CEO
						5.2.4.1.3	Provide accountable procurement systems in accordance with statutory requirements	Corporate Services
						5.2.4.1.4	Identify opportunities and apply for grant funding for works and projects, monitor and acquit funding agreements	Office of CEO

Strathfield 2030 Goals Strathfield 2030 Strategies		Delivery Program 2018-2022		Operational Plan 2021-2022 Actions		Responsibility		
	Accountable Council performance	5)5	Deliver efficient and effective Council services to the community	5751	Provide community focused customer 5.1 services, complaints management and access to information	5.2.5.1.1	Review and monitor customer service standards with objective of achieving above 80% in customer satisfaction feedback	Corporate Services
						5.2.5.1.2	Monitor and manage Council's complaint management processes in accordance with policy requirements.	Corporate Services Office of CEO
5.2						5.2.5.1.3	Provide access to information requests within timeframes	Office of CEO
						5.2.5.1.4	Manage Council's corporate records information in accordance with relevant legislative requirements	Corporate Services

#### Infrastructure Capital Works Program — 2021-2022

Capital Works – Civic and Urban Services	Scheduled 2021-2022	Road Re-Sheeting Program	Scheduled 2021-2022	
Upgrade Homebush Village Centre and Strathfield South retail areas	2021	Howard Street, Strathfield (Myall Crescent to Karuah Street)	April 2022	
Plan and construct new Council Depot and SES building in Arthur Street	2021-2022	Hudson Street, Homebush West	August 2021	
Strathfield		Kanoona Avenue, Homebush	March 2022	
Construction of three pedestrian bridges across Powells Creek at Lorraine, Hamilton and George Streets connecting Strathfield and City of Canada	2021-2022	Madeline Street, Greenacre (Cleveland Street to Pilcher Street)	November 2021	
Bay 'LGA's (Parramatta Road Urban Amenity Improvement Plan - PRUAIP).		Malvern Crescent, Strathfield	October 2021	
Improvements to Station Street Homebush public domain (PRUAIP)	2021-2022	Mintaro Avenue, Strathfield (from Homebush Road to Noble Avenue)	May 2022	
Improvements to Parramatta Road public domain between George St to Smallwood Ave (PRUAIP)	2021-2022 Morgan Place, Strathfield South		May 2022	
Finalisation of Hudson Park Kiosk and amenities facility	2021	Myrna Road, Strathfield (Ada Avenue to Newton Road)	December 2021 November 2021	
Complete building and fitout of new Strathfield Park Amenities and Kiosk	2021	Noble Avenue, Strathfield (High Street to Amaroo Avenue)		
Plan and progress Hudson Park projects including fragrance garden, courts		Parsons Avenue, Strathfield (Woodward Avenue to Albyn Road)	November 2021	
and golf driving range redevelopment (conditional on grant funding)	2021-2022	Potts Street, Flemington	July 2021	
		Powell Street, Homebush (from Park Road to Underwood Road)	July 2021	
Road Re-Sheeting Program	Scheduled	Simone Crescent, Strathfield	May 2022	
	2021-2022	Simone Crescent, Strathfield	March 2021	
Ada Avenue, Strathfield (from Myrna Road to Bareena Street)	August 2021	Smallwood Avenue, Homebush	June 2022	
Ada Avenue, Strathfield (from Wallis Ave to Firth Avenue)	August 2021	The Causeway, Strathfield South	July 2021	
Ada Avenue, Strathfield (Wilson Street to Myee Avenue)	August 2021	Torrington Road, Strathfield (The Boulevarde to Nicole Parade)	February 2022	
Albyn Road, Strathfield (The Boulevarde to Cotswold Road)	Aug 2021	Vernon Street, Strathfield (from Alviston Street to Redmyre Road)	August 2021	
Anselm Street, Strathfield South (from Bede Street to Mooney Street)	November 2021 Verona Street, Strathfield (from Richard Road to end)		August 2021	
Bellfrog Street, Greenacre	November 2021		1	
Boden Avenue, Strathfield (from Newton Road to Ada Avenue)	December 2021			
Burlington Road, Homebush (from Rochester Street to Meredith Street)	August 2021		بينين	
Cotswold Avenue, Strathfield (Llandilo Avenue to Fairholm Street)	October 2021	Drainage	Scheduled 2021-2022	
Dickson Street, Strathfield	ТВА	Cour Dood Church fold in forms of 40 Cours and	March 2022	
Gould Street, Strathfield South (Heavy patching)	August 2021	Cave Road, Strathfield in front of 40 Cave road August 2021		
Gregory Street, Strathfield South (from St Annes Square to end)	April 2022			

Kerb and Gutter	Scheduled 2021-2022	Kerb and Gutter	Scheduled 2021-2022	
Ada Avenue, Strathfield (from Myrna Road to Bareena Street)	August 2021	The Causeway, Strathfield South	July 2021	
Ada Avenue, Strathfield (from Wallis Ave to Firth Avenue)	August 2021	Torrington Road, Strathfield (The Boulevarde to Nicole Parade)	February 2022	
Ada Avenue, Strathfield (Wilson Street to Myee Avenue)	August 2021	Vernon Street, Strathfield (from Alviston Street to Redmyre Road)	August 2021	
Albyn Road, Strathfield (The Boulevarde to Cotswold Road)	Aug 2021	Verona Street, Strathfield (from Richard Road to end)	August 2021	
Anselm Street, Strathfield South (from Bede Street to Mooney Street)	November 2021		•	
Bellfrog Street, Greenacre	November 2021	Footpath program	Scheduled	
Boden Avenue, Strathfield (from Newton Road to Ada Avenue)	December 2021	rootpath program	2021-2022	
Burlington Road, Homebush (from Rochester Street to Meredith Street)	August 2021	Amaroo Avenue, Strathfield – Liverpool Road to Mintaro Avenue	March 2022	
Cotswold Avenue, Strathfield (Llandilo Avenue to Fairholm Street)	October 2021	Anselm Street, Strathfield South – From Mooney Street to Bede Street	September 2021	
Dickson Street, Strathfield	TBA	(2020-21 carryover)  Barker Road. Strathfield – From Marion Street to Pemberton Street	May 2022	
Gould Street, Strathfield South (Heavy patching)	August 2021		May 2022	
Gregory Street, Strathfield South (from St 'Anne's Square to end)	April 2022	Bates Street, Strathfield - From Badgery Avenue to The Crescent (2020-21 carryover)	September 2021	
Howard Street, Strathfield (Myall Crescent to Karuah Street)	April 2022	Courallie Avenue, Homebush West – From Mandemar Avenue to Telopea	December 2021	
Hudson Street, Homebush West	August 2021	Avenue (2020-21 carryover)		
Kanoona Avenue, Homebush	March 2022	Edward Street, Strathfield South – From Dean Street to Liverpool Road	December 2021	
Madeline Street, Greenacre (Cleveland Street to Pilcher Street)	November 2021	(2020-21 carryover)		
Malvern Crescent, Strathfield	October 2021	Elliott Street, Belfield – Clareville Close to The end	December 2021	
Mintaro Avenue, Strathfield (from Homebush Road to Noble Avenue)	May 2022	Elwin Street, Strathfield – From Florence Street to Chalmers Road	May 2022	
Morgan Place, Strathfield South	May 2022	Flemington Road, Homebush West – From Parramatta Road to Park Road (2020-21 carryover)	December 2021	
Myrna Road, Strathfield ( Ada Avenue to Newton Road)	December 2021	Hillcrest Avenue, Strathfield South – From Dean Street to Hill Street	September 2021	
Noble Avenue, Strathfield (High Street to Amaroo Avenue)	November 2021	Holmwood Avenue, Strathfield South – From Dean Street to Liverpool	May 2022	
Parsons Avenue, Strathfield (Woodward Avenue to Albyn Road)	November 2021	Road	1VIay 2022	
Potts Street, Flemington	July 2021	Homebush Road, Strathfield – From High Street to Long Mintaro Avenue	March 2022	
Powell Street, Homebush (from Park Road to Underwood Road)	July 2021	Mackenzie Street, Strathfield – From Badgery Avenue to The Crescent	March 2022	
Simone Crescent, Strathfield	May 2022	Mooney Street, Strathfield South – From Therry Street East to End (2020-	September 2021	
Simone Crescent, Strathfield	March 2021	21 carryover)		
Smallwood Avenue, Homebush	June 2022	Pemberton Street – From Barker to Karuah Street	March 2022	

Footpath program	Scheduled 2021-2022
Rickard Road, Strathfield – From Belleverde Avenue to High Street	September 2021
Water Street, Strathfield South – From Sunlea Crescent to Excelsior Avenue	December 2021
William Street, Strathfield South – From Water Street to The end	December 2021



## **Section 3: Resourcing the Delivery Program 2021-2022**

#### 2021-2022 Budget

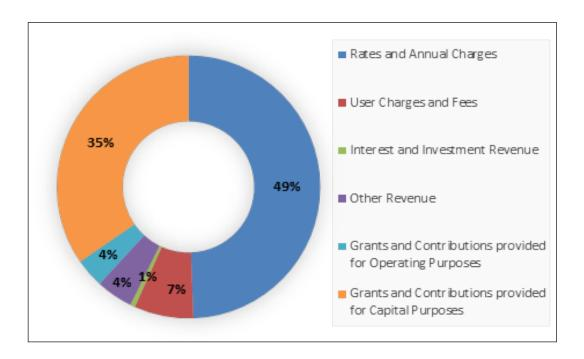
#### Income

The 2021-2022 draft Cash Operating and Capital expenditures totals \$89.8 million, and includes capital expenditure spending of \$15.4 million. With total operating and capital income of \$89.8 million, the anticipated results is a balanced cash budget.

The Resource Strategy provides for a 2.0% general rate increase permitted by the NSW Government and set by the Independent Pricing and Regulatory Tribunal (IPART).

Overall rates and annual charges are estimated at \$33.1 million. This represents 49.0% of Council's total projected income. User fees and charges and other revenue are \$4.9 million and \$29.0 million respectively.

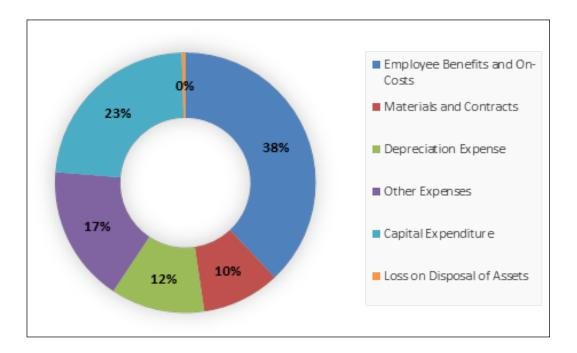
INCOME	\$'000
Rates and Annual Charges	33,097
User Charges and Fees	4,879
Interest and Investment Revenue	389
Other Revenue	3,032
Grants and Contributions provided for Operating Purposes	2,389
Grants and Contributions provided for Capital Purposes	23,197
Proceed from Disposal of Assets	715
Transfers from Reserve	22,083
TOTAL	89,781
TOTAL Excluding Transfers from Reserve & Proceeds	66,983



#### **Expenses**

Council's total operating and capital expenditure is estimated at \$89.8 million, providing Council with a balanced budget. The chart shows the allocation of Council expenditure.

EXPENSES	\$'000
Employee Benefits and On-Costs	25,199
Materials and Contracts	6,432
Depreciation Expense	7,742
Other Expenses	11,262
Capital Expenditure	15,422
Loss on Disposal of Assets	300
Transfers to Reserve	23,424
TOTAL	89,781
Total Excluding Transfers to Reserves only	66,357



### **Capital Works**

Council will continue to invest in asset renewal to improve the overall condition of Council's assets, in order to reduce ongoing operational costs associated with asset repair and maintenance. Council has budgeted capital projects totaling \$15.4 million.

#### 2021-2022 CAPITAL WORKS

Description	Amount \$'000	Funding Type	New/ Renewal	Assets Type
Roads				
Road Kerb & Gutter	365	S94 Reserves	Renewal	Roads
Roads LATM Infrastructure	460	S94 Reserves	Renewal	Roads
Road Re sheeting & Resealing	1,360	S94 Reserves, Grant & Operating Revenue	Renewal	Roads
Total Road Works	2,185			
Other Infrastructure				
Greater Sydney Commission funded works	5,547	Grant Funded	Renewal	Other Infrastructure
Total Other Infrastructure Works	5,547			
Footpath				
General Footpath Program	600	Operating Revenue	Renewal	Footpath
Total Footpath Works	600			
Building				
Administration Building, Town Hall & Depot	390	Operating Revenue	Renewal	Building
Other Buildings	135	Operating Revenue	Renewal	Building
Total Building Works	525			
Community Facilities				
Community Safety	10	Technology Reserve	New	Plant & Equipment
Total Community Facilities	10			
Open Space Assets and Land Improvements				
Parks, Sport fields & Reserves Upgrades	4,750	Grant Funded	Renewal	Open Space
Bush Regeneration	60	Operating Revenue	Renewal	Land Improvement
Total Park Asset Works	4,810			

#### 2021-22 CAPITAL WORKS

Description	Amount \$'000	Funding Type	New/ Renewal	Assets Type	
Stormwater Drainage		'			
Stormwater Drainage	400	Stormwater Levy	Renewal	Stormwater Drainage	
Total Stormwater Drainage Works	400				
Other					
nformation & Technology Hardware & Software	125	Operating Revenue	Renewal	Plant & Equipment	
Plant & Equipment	1,100	Plant Reserve	Renewal	Plant & Equipment	
Library Books	120	Operating Revenue	New	Books	
Total Other	1,345				
Total 2021-2022 Capex	15,422				

## 2021-2022 Capital Works Budget Summary

#### 2021-2022 CAPITAL WORKS BUDGET SUMMARY

SERVICE	2021-2022	2021-22 (\$)	2022-23 (\$)	2023-24 (\$)
Office Equipment				
Information & Technology	125,000	71,800	73,600	75,400
Planning & Strategy				
Building Facilities	535,000	2,200,000	7,181,569	200,000
Library	120,000	123,000	126,100	129,300
Parks & Reserves	60,000			
Sports Fields /Golf Course				
Other Open Space & Recreational Facilities	4,750,000	20,500,000	20,500,000	
Community Safety				
Plant & Equipment	1,100,000	1,127,600	1,153,800	1,184,700
Roads LATM Infrastructure	460,000	300,000	300,000	300,000
Road Resheeting & Resealing	1,360,000	2,200,000	2,200,000	2,200,000
Roads Kerb & Gutter and Other Road Assets	365,000	302,400	309,900	317,700
Other Equipment				
Other Infrastructure	5,547,000			
Villages Upgrades				
Footpath	600,000	500,000	500,000	500,000
Stormwater Drainage	400,000	300,000	300,000	300,000
Household Garbage				
GRAND TOTAL	15,422,000	27,624,800	32,644,969	5,207,100
Less: non infrastructure items	6,690,000	24,022,400	29,035,069	1,589,400
Net Infrastructure Expenditure	8,732,000	3,602,400	3,609,900	3,617,700



## Program Income and Expenditure Summary

	Income	2021/2022	2022/2023	2023/2024	2024/2025
1	Social	3,105,485	3,205,935	3,284,230	3,364,245
2	Economic	17,125,913	10,131,044	10,520,920	10,731,895
3	Environment	15,332,572	15,630,141	16,028,740	16,424,455
4	Governance	54,217,329	76,064,612	82,598,645	58,139,338
	Total Income	89,781,299	105,031,732	112,432,535	88,659,933
	Expenditure				
1	Social	10,912,311	11,242,810	11,796,452	12,848,867
2	Economic	6,824,816	9,430,547	7,412,254	7,617,709
3	Environment	18,522,487	17,330,882	19,847,209	21,315,678
4	Governance	21,604,054	22,105,093	22,791,251	23,375,979
	Total Expenditure	57,863,667	60,109,332	61,847,166	65,158,233
	Capital Expenditure				
1	Social	320,000	323,000	326,100	329,300
2	Economic	10,945,704	5,323,630	5,376,705	5,431,155
3	Environment	845,429	866,560	862,560	857,620
4	Governance	19,806,499	38,409,210	44,020,004	16,883,625
	Total Capital Expenditure	31,917,632	44,922,400	50,585,369	23,501,700
	Net Costs	0	0	0	0

## Program Income and Expenditure - By Budget Program

		2020/2021	2021/2022	2022/2023	2023/2024	2024/2025
Program Names	Budget Program No.	Adopted Budget \$	Draft Budget \$	Estimated Budget \$	Estimated Budget \$	Estimated Budget \$
INCOME	,		,	,	·	
Corporate Services & Governance	1.0	(1,488,070)	(1,816,200)	(1,593,600)	(1,633,500)	(1,673,300)
Planning & Strategy	2.0	(315,000)	(350,000)	(358,850)	(367,800)	(376,900)
Human Services & Facilities	4.0	(3,600)	(1,800)	(1,800)	(1,800)	(1,800)
Recreation & Culture	5.0	(1,873,068)	(2,076,600)	(2,127,300)	(2,180,300)	(3,841,661)
Environmental Services	6.0	(3,516,100)	(3,104,800)	(3,230,200)	(3,307,400)	(3,386,200)
Urban & Infrastructural Services	8.0	(10,313,384)	(6,952,000)	(7,194,000)	(7,370,200)	(7,550,700)
Environmental & Community Amenities	9.0	(12,841,577)	(13,734,301)	(14,077,700)	(14,429,700)	(14,790,300)
General Purpose Revenues	10.0	(26,651,297)	(26,471,229)	(29,342,496)	(30,334,312)	(31,152,072)
Appropriations for Future Expenditure	11.0		-	-	-	
Total Income		(57,002,096)	(54,506,930)	(57,925,946)	(59,625,012)	(62,772,933)
CAPITAL INCOME						
Corporate Services & Governance	1.0	(1,900,000)	-	(22,500,000)	(27,481,569)	-
Planning & Strategy	2.0	(220,000)	(4,800,000)	-	-	-
Human Services & Facilities	4.0	(200,000)	-	-	-	-
Recreation & Culture	5.0	(109,000)	-	-	-	-
Environmental Services	6.0	-	-	-	-	-
Urban & Infrastructural Services	8.0	(4,213,028)	(9,306,704)	(2,439,400)	(2,659,100)	(2,679,200)
Environmental & Community Amenities	9.0	(314,000)	(185,800)	(181,700)	(177,500)	(177,500)
General Purpose Revenues	10.0	(20,978,000)	(20,981,865)	(21,984,686)	(22,489,354)	(23,030,300)
Appropriations for Future Expenditure	11.0					-
Total Capital Income		(27,934,028)	(35,274,369)	(47,105,786)	(52,807,523)	(25,887,000)

		2020/2021	2021/2022	2022/2023	2023/2024	2024/2025
Program Names	Budget Program No.	Adopted Budget \$	Draft Budget \$	Estimated Budget \$	Estimated Budget \$	Estimated Budget \$
EXPENDITURE						
Corporate Services & Governance	1.0	17,474,980	18,287,059	18,695,286	19,262,054	19,742,900
Planning & Strategy	2.0	1,793,723	1,669,979	1,721,450	1,774,500	1,829,500
Human Services & Facilities	4.0	2,038,741	1,936,602	2,101,100	2,161,900	2,224,700
Recreation & Culture	5.0	7,437,469	8,140,499	8,732,096	8,973,912	10,845,433
Environmental Services	6.0	6,673,726	6,842,659	7,058,000	7,281,000	7,512,200
Urban & Infrastructural Services	8.0	6,028,114	6,162,761	6,484,400	6,672,700	6,867,100
Environmental & Community Amenities	9.0	14,448,661	14,824,109	15,317,000	15,721,100	16,136,400
General Purpose Revenues	10.0	-	-	-	-	-
Appropriations for Future Expenditure	11.0	-	-	-	-	-
Total Expenditure		55,895,414	57,863,667	60,109,332	61,847,166	65,158,233
CAPITAL EXPENDITURE						
Corporate Services & Governance	1.0	2,825,000	1,325,000	22,571,800	27,555,169	75,400
Planning & Strategy	2.0	205,000	4,750,000	-	-	-
Human Services & Facilities	4.0	571,000	190,000	200,000	200,000	200,000
Recreation & Culture	5.0	265,280	190,000	123,000	126,100	129,300
Environmental Services	6.0	25,000	-	-	-	-
Urban & Infrastructural Services	8.0	9,707,000	10,591,704	5,630,600	5,692,600	5,756,200
Environmental & Community Amenities	9.0	308,049	777,429	668,500	658,300	647,000
General Purpose Revenues	10.0	-	-	-	-	-
Appropriations for Future Expenditure	11.0	15,134,381	15,093,499	15,728,500	16,353,200	16,693,800
Total Capital Expenditure		29,040,710	32,917,632	44,922,400	50,585,369	23,501,700

#### Revenue Policy 2021-2022

Council's Revenue Policy identifies the proposed revenue from each of the following sources of funding:

- Rate
- Domestic waste annual charge
- Fees and charges
- Private works
- Borrowings

The total income that can be raised from levying rates on property is capped by the NSW State Government through the Independent Pricing & Regulatory Tribunal (IPART), which has determined that NSW Councils may increase general income from rates by a maximum of 2.0% in 2021-2022.

Council may apply to IPART for a special rate variation above the rate peg limit, subject to certain criteria.

#### Ordinary Rate - Ad Valorem/Base Rate

Strathfield Council proposes for 2021-2022 to make and levy an ordinary rate for that year pursuant to Sections 494 and 543 of the *Local Government Act 1993* such rate to comprise:

- An ordinary residential rate to be named 'Residential Ordinary Rate'.
- A base amount per each separate residential parcel of land to be named 'Residential Base Amount'
- An ordinary business rate to be named 'Business Ordinary Rate'.
- A base amount per each separate parcel of land to be named 'Business Base Amount'.
- The rate to be made and levied under the Local Government Act 1993 shall consist of:
  - An ad valorem amount pursuant to Section 497; and
  - A base amount of the rate levied in respect of each separate parcel pursuant to Section 548.

Council proposes to make and levy the following rates for 2021-2022:

- A Residential Ordinary Rate of 0.063545 cents in the dollar on the value of all rateable land that
  falls within the 'residential' category of Strathfield Council and subject to a base rate of \$419.00 in
  respect of each separate parcel of rateable land; and
- A Business Ordinary Rate of 0.233291 cents in the dollar on the value of all rateable land that
  falls within the 'business' category of Strathfield Council and subject to a base rate of \$470.00 in
  respect of each separate parcel of rateable land.

The above rates in the dollar include the Rate Pegging Limit of 2.0% as set by IPART.

IPART rate calculations are based on land valuations with a base date of 1 July 2019, provided by the Valuer General. Interest is charged on all overdue rates and annual charges in accordance with section 566(3) of the *Local Government Act*.

Interest is to be charged on overdue rates and domestic waste management charges in accordance with s.566 (3) of the Act. The maximum interest rate is set by the Minister for Local Government and will be charged at a rate of 6.0% per annum and calculated on a daily basis for the 2021-2022 financial year.

Land Value	Type of Rate	No		\$	%
10,893,287,136	Residential	16,521	,		
	Base amount		419.00	6,922,299	50.00
	Cents in dollar		0.063545	6,922,140	50.00
			TOTAL	13,844,439	100%
2,218,796,173	Business	1,223			
	Base amount		470.00	574,810	10.00
	Cents in dollar		0.233291	5,176,252	90.00
			TOTAL	5,751,062	100%
	TOTAL	17,744		19,595,501	

#### Rate and Charges Reductions for Eligible Pensioners

Council provides for rate reductions to eligible pensioners who are holders of a Pensioner Concession Card, up to a maximum of \$250.00. Council resolved (minute 132/13) that eligible pensioners and Commonwealth Seniors Health Care Card Holders be exempted from the Stormwater Management Service Charge.

#### **Rate Instalments**

Rate Installments will be due on the following dates:

- First rate instalment due on 31 August 2021
- Second rate instalment due on 30 November 2021
- Third rate instalment due on 28 February 2022
- Fourth rate instalment due on 31 May 2022

### Carrying out work on Private Land

Under the provisions of s.67(1) of the *Local Government Act 1993*, Council may, by agreement with the owner or occupier of any private land, carry out on the land any kind of work that may be lawfully carried out on the land.

Any work carried out in this regard will be done on a full cost recovery (user pays) basis including design, supervision and staff overheads.

Council may, on request or by agreement with the owner or occupier of land, or pursuant to an order or notice issued under *the Local Government Act 1993* or other relevant legislation, carry out any kind of work on the land which may lawfully be carried out on that land.

The types of works are, but not limited to, the following:

- Road construction
- Kerbing and guttering
- Paving
- Fencing
- Landscaping
- Land clearing and fire hazard reduction or removal
- Demolition and excavation
- Building inspection
- Trade waste
- Giving effect to, or compliance with, an order issued pursuant to Section 124 of the Local Government Act 1993. The amounts or rates to be charged, together with applicable GST, shall be the actual cost to Council, plus on-costs and subject to resolution of Council.

### **Domestic Waste Management Charges**

The full cost of providing a domestic waste management service, including general garbage, recycling, and household clean up must be met from specific fees and charges payable by owners of rateable properties. The domestic waste management service charge includes the full cost of administration, service provision, State Government levies and tipping fees.

Section 496 of the Local Government Act 1993 provides that:

- A council must make and levy an annual charge for the provision of domestic waste management services for each parcel of rateable land for which the service is available.
- A council may make an annual charge for the provision of a domestic waste management service for a parcel of land that is exempt from rating if:
  - (a) the service is available for that land, and
  - (b) the owner of that land requests or agrees to the provision of the service to that land, and

(c) the amount of the annual charge is limited to recovering the cost of providing the service to that land.

Section 502 of the Act provides that a charge may also be made for the actual use of the service, in addition to the availability charge stipulated under Section 496. As per Section 504, councils cannot apply income from an ordinary rate towards the cost of providing a domestic waste management service, and income obtained from domestic waste charges must be calculated so they do not exceed the cost to council of providing those services.

Council faces a number of challenges both economic and environmental, in providing these services.

The Local Government Act 1993 requires Council to recover the full cost of providing the Domestic Waste Management Service. This resulted in a proposed charge of \$770 for 2021-2022.

#### 2021-2022 Domestic Waste Management Service Charges

Service	Cost (\$)
Minimum service	770
Additional service - 120L Garbage	770
Additional service - 240L Garden vegetation	Free
Additional service - 240L Recycling	Free

### **Stormwater Management Service Charge**

Council has established a Stormwater Management Service Charge to ratepayers used to fund capital and recurrent costs associated with stormwater management programs.

The Stormwater Management Service Charge is made in accordance with legislation allowing Councils to charge a Stormwater Management Services Charge (Local Government Amendment (Stormwater) Act 2005 and amendments to the Local Government (General) Regulation 2005).

The purpose of the charge is to allow Council the option to raise additional revenue to cover some or all of the costs of providing new or additional stormwater management services within a catchment, suburb or local government area. The charge provides a reliable revenue source for stormwater works in regard to publicly notified programs set out in the Operational Plan.

All funding collected must be applied to stormwater management projects, which can include:

- Mainstream flood mitigation works
- Local drainage and overland flow path upgrades
- Urban drainage renewal
- Water quality infrastructure
- Stormwater maintenance
- Studies or investigations to identify appropriate works
- Enhanced pipe drainage maintenance

Opportunities for grant funding will continue to be sought to supplement existing available funding and existing service levels from general revenue will be maintained.

The maximum amount of a stormwater charge that Council proposes to charge is \$25.00 for a single residential property. A pro-rata charge will apply to commercial land or strata units capped at \$25.00 per 350m<sup>2</sup>.

The charge will be used to recover the cost of providing new or additional stormwater management services to eligible land. The following charges are to be made for 2021/2022

Land categorised as residential:	\$25.00	For a single residential dwelling
Residential strata lots	\$12.50	For each strata unit
Residential flats, community title, tenants-in-common residential units	\$12.50	For each flat/unit
Land categorised as Business	\$25.00	Plus an additional \$25.00 for each 350 square metres or part of 350 square metres by which the area of the parcel of land exceeds 350 square metres up to a maximum charge of \$200.00
Business Strata Lots, Business Company Title	\$5.00	Minimum \$5 or the relevant portion of the maximum annual charge that would apply to the strata scheme if it were a parcel of land subject to the land categorised as business charge of \$200

The estimated income from the charge is approximately \$351,000 (excluding Pensioner rebates).

### **National Competition Policy**

National Competition Policy and the principles of competitive neutrality apply to Council business activities. Council is required to identify those business activities in accordance with the guidelines set down by the Office of Local Government.

 ${\it Category\,1\,Businesses\,are\,those\,with\,an\,annual\,gross\,operating\,income\,greater\,than\,\$2\,million.}$ 

Based on Council's annual financial statements, the following activities have a turnover of \$2 million or more, and are therefore classified as Category 1 business activities:

#### **Domestic Waste Management**

Category 2 Businesses are those with an annual gross operating income less than \$2 million. The following activities are classified as Category 2 business activities:

• NIL

#### Pricing Policy and Principles for Council Fees and Charges

In accordance with Section 608 of the *Local Government Act 1993* and other relevant legislation, Council charges and recovers approved fees and charges for services it provides.

The 2021-2022 Fees and Charges Schedule is issued as an attachment to this plan.

The fees and charges are generally intended to be imposed on the following services provided by Strathfield Council under the *Local Government Act* or any other Act or regulations. This can include:

- supply of a product, service or commodity
- giving information
- providing a service in connection with the exercise of the council's regulatory functions, including receiving an application for approval, granting an approval, making an inspection and issuing a certificate
- inspection of premises associated with commercial activity or building approval or compliance
- allowing admission to any building or enclosure
- possession, occupation or enjoyment of a rail, pipe, wire, pole, cable, tunnel or structure laid, erected, suspended, constructed or placed on, under or over a public place (s.611 Local Government Act)
- allowing use or benefit from Council's assets and facilities etc
- fees for business activities (s.610A Local Government Act)

In cases where the amount of fees and charges for service is determined under another Act or regulatory bodies, Council will apply the amount determined under the other Act or Regulation such as *Environmental Planning and Assessment Act 1979* and *Companion Animals Act 2008* 

In determining the amount of fees and charges, Strathfield Council shall consider the following factors:

- the cost of providing the service
- the importance or benefit of the service to the community
- prices fixed by the relevant industry bodies
- any factors specified in the Local Government regulations

In accordance with the Section 610D of the *Local Government Act 1993*, Council charges a higher fee or an additional fee for an expedited serviced provided, for example, in case of urgency. In accordance with Section 610E of the *Local Government Act 1993*, Council may provide for reductions in the cost of use of Council facilities in accordance with Council policy.

All of Council's fees and charges not subject to statutory controls are reviewed on an annual basis prior to finalisation of Council's annual operating budget. However, in special circumstances, fees and charges can be reviewed and approved by Council in accordance with the *Local Government Act* 1993 and Regulations.

In accordance to Section 610F of the *Local Government Act 1993*, Strathfield Council will give public notice for at least 28 days of changes in fees and charges already adopted or any new fees and charges.

The predominant consideration in reviewing Council's fees and charges is recovery of the cost of providing the service.

#### **Goods and Services Tax (GST)**

The Goods and Services Tax (GST) applies to a number of goods and/or services supplied by Council. Those goods and/or services subject to GST have been identified in Council's Schedule of Fees and Charges, and in accordance with the legislation, the prices shown for those goods and/or services are the GST inclusive price.







#### **TABLE OF CONTENTS**

Development Control	194	Events & Filming	215	Civic & Urban Services	227
Development Applications	194	1. Events	215	1. Parking	227
2. Construction Certificates	199	2. Filming	215	2. Restorations	227
<ul><li>3. Complying Development Certificates</li><li>4. Building Certificates</li><li>5. Planning Certificates</li></ul>	200 201 201	Community Services Activities & Programs	<b>216</b> 216	<ul><li>3. Working Permits (including works related to DA/CDC)</li><li>4. Traffic Control</li></ul>	228 229
6. Occupation Certificates	201	Hall Hires	217	5. Inspection & Compliance	230
7. Inspection Fees	202	1. Hall Hire Application	217	6. Miscellaneous	230
8. Security Deposits	202	2. Strathfield Town Hall	217	Waste & Recycling	231
9. Tree Pruning	203	3. Bates Street Community Centre	217	Domestic Waste Management	231
10. Miscellaneous Applications	204	4. Library Meeting Rooms	218	2. Other	231
11. Other Fees	204	5. Dutton Centre	218		
Strategic Planning	207	6. Community Facilities Frequent Hire	219	Other Business Undertakings	232
Assessment of Planning Proposals	207	Library	220	New Fees and Charges	233
2. Other Fees	208	1. Library Services	220	Classifications Keys	234
Environmental Health & Compliance	210	2. Activity Services	220	Pricing Principles	234
1. Fire Safety	210	Art Gallery	220	,	
2. Environmental Health	210	Community Cardon	221		
3. Regulatory	212	Community Garden			
Corporate & Governance	213	1. Community Garden	221		
•		Parks & Reserves	222		
1. Rates & Finance Services	213	1. Sportsfield Seasonal Hire	222		
2. Business Use of Council's Footpath/Street		2. Sportsfield Casual Hire	223		
3. Access to Information	214	3. Personal Trainers	225		
4. Other	214	4. Park Access	225		
		5. Hudson Park Driving Range	226		

#### **Development Control**

#### 1. Development Applications

NOTE: All development applications involving costs of such development in excess of \$50,000 are required to pay for the planning reform ("PlanFirst") fee calculated as  $P = (\$0.64 \times E/1000) - \$5$ , to the Department of Planning, where P = amount payable, and E = estimated cost of such development.

Development involving erection of buildings (including temporary structures), the carrying out of work, demolition of a work or a building (Development Application Fees apply to Tree Removal Applications)

Name	Unit	Year 20/21 Fee (incl. GST)	Year 21/22 Fee (incl. GST) (proposed through exhibition)	GST	Pricing Principles
Up to \$5,000		\$110.00	\$110.00	N	Statutory
\$5,001 <b>–</b> \$50,000		\$170 plus additional \$3.00 for each \$1,000 or part thereof	\$170 plus additional \$3.00 for each \$1,000 or part thereof	N	Statutory
\$50,001 <b>–</b> \$250,000		\$352 plus additional \$3.64 for each \$1,000 or part thereof by which the estimated cost exceeds \$50,000	\$352 plus additional \$3.64 for each \$1,000 or part thereof by which the estimated cost exceeds \$50,000	N	Statutory
\$250,001 <b>-</b> \$500,000		\$1,160 plus an additional \$2.34 for each \$1,000 or part thereof by which the estimated cost exceeds \$250,000	\$1,160 plus an additional \$2.34 for each \$1,000 or part thereof by which the estimated cost exceeds \$250,000	N	Statutory
\$500,001 - \$1,000,000		\$1,745 plus additional \$1.64 for each \$1,000 or part thereof by which the estimated cost exceeds \$500,000	\$1,745 plus additional \$1.64 for each \$1,000 or part thereof by which the estimated cost exceeds \$500,000	N	Statutory
\$1,000,001 - \$10,000,000		\$2,615, plus additional \$1.44 for each \$1,000 or part thereof by which the estimated cost exceeds \$1,000,000	\$2,615, plus additional \$1.44 for each \$1,000 or part thereof by which the estimated cost exceeds \$1,000,000	N	Statutory
More than \$10,000,000		\$15,875 plus additional \$1.19 for each \$1,000 or part thereof by which the estimated cost exceeds \$10,000,000	\$15,875 plus additional \$1.19 for each \$1,000 or part thereof by which the estimated cost exceeds \$10,000,000	N	Statutory
Development involving the erection of a dwelling house or dwelling alterations with an per application estimated construction cost of less than \$100,000		\$455.00	\$455.00	N	Statutory
Development not involving the erection of a building (including temporary structures), per application the carrying out of a work, the subdivision of land or the demolition of work or a building (change of use, including the use of a building as a PoPE)		\$285.00	\$285.00	N	Statutory

Name	Unit	Year 20/21 Fee (incl. GST)	Year 21/22 Fee (incl. GST) (proposed through exhibition)	GST	Pricing Principles	
------	------	-------------------------------	---	-----	-----------------------	--

#### Development involving the subdivision of land

#### NOTES:

- 1. Subdivision of land includes a plan of subdivision under Section 195 of the Conveyancing Act 1919 or a strata plan of subdivision.

<ol> <li>All development applications involving costs of such development in excess of \$50,000 are required to pay for the planning where P = amount payable, and E = estimated cost of such development.</li> </ol>	reform ("PlanFirst") fee ca	lculated as P = (\$0.64 x E /1000) - \$	5, to the Department of Planning,		
Subdivision Involving Opening of a Public Road		\$665 plus \$65/ additional lot created	\$665 plus \$65/ additional lot created	N	Statutory
Subdivision Not Involving the Opening of a Public Road		\$330 plus \$53/ additional lot created	\$330 plus \$53/ additional lot created	N	Statutory
Strata Subdivision		\$330 plus \$65/ additional lot created	\$330 plus \$65/ additional lot created	N	Statutory
Subdivision Certificate Fee (Release of plan)		\$640.00	\$640.00	N	Statutory
Where no new lots are proposed, ie. simple common boundary adjustments and consolidation (non Legislative)		\$825.00	\$825.00	N	Statutory
Linen Checking Fee		\$880.00	\$880.00	N	Statutory
Resigning Subdivision Plans by Chief Executive Officer, General Manager or Authorised Officer		\$880.00	\$880.00	N	Statutory
Integrated Development					
Administration Fee		\$140.00	\$140.00	N	Statutory
Approval Fee to each approval body	per approval body	\$320.00	\$320.00	N	Statutory
Designated Development					
Designated Development Fee		\$920.00	\$920.00	N	Statutory
(\$920 plus any other DA scale fee in this schedule)				N	
Submission of Amended Plans – prior to determination of development app	olication				
Amendment Fee		50% of original fee PLUS advertising fee if readvertising is required - refer to Section 9 "Advertising Fees"	50% of original fee PLUS advertising fee if readvertising is required - refer to Section 9 "Advertising Fees"	N	Statutory

#### Modification of a Development Consent (Section 4.55) – after consent has been issued

- 1. No fee charged if agreed council error.
- 2. An additional fee for notification of the modification application may apply (refer to "Advertising Fees").

Name	Unit	Year 20/21 Fee (incl. GST)	Year 21/22 Fee (incl. GST) (proposed through exhibition)	GST	Pricing Principles
Modification under Section 4.55(1)					
Modification involving a correction of a minor error, misdescription or miscalculation under Section 4.55(1)		\$71.00	\$71.00	N	Statutory
Modification under Section 4.55(1A) (modifications of minor environmental impact)		\$645 or 50% of the original fee, whichever is the lesser amount	\$645 or 50% of the original fee, whichever is the lesser amount	N	Statutory
Modification under Section 4.55(2) or 4.56(1)					
(a) If the original development application fee was less than \$100					
Modification Fee		50% of the original fee	50% of the original fee	N	Statutory
(b) If the original development application fee was \$100 or more					
For applications not involving the erection of buildings (including temporary structures), the carrying out of a work or the demolition of work or a building (change of use, including the use of a building as a PoPE)		50% of the original fee	50% of the original fee	N	Statutory
Development involving erection of buildings (including temporary structures), the carrying out of work, demolition of work or a building with an estimated cost of construction of \$100,000 or less		\$190.00	\$190.00	N	Statutory
plus an additional amount if notice of the application is required to be given under Section 4.55(2) or 4.56(1) of the Act.		\$665.00	\$665.00	N	Statutory
(c) Any other cases other than (a) and (b) above					
Up to \$5,000		\$55.00	\$55.00	N	Statutory
\$5,001 – \$250,000		\$85 plus an additional \$1.50 for each 1,000 or part thereof	\$85 plus an additional \$1.50 for each 1,000 or part thereof	N	Statutory
\$250,001 - \$500,000		\$500 plus an additional \$0.85 for each 1,000 (or part thereof) by which the estimated cost exceeds \$250,000	\$500 plus an additional \$0.85 for each 1,000 (or part thereof) by which the estimated cost exceeds \$250,000	N	Statutory
\$500,001 - \$1,000,000		\$712 plus an additional \$0.50 for each 1,000 (or part thereof) by which the estimated cost exceeds \$500,000	\$712 plus an additional \$0.50 for each 1,000 (or part thereof) by which the estimated cost exceeds \$500,000	N	Statutory
\$1,000,001 - \$10,000,000		\$987 plus an additional \$0.40 for each 1,000 (or part thereof) by which the estimated cost exceeds \$1,000,000	\$987 plus an additional \$0.40 for each 1,000 (or part thereof) by which the estimated cost exceeds \$1,000,000	N	Statutory

Name	Unit	Year 20/21 Fee (incl. GST)	Year 21/22 Fee (incl. GST) (proposed through exhibition)	GST	Pricing Principles
Modification under Section 4.55(2) or 4.56(1) - (c) Any other cases other than (a) and (b) above [cont	inued]				
More than \$10,000,000		\$4,737 plus an additional \$0.27 for each 1,000 (or part thereof) by which the estimated cost exceeds \$10,000,000	\$4,737 plus an additional \$0.27 for each 1,000 (or part thereof) by which the estimated cost exceeds \$10,000,000	N	Statutory

#### **Review of a Development Determination (Division 8.2)**

NOTES:1. This must be determined within 6 months after the date the determination is issued.2. An additional fee for notification of the application may apply (refer to "Advertising Fees").

(a) For applications not involving erection of buildings (including temporary structures), the subdivision of land, the carrying out of work, demolition of work or a building (change of use, including the use of a building as a PoPE).

, compared to the control of th								
Review Fee	5% of Original Fee 5% of Original Fee N							
(b) Development involving erection of buildings (including temporary structures), the carrying out of work, demolition of work or a building with an estimated cost of construction of \$100,000 or less								
Review Fee		\$190.00	\$190.00	N	Statutory			

	*	*		
(c) Any other cases other than (a) and (b) above				
Up to \$5,000	\$55.00	\$55.00	N	Statutory
\$5,001 — \$250,000	\$85, plus an additional \$1.50 for each 1,000 (or part thereof) of the estimated cost	\$85, plus an additional \$1.50 for each 1,000 (or part thereof) of the estimated cost	N	Statutory
\$250,001 <b>–</b> \$500,000	\$500, plus an additional \$0.85 for each 1,000 (or part thereof) by which the estimated cost exceeds 250,000	\$500, plus an additional \$0.85 for each 1,000 (or part thereof) by which the estimated cost exceeds 250,000	N	Statutory
\$500,001 – \$1,000,000	\$712, plus an additional \$0.50 for each 1,000 (or part thereof) by which the estimated cost exceeds 500,000	\$712, plus an additional \$0.50 for each 1,000 (or part thereof) by which the estimated cost exceeds 500,000	N	Statutory
\$1,000,001 – \$10,000,000		\$987, plus an additional \$0.40 for each 1,000 (or part thereof) by which the estimated cost exceeds 1,000,000	N	Statutory

Name	Unit	Year 20/21 Fee (incl. GST)	Year 21/22 Fee (incl. GST) (proposed through exhibition)	GST	Pricing Principles
Review of a Development Determination (Division 8.2) - (c) Any other cases other than (a) and (b) above	ve [continued]				
More than \$10,000,000		\$4,737, plus an additional \$0.27 for each 1,000 (or part thereof) by which the estimated cost exceeds 10,000,000	\$4,737, plus an additional \$0.27 for each 1,000 (or part thereof) by which the estimated cost exceeds 10,000,000	N	Statutory
Advertising Fees					
(a) Advertised Development		\$1,105.00	\$1,105.00	N	Statutory
(b) Designated Development		\$2,220.00	\$2,220.00	N	Statutory
(c) Prohibited Development		\$1,105.00	\$1,105.00	N	Statutory
(d) Integrated Development		\$1,105.00	\$1,105.00	N	Statutory
(e) Development for which Consolidated DCP 2005 requires notice to be given other than (a), (b), (c) or (d) above		\$1,105.00	\$1,105.00	N	Statutory
(f) Modification of a Development Consent (Only if previously advertised or required by Consolidated DCP 2005 Part L to be notified)		\$665.00	\$665.00	N	Statutory
(g) S8.2A Review		\$620.00	\$620.00	N	Statutory
Development for the purpose of one or more advertisements					
DA Advertising Sign		\$277.00	\$277.00	N	f
Each Additional Sign		\$100.00	\$100.00	N	f
Notification Fees					
Up to \$5,000		\$300.00	\$305.00	N	b
\$5,001 – \$100,000		\$330.00	\$335.00	N	b
\$100,001 - \$500,000		\$320 plus an additional \$0.75 for each 1,000 (or part thereof) by which the estimated cost exceeds \$100,000	\$320 plus an additional \$0.80 for each 1,000 (or part thereof) by which the estimated cost exceeds \$100,000	N	b
\$500,001 – \$9,999,999		\$650 plus an additional \$0.40 for each 1,000 (or part thereof) by which the estimated cost exceeds \$500,000	\$650 plus an additional \$0.50 for each 1,000 (or part thereof) by which the estimated cost exceeds \$500,000	N	b

Name	Unit	Year 20/21 Fee (incl. GST)	Year 21/22 Fee (incl. GST) (proposed through exhibition)	GST	Pricing Principles
Notification Fees [continued]					
Greater than \$10,000,000		for each 1,000 (or part thereof)	\$4,650 plus an additional \$0.50 for each 1,000 (or part thereof) by which the estimated cost exceeds \$10,000,000	N	b

#### 2. Construction Certificates

#### NOTES

- 1. Construction Certificate fees are in addition to the required development application fee.
- 2. A discount of 10% will be given on the Construction Certificate fee but only if lodged at the same time as the development application.
- 3. The Construction Certificate application shall be accompanied by working drawings, building specifications and engineering plans (where relevant).

### **Application of a Construction Certificate**

#### Class 1 & 10 Buildings

Valued up to \$50,000		\$2,075.00	\$2,075.00	Υ	d
Valued between \$50,001 – \$500,000		\$3,075.00	\$3,075.00	Y	d
Valued between \$500,001 - \$1,000,000		\$4,075.00	\$4,075.00	Υ	d
Valued more than \$1,000,000		\$5,075.00	\$5,075.00	Y	d
Class 2 – 9 Buildings					
Valued up to \$100,000		\$3,495.00	\$3,495.00	Υ	d
Valued between \$100,001 - \$500,000		\$5,495.00	\$5,495.00	Υ	d
Valued between \$500,001 - \$1,000,000		\$6,995.00	\$6,995.00	Y	d
Valued at greater than \$1,000,000		Quote will be provided	Quote will be provided	Υ	d
Subdivision Works					
Valued up to \$100,000	per unit or lot	\$774.00	\$774.00	Υ	d
Valued between \$100,001 - \$500,000	per unit or lot	\$1,548.00	\$1,548.00	Y	d
Valued between \$500,001 - \$4,000,000	per unit or lot	\$3,096.00	\$3,096.00	Υ	d
Valued at greater than \$4,000,001		Quote will be provided	Quote will be provided	Υ	d

Name	Unit	Year 20/21 Fee (incl. GST)	Year 21/22 Fee (incl. GST) (proposed through exhibition)	GST	Pricing Principles
Construction Certificate Applications involving a Building Code of Australia	a Alternative So	lution			
Application Fee		Relevant application fee PLUS \$4,500 minimum. Additional charges may be levied to recover council's costs in more complicated assessments at the rate of \$364/hour or part thereof. Such charges will be as determined by the Deputy CEO in consultation with the applicant.		Υ	d
Modification of a Construction Certificate					
Modifications to Dwellings or Outbuildings		\$990.00	\$990.00	Υ	d
Application of a Complying Certificate  Estimated Cost  Up to \$5,000				.,	
		\$1,110.00	\$1,110.00	Y	d
\$5,000 - \$100,000		\$832 PLUS \$3.63/1,000 for the amount greater than \$5,000	\$832 PLUS \$3.63/1,000 for the amount greater than \$5,000	Y	d
\$100,000 - \$250,000		\$946 PLUS \$2.59/1,000 for the amount greater than \$100,000	\$946 PLUS \$2.59/1,000 for the amount greater than \$100,000	Υ	d
More than \$250,000		\$1,224 PLUS \$1.04/1,000 for the amount greater than \$250,000	\$1,224 PLUS \$1.04/1,000 for the amount greater than \$250,000	Y	d
Submission of Amended Plans – prior to determination of complying develo	opment certifica	te application		Υ	1
Submission Fee		50% of original application fee	50% of original application fee	Y	d
Modification/Cancellation of a Complying Certificate (Section 4.30) – after certificate	nte has been issu	ed			
Modification / Cancellation Fee		75% of original application fee	75% of original application fee	Y	d

Name	Unit	Year 20/21 Fee (incl. GST)	Year 21/22 Fee (incl. GST) (proposed through exhibition)	GST	Pricing Principles
4. Building Certificates					
Building Certificates					
Class 1 & 10 Buildings					
Application for each dwelling contained in building or in any other building on the allotment.		\$250.00	\$250.00	N	Statutory
Any Other Class of Buildings					
Up to 200 m²		\$250.00	\$250.00	N	Statutory
Between 200 m² and 2,000 m²		\$250 plus 50 cents/m <sup>2</sup> over 200 m <sup>2</sup>	\$250 plus 50 cents/m <sup>2</sup> over 200 m <sup>2</sup>	N	Statutory
Greater than 2,000 m <sup>2</sup>		\$1,165 plus 75 cents/m² over 2,000 m²	\$1,165 plus 75 cents/m <sup>2</sup> over 2,000 m <sup>2</sup>	N	Statutory
Where application relates to external wall or does not have a floor area		\$250.00	\$250.00	N	Statutory
Other Additional Inspection before issuing a building certificate if necessary per inspection		\$90.00	\$90.00	N	Statutory
Copy of Building Certificate with owner's consent		\$13.00	\$20.00	N	d
5. Planning Certificates		******	12333		_
Section 10.7(2)		\$53.00	\$53.00	N	Statutory
Section 10.7(2) & (5)		\$133.00	\$133.00	N	Statutory
Section 10.7 Certificate – Urgent Processing Fee (plus above fee)		\$153.00	\$153.00	N	Statutory
6. Occupation Certificates					
Occupation Certificate for a New Building					
Where Council nominated as the PCA, has inspected the building works during construction and an inspection package is purchased from Council		\$681.00	\$681.00	Υ	d
Where Council has not inspected the works or done the critical stage inspection		\$6,995 minimum (quotes will be provided)	\$6,995 minimum (quotes will be provided)	Υ	d
Occupation Certificates for a Change of Building Use (where no building w	orks are propos	ed)			
Up to 200 m²		\$350.00	\$350.00	Y	d
Between 200 m² and 2,000 m²		\$350.00	\$350.00	Υ	d
Greater than 2,000 m <sup>2</sup>		\$650.00	\$650.00	Υ	d

Name	Unit	Year 20/21 Fee (incl. GST)	Year 21/22 Fee (incl. GST) (proposed through exhibition)	GST	Pricing Principles
------	------	-------------------------------	---	-----	-----------------------

#### 7. Inspection Fees

- 1. Inspection fees are payable in addition to the construction certificate or complying development certificate application fee where Council has been nominated as the Principal Certifying Authority (PCA).
- 2. Council inspection packages include the cost of all necessary inspections and the issue of one Occupation Certificate for all Building Classes, except Class 1a Dwellings, or Class 10a & 10b Buildings.
- 3. There will be no refund of package fees where the applicant or builder has failed to provide Council with any or adequate notice of the need to carry out progress inspections.

#### General

Building Inspection Fees (for building categories not specifically mentioned in this table)		\$250.00	\$250.00	Υ	d
Multi-Unit Housing					
Townhouses or Villas	per unit	\$350.00	\$350.00	Y	d
Flats	per unit	\$350.00	\$350.00	Y	d
Commercial/Industrial Buildings					
New Commercial/Industrial Buildings (up to 2,000 m²)		\$850.00	\$850.00	Υ	d
New Commercial/Industrial Buildings (over 2,000 m²)		\$2,150.00	\$2,150.00	Y	d
Other					
Change of Use (no building work)	per inspection	\$350.00	\$350.00	Y	d
Re-inspection Fee (for defective work or not ready at time of inspection, fee must be paid before final clearance)		\$250.00	\$250.00	Y	d
Cancellation Fee		Sum of fee	Sum of fee	Y	d
8. Security Deposits Eastimated Cost					

#### **Damage Security Deposit**

Up to \$5,000	\$260.	00 \$265.00	N	b
\$5,001 - \$10,000	\$330.	\$330.00	N	b
\$10,001 – \$15,000	\$430.	\$430.00	N	b
\$15,001 – \$25,000	\$630.	\$630.00	N	b
\$25,001 – \$50,000	\$1,330	.00 \$1,400.00	N	b
\$50,000 – \$100,000	\$2,700	.00 \$2,700.00	N	b
\$100,001 - \$250,000	\$5,200	.00 \$5,250.00	N	b

Name	Unit	Year 20/21 Fee (incl. GST)	Year 21/22 Fee (incl. GST) (proposed through exhibition)	GST	Pricing Principles
Damage Security Deposit [continued]					,
\$250,001 – \$500,000		\$8,100.00	\$8,100.00	N	b
\$500,001 – \$1,000,000		\$12,200.00	\$12,200.00	N	b
\$1,000,001 – \$2,000,000		\$15,000.00	\$15,000.00	N	b
\$2,000,001 - \$3,000,000		\$18,000.00	\$18,000.00	N	b
\$3,000,001 – \$4,000,000		\$21,000.00	\$21,000.00	N	b
\$4,000,001 - \$5,000,000		\$24,000.00	\$24,000.00	N	b
\$5,000,001 - \$6,000,000		\$27,000.00	\$27,000.00	N	b
\$6,000,001 - \$7,000,000		\$30,000.00	\$30,000.00	N	b
\$7,000,001 and above		\$33,000.00	\$33,000.00	N	b
Tree Bonds (per tree):					
Under 5 metres high		\$3,000.00	\$3,050.00	N	b
5 metres – 10 metres high		\$10,000.00	\$10,150.00	N	b
10 metres – 15 metres high		\$20,000.00	\$20,300.00	N	b
15 metres – 20 metres high		\$30,000.00	\$30,450.00	N	b
Over 20 metres high		\$40,000.00	\$40,600.00	N	b
Significant Trees: up to 50 years old & 50 – 100 years old		\$50,000.00	\$50,750.00	N	b
Administration Fee of Bond Deposit & Bank Guarantee					
Builders Damage Deposit	per application	\$127.00	\$130.00	N	d
Tree Bond	per application	\$127.00	\$130.00	N	d
Bank Guarantee up to \$50,000 (not refundable)		\$154.00	\$160.00	N	b
9. Tree Pruning  NOTE: Tree Removal Fees refer to Section 1 Development Applications.					
Tree Pruning Application		\$133.00	\$133.00	N	b
Extension of Approved Tree Work		\$53.00	\$53.00	N	b

Name	Unit	Year 20/21 Fee (incl. GST)	Year 21/22 Fee (incl. GST) (proposed through exhibition)	GST	Pricing Principles
10. Miscellaneous Applications					
Outstanding Notices (Section 735A & 121ZP)					
NOTE: Joint fee is charged for both applications					
Section 121ZP of the EPA Act 1979		\$153.00	\$153.00	N	Statutory
(Relates to Outstanding Notices and Orders relevant to development and building activities that would be notified by Council of the Council o	under EPA Act)				
Section 735A of the LG Act 1993		\$153.00	\$153.00	N	Statutory
(Relates to Outstanding Notice, Order, direction or Demand but only to those matters issued under the LG Act.)					
Section 68 Application					
Install a manufactured home, moveable dwelling or associated structure on land		\$220.00	\$220.00	N	Statutory
Install or operate an amusement device		\$374.00	\$374.00	N	Statutory
For All Other Activities Requiring Approval under Section 68		\$220.00	\$220.00	N	Statutory
(eg. carry out water supply, sewerage connection, stormwater drainage work, install temporary structure or public activities/m	neetings on Council land & F	Roads)			
Review of a Determination of Activity Application (Section 100)		\$114.00	\$114.00	N	Statutory
Amendment of an Activity Approval (Section 106)		\$187 or 50% of original fee, whichever is greater	\$187 or 50% of original fee, whichever is greater	N	Statutory
Extension of an Activity Approval (Section 107)		50% of original fee to a maximum of \$150	50% of original fee to a maximum of \$150	N	Statutory
Section 88G Certificates					
Certificate under S88G of Conveyancing Act – no inspection		\$10.00	\$10.00	N	Statutory
Certificate under S88G of Conveyancing Act – requiring inspection		\$35.00	\$35.00	N	Statutory
11. Other Fees					
Registration Fee for Certificates Issued by External PCA					
Registration Fee for Lodgement of Certificates Issued by External PCA (CDC, CC, OC, compliance and subdivision of	ertificate)	\$36.00	\$36.00	N	Statutory
Principal Certifying Authority Signs		\$25.00	\$25.00	Υ	d
Development Application Site Notices		\$189.00	\$189.00	Υ	d
Refund of Withdrawn Applications (prior to determination)					
Where no assessment done		Refund 50% of original fee	Refund 50% of original fee	N	d

Name	Unit	Year 20/21 Fee (incl. GST)	Year 21/22 Fee (incl. GST) (proposed through exhibition)	GST	Pricing Principles
Refund of Withdrawn Application (prior to determination) [continued]					
If assessment partially done		Refund 20% of original fee	Refund 20% of original fee	N	d
Professional Services Charges					
Professional Officer Charge Rate (not referred to specifically elsewhere)	per hour	\$250.00	\$250.00	Υ	f
This fee applied to call outs for pollution outbreaks, compliance certificates, construction certificates, development application professional advise, other specialised services and those associated with related council programs.	assessments, fire safety su	urveys of buildings, written			
DA Pre-lodgement Application					
Dwelling Houses < \$1,000,000	per meeting	\$150.00	\$155.00	Υ	f
Dwelling Houses > \$1,000,000	per meeting	\$250.00	\$255.00	Y	f
Minor Commercial / Industrial	per meeting	\$300.00	\$305.00	Y	f
Multi-unit Residential, Commercial / Industrial Development	per meeting	\$900.00	\$900.00	Y	f
Refer to Review Panel					
Additional Fee – Residential Apartment Development referred to a design review panel		\$3,000.00	\$3,000.00	N	f
Additional Fee – Redevelopment referred to a design review panel		\$3,000.00	\$3,000.00	N	f
Additional Fee for referral to an independent professional expert where applications with significant impact on the built, social and natural environments		\$3,000 minimum or quotes will be provided	\$3,000 minimum or quotes will be provided	N	f
Scanning of Plans					
NOTE: Scanning Fee required when lodgement of DA Plans, Complying Development Applications and Unauthorised Works . Estimated Cost	Applications.				
\$0 - \$150,000		\$85.00	\$85.00	N	f
\$150,001 - \$300,000		\$105.00	\$105.00	N	f
\$300,000 - \$500,000		\$155.00	\$155.00	N	f
\$500,001 - \$1,000,000		\$305.00	\$305.00	N	f
\$1,000,001 or more		\$605.00	\$605.00	N	f
Stamping of Plans					
Up to 2 Plan Sets		Free	Free	N	f
Additional Set	per set	\$70.00	\$70.00	N	f

Name	Unit	Year 20/21 Fee (incl. GST)	Year 21/22 Fee (incl. GST) (proposed through exhibition)	GST	Pricing Principles
Stamping of Plans [continued]					
CD with NOD and Stamped Plans	per CD	\$30.00	\$30.00	N	f
Information Requests					
Information Request involving staff research or a written response	per hour (with owner's consent)	\$125.00	\$200.00	N	b
(minimum charge 1 hour, exact fee will be dependant upon staff time involved)					
Sale of Building Development Approvals Records					
Sale of Building and Development Approvals Records (per year)		\$1,061.00	\$1,061.00	N	f
Sale of Building and Development Approval Records (per month)		\$107.00	\$107.00	N	f

#### **Builders Indemnity Insurance**

Construction Certificates and Complying Development Certificates cannot be issued unless the applicant provides a Certificate of Insurance issued by an approved insurer under the Home Building Act 1989. Persons who wish to do building work on their own home may apply to the Department of Fair Trading for an owner-builder permit where:

(a) the cost of the work exceeds 5,000;

(b) the work relates to a single dwelling - house or dual occupancy; and

(c) the work requires development consent or is complying development.

An owner-builder who sells their dwelling within 7 years of completion of the work must take out home warranty insurance.

Works valued less than \$12,000 value, no insurance is required when carried out by a licensed builder.

#### **Long Service Levy**

For building or subdivision works that exceed a value of \$25,000, payment of the Long Service Levy to the Long Service Levy Payments Corporation is required prior to Council (or an accredited certifier) issuing the Construction or Complying Development Certificate.

Council acts as an agent for collection of this levy. The amount payable is currently fixed at 0.35% of the total cost of the work and is GST exempt.

#### **Development Contribution Plans**

Refer to Section 7.11 & 7.12 Contribution Plans.

- Direct Development Contributions Plan 2010-2030 (effective 27 September 2016)
- · Indirect Development Plan (effective 3 September 2010)
- Strathfield Value Sharing Contributions Policy

#### Other Works related to Development Control

Other works related to Development Controls, for example Road Openning Permit, Work Zone, Hoarding etc, refer to the details under "Civil & Urban Services".

### **Strategic Planning**

#### 1. Assessment of Planning Proposals

NOTES:

- 1. Minor LEP amendment planning proposal with no map change (ie no zone, FSR or height change);
- 2. Major Non Complex located outside the Parramatta Road Corridor; located outside the Planned Precinct; not Industrial zoned land;
- 3. Major Complex within the Parramatta Road Corridor and/or Planned Precinct or rezoning proposals related to industrial zoned land.

Name	Unit	Year 20/21 Fee (incl. GST)	Year 21/22 Fee (incl. GST) (proposed through exhibition)	GST	Pricing Principles
Pre-Planning Proposal Consultation (prior to the lodgement of the Planning	Proposal and m	nandatory for all applic	cations)		
Minor LEP Amendment		\$1,000.00	\$1,000.00	N	f
Major Non Complex		\$1,500.00	\$1,500.00	N	f
Major Complex		\$2,000.00	\$2,000.00	N	f

#### Stage 1 – Assessment of Planning Proposal (payable on lodgement of PP)

NOTES

- 1. Preparation of a planning report to council with recommendations, and where endorsed by Council, the submission of the Department for a Gateway Determination (including submission of additional information to the Department as a result of conditions relating to the Gateway Determination.
- 2. If the planning proposal does not proceed to Gateway, a refund of a maximum 30% of the Stage 1 fee may apply, subject to Council's discretion).

Minor LEP Amendment	\$10,000.00	\$15,000.00	N	f
Major Non Complex	\$25,000.00	\$30,000.00	N	f
Major Complex	\$40,000.00	\$50,000.00	N	f

#### **Stage 2 – Review and Finalisation**

NOTE: Preparation of report post exhibition and finalisation of the documentation to the Department.

Minor LEP Amendment	\$5,000.00	\$7,000.00	N	f
Major Non Complex	\$10,000.00	\$15,000.00	N	f
Major Complex	\$20,000.00	\$30,000.00	N	f

#### Advertisement and Notification (payable by applicant upon receipt of Gateway Determination and applicable to all application types)

Advertisement	per advertisement	\$3,000.00	\$4,000.00	N	f
Notification	per property notified	\$3.00	\$5.00	N	f
Amendments to Development Control Plan					
Request to amend a Development Control Plan – Minor		\$10,000.00	\$15,000.00	N	f
Request to amend a Development Control Plan – Major		\$20,000.00	\$30,000.00	N	f

Name	Unit	Year 20/21 Fee (incl. GST)	Year 21/22 Fee (incl. GST) (proposed through exhibition)	GST	Pricing Principles
Advertisement and Notification (payable by applicant upon receipt of Gateway Determination and applic	able to all application	[continued]			
Preparation of a new site specific Development Control Plan		Full cost recovery	Full cost recovery	N	f
Planning Agreement					
Preliminary Assessment		\$550.00	\$1,000.00	N	b
Planning Agreement Assessment – Legal Advice, Research, Heads of Agreement Negotiation and Preparation Costs		Full cost recovery	Full cost recovery	N	b
Referral Services					
External Urban Design Referral Fee – Planning Proposal and/or DA		Full cost recovery	Full cost recovery  Quotation Required	N	b
Additional Costs & Expenses  NOTE: For all LEP/DCP amendments (minor, major non-complex or major complex) any additional costs and expenses incurre peer reviews and other matters required in relation to the planning proposal are to be paid at cost.	ed by Council in undertakin	ng studies,			
Assessment of additional studies by external consultant, peer review		Full cost recovery	Full cost recovery	N	b
Public Hearing (if required)					
Public Hearing		Full cost recovery	Full cost recovery	N	b
Property & Company Search					
Title Search (including administration fee)		\$18.00	\$18.00	N	b
Plan Search (including administration fee)		\$25.00	\$25.00	N	b
Company search (including administration fee)		\$25 or full cost recovery, whichever is the greater	\$25 or full cost recovery, whichever is the greater	N	b
House Renumbering Application					
NOTE: Applications to change the street numbers of a house. Council will if it favourably considers the application issue Order This fee covers the administrative costs involved in assessing the application.	8 under Section 124 of the	e Local Government Act 1993.			
House Renumbering Application Fee		\$550.00	\$550.00	N	b
2. Other Fees					
Certified Copy of Document, Map or Plan (Section 10.8)		\$40.00	\$40.00	N	b
Strathfield Local Environment Plan		\$50.00	\$50.00	N	b
Strathfield Consolidated Development Control Plan 2005 (in folder)		\$150.00	\$150.00	N	b

Name	Unit	Year 20/21 Fee (incl. GST)	Year 21/22 Fee (incl. GST) (proposed through exhibition)	GST	Pricing Principles
2. Other Fee [continued]					
A3-Size Planning Map (Colour)		\$25.00	\$25.00	N	b
A1-Size Planning Map (Colour)		\$60.00	\$60.00	N	b
A0-Size Planning Map (Colour)		\$100.00	\$100.00	N	b
DCP - Other		\$30.00	\$30.00	N	b
Copy of Indirect and Direct Development Contributions Plan		\$30.00	\$30.00	N	b

Name	Unit	Year 20/21 Fee (incl. GST)	Year 21/22 Fee (incl. GST) (proposed through exhibition)	GST	Pricing Principles	
------	------	-------------------------------	---	-----	-----------------------	--

### **Environmental Health & Compliance**

#### 1. Fire Safety

#### **Fire Safety Inspection Fee**

Business Premises (Boarding Houses, Function Centres, Assembly Buildings, etc.)	\$295.00	\$300.00	Υ	b
Fire Safety Statement Registration				
Fire Safety Statement Registration – on time	\$127.00	\$130.00	N	d
Fire Safety Statement Registration – late lodgement – up to 1 week	\$1,000.00	\$1,000.00	N	f
Fire Safety Statement Registration – late lodgement – up to 2 weeks	\$2,000.00	\$2,000.00	N	f
Fire Safety Statement Registration – late lodgement – up to 3 weeks	\$3,000.00	\$3,000.00	N	f
Fire Safety Statement Registration – late lodgement – 4 weeks or more	\$4,000.00	\$4,000.00	N	f

#### 2. Environmental Health

#### **Food Premises**

Food Premises – Annual Administration Fee (Medium Risk & High Risk)*	per year	\$390.00	\$390.00	N	d				
*Note: Fee to be waived for businesses which have maintained a consecutive Scores on Doors 3-Star rating and above within the current financial year of inspections.									
Inspection Fee	per inspection	\$182.00	\$182.00	N	b				
School Canteens	annual admin fee including 1 inspection	\$182.00	\$182.00	N	d				
Improvement Notice under Food Act 2003		\$330.00	\$330.00	N	Statutory				
Food Shop Follow-up Re-inspection Fee	per inspection	\$120.00	\$120.00	N	d				
Mobile Food Vending Vehicles (including Sydney Markets)	registration fee including 1 inspection	\$225.00	\$225.00	N	d				
Temporary Food Stalls Registration Fee	single event	\$80.00	\$80.00	N	d				
Temporary Food Stalls Registration Fee (12 months)	multi-events	\$225.00	\$225.00	N	d				
Hairdressing/Beauty/Tattooist									
Registration		\$100.00	\$100.00	N	d				
Inspection		\$195.00	\$195.00	N	d				
Subsequent Inspection		\$130.00	\$130.00	N	d				

Name	Unit	Year 20/21 Fee (incl. GST)	Year 21/22 Fee (incl. GST) (proposed through exhibition)	GST	Pricing Principles
Boarding House					
Registration		\$200.00	\$500.00	N	d
Inspection		\$500 plus \$60 per room	\$500 plus \$100 per room	N	d
Subsequent Inspection		\$300.00	\$400.00	N	d
Cooling Towers					
Registration		\$85.00	\$85.00	N	d
Inspection (1 cooling tower)		\$205.00	\$205.00	N	d
Subsequent Inspection		\$135.00	\$135.00	N	d
Additional Cooling Tower Inspection		\$140.00	\$140.00	N	d
Water Monitoring Public Swimming Pools & Spas					
Registration		\$100.00	\$100.00	N	d
Inspection (including Water Testing)		\$260.00	\$260.00	N	d
Subsequent Inspection		\$130.00	\$130.00	N	d
Private Swimming Pools					
NSW Pool Registration Fee		\$10.00	\$10.00	N	Statutory
Inspection Fee – 1st Inspection (including Certificate of Compliance)		\$150.00	\$150.00	N	Statutory
Inspection Fee – 2nd Inspection (including Certificate of Compliance)		\$100.00	\$100.00	N	Statutory
Application for Exemption (under Section 22 of the Swimming Pools Act 1992, Clause 13 Swimming Pool Regulation 2018)		\$75.00	\$75.00	N	Statutory
Resuscitation Charts		\$20.00	\$20.00	Υ	d
Application to Install		See DA/CC fees or Complying Development fees if pool is classed as complying development	See DA/CC fees or Complying Development fees if pool is classed as complying development	N	Statutory
Environmental Compliance					
Environment Protection Notice Administration Fee (eg. clean up notice, prevention notice, compliance cost notice)		\$563.00	\$563.00	N	Statutory
Environmental Compliance Audit Inspection Fee		\$290.00	\$300.00	N	b
Environmental Compliance Audit Re-inspection		\$125.00	\$130.00	N	b
Compliance Cost Notice	per issue of an order	\$500.00	\$500.00	N	Statutory

Name	Unit	Year 20/21 Fee (incl. GST)	Year 21/22 Fee (incl. GST) (proposed through exhibition)	GST	Pricing Principles
3. Regulatory	<u>'</u>				
Management of Animals					
NOTE: When seeking a reduction in the prescribed fee, proof of circumstances must be shown.					
Desexed Animal (Dog)		\$58.00	\$60.00	N	Statutory
Non-desexed Animal (Dog)		\$210.00	\$216.00	N	Statutory
Desexed or Not Desexed - Cat (Only)		N/A	\$50.00	N	Statutory
Desexed Animal owned by Pensioner		\$25.00	\$26.00	N	Statutory
Animals owned by Registered Breeders		\$58.00	\$58.00	N	Statutory
Pound/Shelter Desexed Animal		\$29.00	\$29.00	N	Statutory
Compliance Certificate for Dangerous or Restricted Dogs		\$150.00	\$150.00	N	Statutory
Surrender of Dogs/Cats to Council (Owner must sign the prescribed form surrendering rights in the animal per dog or cat.)		\$265.00	\$265.00	N	b
Impounding of Animals					
Initial Administration Fee		\$100.00	\$100.00	N	b
Maintenance Fees for Impounded Animals	per dog/cat per day	\$45.00	\$50.00	N	b
Return of Stray Dog to Owner (When dog is microchipped and registered)		\$90.00	\$90.00	N	b
Impounding of Motor Vehicles (excluding animals)					
Impounding Motor Vehicles		\$300.00	\$300.00	N	b
Release Fee		\$200.00	\$200.00	N	Statutory
Towing Fees		\$200.00	\$200.00	N	b
Storage Fees (Daily)		\$50.00	\$50.00	N	b
Impounding of Others (excluding animals)					
Fees to Release items impounded from public places (eg. signs, shopping trolleys, etc)		\$100.00	\$100.00	N	b
Daily Storage		\$30.00	\$30.00	N	b
Contaminated Land					
Preparation of Positive Covenants	per document	\$440.00	\$440.00	N	b
Registration of Land Remediation Notice – carry out category 2 remediation works	(clause 16 – SEPP 55), per notification	\$150.00	\$150.00	N	Statutory
Information furnished from Council's records on enquiry		\$60.00	\$60.00	N	b
Copy of Site Audit Statement		\$60.00	\$60.00	N	b

Name	Unit	Year 20/21 Fee (incl. GST)	Year 21/22 Fee (incl. GST) (proposed through exhibition)	GST	Pricing Principles
Corporate & Governance					
1. Rates & Finance Services					
Rates & Property Inquiries					
Section 603 Certificate	per application	\$85.00	\$85.00	N	Statutory
Copy of Rates Notice/Instalment Notice/Ownership Letter	per copy	\$20.00	\$20.00	N	b
Statement of Rates Accounts	per property	\$30.00	\$30.00	N	b
Jrgent processing Fee (plus above fees) – S603 Certificate, Copy of Rates Notice, Instalment Notice, Ownership Letter, Statement of Account	per application	\$169.00	\$169.00	N	b
nterest on Overdue Rates		7.50%	7.50%	N	Statutory
Finance Services					
Administration Fee on Dishonoured Payment to Council  The surcharge by Bank or Australia Post to be added to the Dishonoured Admin Fee as bank fee)	per payment	\$30 plus Bank Fee	\$30 plus Bank Fee	N	b
Debtor Late Payment Fee (Non-rates)	per payment	\$55.00	\$55.00	Υ	b
Financial Information Request involving staff research or a written response greater than 1 hour	per hour	\$50.00	\$50.00	Υ	b
Credit Card Surcharge (Service Merchant Fee) where underlying fee is a taxable supply		0.7% of total transaction	0.7% of total transaction	Y	b
Credit Card Surcharge (Service Merchant Fee) where underlying fee is not a taxable supply	per payment	0.7% of total transaction	0.7% of total transaction	N	b
2. Business Use of Council's Footpath/Street					
Footpath Display					
Application Fee (non-refundable)	per application	\$100.00	\$100.00	N	f
Footpath Display Bond	per application	\$300.00	\$300.00	N	f
Annual Rental Charge	per square metre	\$90.00	\$90.00	N	f
Approvals – Transfers		\$68.00	\$68.00	N	f
Street Dining					
Application Fee (non-refundable)	per application	\$165.00	\$165.00	N	f
Annual Rental Charge – Town Centre *	per square metre	\$300.00	\$300.00	N	f
Amuai Rentai Charge – Town Centre					

Name	Unit	Year 20/21 Fee (incl. GST)	Year 21/22 Fee (incl. GST) (proposed through exhibition)	GST	Pricing Principles
Street Dining (continued)					
Street Dining Bond – Town Centre	per application	\$1,500.00	\$1,500.00	N	f
Street Dining Bond – Other Centres	per application	\$1,000.00	\$1,000.00	N	f
Marking Space on Footpath		\$105.00	\$105.00	N	f
Approvals – Transfers		\$103.00	\$103.00	N	f

#### 3. Access to Information

#### GIPA Act 2009

NOTE: An applicant is entitled to 50% reduction of Processing Charge if Council is satisfied that the applicant is suffering financial hardship and/or there is a special benefit to the public generally.

GIPA Application – Access to Information	per application	\$30.00	\$30.00	N	Statutory
GIPA Internal Review Application	per application	\$40.00	\$40.00	N	Statutory
GIPA Processing of Application by individual relating to their personal affairs (after first 20 hours of processing only)	per hour	\$30.00	\$30.00	N	Statutory
Business Papers					
All Business Paper	per year	\$991.00	\$991.00	N	f
(Business papers are also available on Council's website and Council's library.)					

#### **Printing & Copying (for public access to documents)**

Notwithstanding the following fee, where it is necessary to incur overtime for Council staff to meet urgent requests for the documents, an additional charge will apply.

A4 per copy	per sheet	\$1.00	\$1.00	N	b
A3 per copy	per sheet	\$2.00	\$2.00	N	b
A2, A1 per copy	per sheet	\$14.00	\$14.00	N	b
A0 per copy	per sheet	\$21.00	\$21.00	N	b

#### 4. Other

#### **Leases & Licences Preparation**

Leases & Licence Preparation Fee (excluding community groups)	\$595.00	\$595.00	N	b
Subpoenas Service				
Conduct Money – for one hour	\$105.00	\$105.00	N	b
Conduct Money – for subsequent hours	\$63.00	\$63.00	N	b

Name	Unit	Year 20/21 Fee (incl. GST)	Year 21/22 Fee (incl. GST) (proposed through exhibition)	GST	Pricing Principles
Events & Filming					
1. Events					
Major Festivals & Events (Attendance > 5000)					
Merchandise Stall Hire (Covered)	per duration of the event	\$235.00	\$235.00	Υ	d
Merchandise/Information Site (Uncovered)	per duration of the event	\$160.00	\$160.00	Υ	d
Corporate Stall Hire (Covered)	per duration of the event	\$620.00	\$620.00	Υ	d
Food Stall Hire (Covered)	per duration of the event	\$310.00	\$310.00	Υ	d
Food Site (Uncovered)	per duration of the event	\$170.00	\$170.00	Υ	d
Food Van Site	per duration of the event	\$310.00	\$310.00	Υ	d
Not-for-Profit Stall (Covered)	per duration of the event	\$110.00	\$110.00	Υ	d
Not-for-Profit Site (Uncovered)	per duration of the event	\$70.00	\$70.00	Υ	d
Power Connection	per duration of the event	\$80.00	\$80.00	Υ	d
Cool Room Shelf	per duration of the event	\$90.00	\$90.00	Υ	d
Temporary Food Van/Stall Inspection fee	per van/stall	\$70.00	\$70.00	Υ	d
Other Council Events and Activities (Attendance < 5000)					
Stall Hire (covered) event	per duration of the event	\$280.00	\$280.00	Υ	d
Food Site	per duration of the event	\$150.00	\$150.00	Υ	d
2. Filming  NOTE: For fees relating to traffic management or use of community facilities - refer to relevant sections.					
Application – Ultra Low in Complexity (conditions as per NSW Filming Protocol 2009)		Free	Free	N	Statutory
Application – Low in Complexity (conditions as per NSW Filming Protocol 2009)		\$150.00	\$150.00	N	Statutory
Application – Medium Impact (conditions as per NSW Filming Protocol 2009)		\$300.00	\$300.00	N	Statutory
Application – High Impact (conditions as per NSW Filming Protocol 2009)		\$500.00	\$500.00	N	Statutory
Major Revisions to a Filming Application		75% of original application fee	75% of original application fee	N	Statutory

Name	Unit	Year 20/21 Fee (incl. GST)	Year 21/22 Fee (incl. GST) (proposed through exhibition)	GST	Pricing Principles	
------	------	-------------------------------	---	-----	-----------------------	--

### **Community Services**

#### 1. Activities & Programs

All Community Service / Development Programs will aim for a minimum of 50% cost recovery.

Name	Unit	Year 20/21 Fee (incl. GST)	Year 21/22 Fee (incl. GST) (proposed through exhibition)	GST	Pricing Principles
Hall Hires					
1. Hall Hire Application					
Application Fee all Venues (non-refundable)	per application	\$60.00	\$60.00	Y	b
Administration Fee for Amending a Confirmed Booking	per application	\$47.00	\$47.00	Y	b
2. Strathfield Town Hall					
Main Hall & Supper Room					
Monday-Friday (9am to 5pm)	per hour	\$85.00	\$85.00	Υ	d
Monday-Friday (5 pm to midnight)	per hour	\$130.00	\$130.00	Υ	d
Weekend or Public Holiday (9am to 5pm)	per hour	\$112.00	\$112.00	Υ	d
Weekend or Public Holiday (5pm to midnight, excluding Sundays)	per hour	\$155.00	\$155.00	Υ	d
Supper Room					
Monday-Friday (9am to 5pm)	per hour	\$65.00	\$65.00	Υ	d
Monday-Friday (5 pm to midnight)	per hour	\$100.00	\$100.00	Y	d
Weekend or Public Holiday (9am to 5pm)	per hour	\$80.00	\$80.00	Υ	d
Weekend or Public Holiday (5pm to midnight, excluding Sundays)	per hour	\$115.00	\$115.00	Υ	d
Supervision (Council Provided)					
Monday-Friday (9am to 5pm)	per hour	\$35.00	\$35.00	Υ	b
All Other Times	per hour	\$85.00	\$85.00	Υ	b
Fee for Non-insured Hirers	per hire	\$50.00	\$50.00	Υ	f
Bond Fee – Security, Cleaning and Damage > 3 Hours	per hire	\$1,200.00	\$1,200.00	N	d
Bond Fee – Security, Cleaning and Damage < 3 Hours	per hire	\$1,200.00	\$1,200.00	N	d
3. Bates Street Community Centre					
NOTE: Minimum rate per hour for community rate groups \$3.50/hr.					
Room No 1 Redmyre Room (large room, parquetry floor)	per hour	\$70.00	\$70.00	Y	d
Room No 2 Airey Room (carpeted, front building)	per hour	\$45.00	\$45.00	Υ	d
Room No 3 Wangal Room (carpeted, rear building)	per hour	\$50.00	\$50.00	Y	d
Fee for Non-insured Hirers	per hour	\$50.00	\$50.00	Υ	d

Name	Unit	Year 20/21 Fee (incl. GST)	Year 21/22 Fee (incl. GST) (proposed through exhibition)	GST	Pricing Principles
Bates Street Community Centre (continued)					
Bond – Security, Cleaning and Damage	per hour	\$500.00	\$500.00	N	d
Office	per week	\$105.00	\$105.00	Y	d
Storage Cost		\$115 per storage area, per year	\$115 per storage area, per year	Y	d

#### 4. Library Meeting Rooms

NOTES

#### Ironbark Room

Ironbark Room					
Whole Room	per hour	\$95.00	\$95.00	Y	d
Half Room	per hour	\$50.00	\$50.00	Y	d
Melaleuca Interview Room					
Whole Room	per hour	\$20.00	\$20.00	Y	d
High Street					
Whole Room	per hour	\$70.00	\$70.00	Y	d
Half Room	per hour	\$50.00	\$50.00	Y	d
Bond – Security, Cleaning and Damage	per hire	\$500.00	\$500.00	N	d
Fee for Non-insured Hirer	per hour	\$50.00	\$50.00	Υ	d
5. Dutton Centre					
40 Augusta Street Strathfield					
Activity Area	per hour	\$60.00	\$60.00	Y	d
Office	per hour	\$50.00	\$50.00	Y	d
Meeting Room	per hour	\$20.00	\$20.00	Y	d
Bond – Security, Cleaning and Damage > 3 Hours	per hire	\$500.00	\$500.00	N	d
Bond – Security, Cleaning and Damage < 3 Hours	per hire	\$500.00	\$500.00	N	d
Fee for Non-insured Hirer	per hour	\$50.00	\$50.00	Y	d

<sup>1.</sup> Reduced hire rates for approved community groups is per Council's Hire of Community Facilities Policy.

<sup>2.</sup> Rooms can be used for free on the day if available. Times/availability will be given out at Library Front Desk.

Name	Unit	Year 20/21 Fee (incl. GST)	Year 21/22 Fee (incl. GST) (proposed through exhibition)	GST	Pricing Principles
------	------	-------------------------------	---	-----	-----------------------

#### 6. Community Facilities Frequent Hire

#### NOTES

- 1. Regular hirers of Community Facilities may apply for fee relief under the following criteria. Subsidy can be cumulative but has a maximum cap of 95% of the hourly full fee rate.
- (a) Social or community benefit may apply for a 40% fee reduction. The subsidy application must clearly illustrate alignment with Council's Community Strategic Plan as being one of Council's community priorities.
- (b) Organisation is managed on a voluntary basis and has no external funding to support the delivery of the program may apply for a 20% fee reduction.
- (c) Local benefit to Strathfield LGA residents may apply for a 25% fee reduction, but must have more than 50% of organisation membership, as per complete membership list with addresses that reside in the Strathfield LGA.
- (d) Additional 10% reduction will only be given to incorporated organisations and/or clubs providing direct social services to seniors, where 75% of members are residents and/or ratepayers of the LGA and are eligible for pensioner concessions.
- 2. Regular hirers must enter into a Regular User's Facilities Hire Agreement and will be subject to annual reporting of results and compliance with all terms and conditions. Annual proof of entitlement to each subsidy allowed will be required.
- 3. Casual community users of Community facilities may apply for a 50% fee reduction, but must submit their application for subsidy together with their application to hire.

Service & Utilities Annual Fee – Regular Users	per year	\$150.00	\$150.00	Υ	С
Service & Utilities Fee – Casual Users (12 Hires or under per annum)	per hire	\$25.00	\$25.00	Y	С

### **Library**

#### 1. Library Services

1. Library Services					
Name	Unit	Year 20/21 Fee (incl. GST)	Year 21/22 Fee (incl. GST) (proposed through exhibition)	GST	Pricing Principles
Membership Services					
Membership Fee		Free	Free	N	е
Inter Library Loan Fee		\$6.00	\$6.00	Y	С
Inter Library Loan Fee (university libraries)		\$17.00	\$17.00	Y	С
Fines & Late Fees					
Lost or Replacement Membership Card		\$5.00	\$5.00	N	b
Lost or Damaged Item		Replacement cost of article or equivalent	Replacement cost of article or equivalent + \$5.00	N	b
Lost or Damaged Processing Fee		\$10.00	\$10.00	N	b
Lost or Damaged CD/DVD Cases		\$3.00	\$3.00	N	b
Printing and Photocopying					
Photocopying & Printing – B&W A4	per sheet	\$0.20	\$0.20	Y	b
Photocopying & Printing – Colour A4	per sheet	\$2.00	\$0.80	Y	b
Photocopying & Printing – B&W A3	per sheet	\$0.40	\$0.40	Y	b
Photocopying & Printing – Colour A3	per sheet	\$4.00	\$2.00	Y	b
Sundry Items					
Exam Supervision	each	\$85.00	\$90.00	Y	d
USB Stick, Earphones etc	per item	Market Price	Cost Recovery/ Market Price	Y	d
2. Activity Services					
Library Activities					
Library Programs will aim for a minimum of 50% cost recovery.					
Art Gallery					
Commission on Sale – artist not represented by a gallery	per item	30%	20%	Y	d

Name	Unit	Year 20/21 Fee (incl. GST)	Year 21/22 Fee (incl. GST) (proposed through exhibition)	GST	Pricing Principles	
------	------	-------------------------------	--	-----	-----------------------	--

#### **Community Garden**

**1. Community Garden**NOTE: All plot fees payable July 1, pro rata when joining after September.

Annual Membership Fee	\$50.00	\$55.00	Υ	d
Annual Plot Fee (individual)	\$50.00	\$55.00	Υ	d
Annual Plot Fee (family / group)	\$60.00	\$65.00	Υ	d
Key Deposit (refundable)	\$50.00	\$55.00	N	d

Name	Unit	Year 20/21 Fee (incl. GST)	Year 21/22 Fee (incl. GST) (proposed through exhibition)	GST	Pricing Principles
Parks & Reserves					
1. Sportsfield Seasonal Hire					
NOTES: 1. Calendar Year divided between Summer Season (Sept to March) and Winter Season (April to August).					

2. Seasonal Hirers have access to sportsfields, change rooms, canteens and lighting.

Hire Application					
Application Fee (non-refundable)	per application	\$60.00	\$60.00	Y	d
Bond (including keys)	per allocation	\$1020.00	\$1020.00	N	d
Hire Fee (based on the sports group)					
Soccer & Rugby League	per full sized field per hour	\$17.50	\$17.50	Y	d
Cricket	per full sized field per hour	\$20.50	\$20.50	Y	d
Touch Football (2 per field)	per full sized field per hour	\$29.50	\$29.50	Y	d
Basketball & Netball	per full sized court per hour	\$15.00	\$15.00	Y	d
Other Sports	per full sized field per hour	\$18.50	\$18.50	Y	d
Synthetic Field					
Seasonal Hire Full Size Field (maximum participants 22 payers)	per full sized field per hour	\$51.00	\$51.00	Y	d
Seasonal Hire Half Size Field	per full sized field per hour	\$31.00	\$31.00	Y	d
Flood Lighting Fee					
Lighting Fee	per field, per hour (plus additional cost to hire field)	Per ulility usage	Per ulility usage	Y	d

Lighting Fee	per field, per hour (plus additional cost to hire field)	Per ulility usage	Per ulility usage	Y	d
Other					
Change of Regular Booking Fee	per occurrence	\$46.00	\$46.00	Y	d
Cleaning Fee (additional, as required)	per occurrence	\$352.00	\$352.00	Y	d
Kiosk/Canteen	per day booked for the season	\$323.00	\$323.00	Υ	d
Store Room		\$170 per season	\$170 per season	Y	d

Name	Unit	Year 20/21 Fee (incl. GST)	Year 21/22 Fee (incl. GST) (proposed through exhibition)	GST	Pricing Principles
Sportsfield Seasonal Hire - Other (continued)					·
Pavilion Hire (Airey Park, Cooke Park, Hudson Park)	per hour	\$20.50	\$20.50	Y	d
Pavilion Bond	per application	\$510.00	\$510.00	N	d
Line Marking Fee					
Football Field	per field per occurrence	\$250.00	\$250.00	Y	d
Touch Football Field	per field	\$126.50	\$126.50	Υ	d
Soccer Field	per occurrence per field	\$250.00	\$250.00	Υ	d
Soccer rielu	per occurrence per court	\$126.50	\$126.50	Υ	d
Volleyball Court	per occurrence				
Netball Court	per court per occurrence	\$126.50	\$126.50	Υ	d
Athletics	per occurrence	\$350.00	\$350.00	Y	d
2. Sportsfield Casual Hire					
Hire Application					
Application Fee – (non-refundable)	per application	\$60.00	\$60.00	Υ	d
*Applies to all other parks excluding Basketball/Netball/Volleyball courts at Bark Huts & Strathfield Park.					
Bond (including keys)	per application	\$1020.00	\$1020.00	N	d
Cricket					
Turf Wicket – Airey, Bark Huts & Hudson Park	per full sized field per hour	\$95.00	\$95.00	Y	d
Synthetic Cricket Wicket – Bressington, Cooke, Mason & Strathfield Park	per full sized field per hour	\$40.00	\$40.00	Y	d
Junior Cricket Wicket – Freshwater & Pilgrim Park	per full sized field per hour	\$20.00	\$20.00	Y	d
Cricket Practice Net – Airey, Bark Huts, Bressington Park & Ford Park	per full sized field per hour	\$10.00	\$10.00	Y	d
Soccer/Rugby/Football					
Full Field – Airey, Bark Huts, Begnell, Bressington, Cooke, Hudson, Mason & Strathfield Park	per full sized field park	\$45.00	\$45.00	Y	d
Grass Training Area – Airey Park outer/Lawn Bowls area	per training area	\$15.00	\$15.00	Υ	d
Basketball/Netball/Volleyball					
Hard Court / Grass Court – Bark Huts & Strathfield Park	per occurrence	\$20.00	\$20.00	Y	d

Name	Unit	Year 20/21 Fee (incl. GST)	Year 21/22 Fee (incl. GST) (proposed through exhibition)	GST	Pricing Principles
Synthetic Field			-		•
Casual Hire (max participants 22 players)	per full sized field per hour	\$80.00	\$80.00	Y	d
Mini Synthetic Field Hire	per full sized field per hour	\$45.00	\$45.00	Y	d
Local Primary School Hire	per full sized field per hour	\$20.00	\$20.00	Y	d
Commercial Group Hire	per full sized field per hour	\$200.00	\$200.00	Y	d
Event Casual Hire					
Athletics Carnival / Cross Country	per day	\$105.00	\$105.00	Y	d
Special Event Hire (based on the number of attendances, eg. carnivals/weddings)					
Up to 100 people	per day	\$306.00	\$306.00	Y	d
Between 101 – 200 people	per day	\$612.00	\$612.00	Y	d
Between 201 – 300 people	per day	\$1020.00	\$1020.00	Y	d
Between 301 – 400 people	per day	\$1530.00	\$1530.00	Y	d
Between 401 – 500 people	per day	\$2142.00	\$2142.00	Y	d
Over 500 People or Special Events	per day	To be negotiated	To be negotiated	Y	d
Other					
Change of Booking Fee	per occurrence	\$45.00	\$45.00	Y	d
Cleaning Fee (additional, as required)	per occurrence	\$352.00	\$352.00	Y	d
Lighting Fee (when appropriate)	per field, per hour (additional cost to hire field)	\$50.00	\$50.00	Y	d
Pavilion Hire (Airey Park, Cooke Park & Hudson Park)	per hour	\$55.00	\$55.00	Y	d
Pavilion Bond	per application	\$1020.00	\$1020.00	N	d

Name	Unit	Year 20/21 Fee (incl. GST)	Year 21/22 Fee (incl. GST) (proposed through exhibition)	GST	Pricing Principles
3. Personal Trainers					
NOTE : Approval grant access to <u>ONE</u> park only. A separate application must be lodged for approval to train at a second ve	nue.				
Application Fee	per application	\$60.00	\$60.00	Υ	d
Renewal Fee	per renewal	\$20.00	\$20.00	Υ	d
Bond	per application	\$500.00	\$500.00	N	d
Annual Permit					
10 or more persons	per year	\$1,000.00	\$1,000.00	N	d
5 to 9 persons	per year	\$800.00	\$800.00	N	d
1 to 4 Persons	per year	\$600.00	\$600.00	N	d
Half Year Permit					
10 or more persons	per 6 months	\$500.00	\$500.00	N	d
5 to 9 persons	per 6 months	\$400.00	\$400.00	N	d
1 to 4 persons	per 6 months	\$300.00	\$300.00	N	d

#### 4. Park Access Park Hire

NOTE: Bonds are for breaches to Hire Agreements, Damage to Playing Surfaces and Waste. Council will charge for labour, materials and administration fees.

Application Fee	per application	\$253.00	\$253.00	Y	d
Supervision Fee	per day	\$178.00	\$178.00	Υ	d
Site Compound Fee		Quote will be provided	Quote will be provided	Υ	d
Park Access Bond	per application	\$1,020.00	\$1,020.00	N	d
Note : Some park access bonds may require a higher amount.					
Key Bond	per key	\$100.00	\$100.00	N	d
Replacement of Keys	per set	\$385.00	\$385.00	Y	d

Name	Unit	Year 20/21 Fee (incl. GST)	Year 21/22 Fee (incl. GST) (proposed through exhibition)	GST	Pricing Principles
Park Hire (continued)					
Miscellaneous Hire					
Store Room Hire		\$165 per season	\$165 per season	Y	d
Change Room Hire	per hire	\$56.00	\$56.00	Υ	d
Amenities Hire	per hour	\$29.00	\$29.00	Υ	d
Additional Bin	per bin	\$135.00	\$135.00	Y	d
Sale of Plan of Management (PoM)	per PoM	\$17.50	\$17.50	Υ	d
Strathfield Square Hire					
Application Fee	per application	\$60.00	\$60.00	Υ	d
Access Fee		Quote will be provided	Quote will be provided	Υ	d
Bond > 3 Hours	per application	\$1,020.00	\$1,020.00	N	d
Bond < 3 Hours	per application	\$600.00	\$600.00	N	d

### 5. Hudson Park Driving Range

#### **Driving Range**

Small Bucket - 50 Golf Balls	per bucket	\$15.00	\$15.00	Υ	f
Large Bucket – 100 Golf Balls	per bucket	\$25.00	\$25.00	Y	f

Name	Unit	Year 20/21 Fee (incl. GST)	Year 21/22 Fee (incl. GST) (proposed through exhibition)	GST	Pricing Principles
Civic & Urban Services	'				"
1. Parking					
Residential Parking					
Residential Parking Permits (1 resident and 1 visitor permit for eligible residents)		Free	Free	N	е
Additional Parking Permits	each per year	\$65.00	\$65.00	N	С
There is no discount on additional parking permits					
Parking Metres					
Parking Metres (Monday to Friday) – First 90 Minutes	per hour	\$2.00	\$2.00	Y	d
Parking Metres (Monday to Friday) – Subsequent Hours	per hour	\$3.70	\$3.70	Y	d
Parking Metres (Saturday & Sunday) – First 2 Hours	per hour	\$2.00	\$2.00	Y	d
Parking Metres (Saturday & Sunday) – Subsequent Hours	per hour	\$3.70	\$3.70	Υ	d
2. Restorations					
Establishment					
Establishment Fee for Works under \$1,500 in total	each	\$500.00	\$500.00	N	d
Establishment Fee for Works over \$1,500 in total	each	\$300.00	\$300.00	N	d
Saw Cutting 25 mm depth	per metre	\$142 Site Establishment Fee PLUS \$43 charged per metre	\$142 Site Establishment Fee PLUS \$43 charged per metre		
Roads (min / m²)					
Cement Concrete	per m²	\$1,016.00	\$1,016.00	N	d
Asphaltic Concrete Flexible Base	per m²	\$642.00	\$642.00	N	d
Asphalt Concrete (AC10, 75mm) – up to 5 m²	per m²	\$397.00	\$397.00	N	d
Asphalt Concrete (AC10, 75mm) – greater than 5 m², less than 35 m²	per m²	\$288.00	\$288.00	N	d
Asphalt Concrete (AC10, 75mm) – greater than 35 m², less than 100 m²	per m²	\$225.00	\$225.00	N	d
Asphalt Concrete (AC10, 50mm with Concrete Base 230mm, 5MP with 2 layers of SL81 Reinforcing Mesh on 150mm, 5MPa Lean Mix sub-base) – 5 to 20 m²	per m²	\$916.00	\$916.00	N	d
Footpath & Driveway (min / m²)					
Footpath 75 mm	per m²	\$337.00	\$337.00	N	d
Paving Bricks on Road Base	per m²	\$748.00	\$748.00	N	d

Name	Unit	Year 20/21 Fee (incl. GST)	Year 21/22 Fee (incl. GST) (proposed through exhibition)	GST	Pricing Principles
Footpath & Driveway (min / m <sup>2</sup> ) [continued]					
Paving Bricks on Concrete Base	per m²	\$1,350.00	\$1,350.00	N	d
Top-dress Formed or Grass Area	per m²	\$166.00	\$166.00	N	d
Construct Grass Verges	per m²	\$255.00	\$255.00	N	d
Kerb & Gutter					
Standard (min / m)	per metre	\$573.00	\$573.00	N	d
Dish Crossing (min / m)	per metre	\$920.00	\$920.00	N	d
Kerb Outlet 90 mm	each	\$271.00	\$271.00	N	d
Footpath Levels					
Provide Footpath Levels (min 1 hr)	per hour staff	\$261.00	\$261.00	N	d
New Installations	per driveway	\$163.00	\$163.00	N	d
Remarking or reinstallations of Existing	per driveway	\$83.00	\$83.00	N	d
Stormwater Drainage					
Medium Density Development	per application	\$600.00	\$600.00	N	d
Stormwater Drainage Assessment and Inspection Fee  Single Dwelling, no OSD (minimum \$120) Single Dwelling with OSD (minimum \$240) Medium Density Development (minimum \$360) High Density Development (minimum \$480) Works-As-Executed Plans (minimum \$240) Positive Covenant (minimum \$120) OSD Re-Inspection Fee(minimum \$120)	per hour	\$200.00	\$200.00	N	d
Gully-Pit Lintel L = 2.4 m	each	\$4,200.00	\$4,200.00	N	d
Stormwater Pipe 375 mm, L = 2.2 m	per metre	\$400.00	\$400.00	N	d
Stormwater Pit 900 mm x 600 mm Excluding Lintel	each	\$5,079.00	\$5,079.00	N	d
3. Working Permits (including works related to DA / CDC)					
Road Opening Permit Road Opening Permit Fee	per application	\$126.00	\$126.00	N	4
					d
Road Openings Permit Urgency Fee	plus permit fees	\$500.00	\$500.00	N	d
Unreported Road Openings – when work has commenced prior to a permit being obtained	per application	\$900.00	\$900.00	N	d
Road Opening Bond	per application	\$310.00	\$310.00	N	d

Name	Unit	Year 20/21 Fee (incl. GST)	Year 21/22 Fee (incl. GST) (proposed through exhibition)	GST	Pricing Principles
Hoarding/Structure					
Class A Hoarding Application Fee	per application	\$368.00	\$368.00	N	d
Class A Hoarding Fee	per linear metre per week	\$42.00	\$42.00	N	d
Class B Hoarding Application Fee	per application	\$555.00	\$555.00	N	d
Class B Hoarding Fee	pre linear metre per week	\$62.00	\$62.00	N	d
Bond for Class A & B		\$1,100.00	\$1,100.00	N	d
Work Zone					
Application Fee	per application	\$340.00	\$340.00	N	d
Work Zone – 6.0 m space	per week	\$113.00	\$113.00	N	d
Work Zone – Installation of signs	per pair	\$450.00	\$450.00	N	d
Works Permit					
Work Permit Fee	per application	\$167.00	\$167.00	N	d
Work Permit Urgency Fee – (24 Hour Processing)		\$300.00	\$300.00	N	d
Inspections (up to 2)		\$248.00	\$248.00	N	d
Additional Inspection	each	\$149.00	\$149.00	N	d
Work Permit Bond	per application	\$1,100.00	\$1,100.00	N	d
Refund of Work Permit Application Fee					
Withdrawal of application before assessment		Maximum 75% of fees paid	Maximum 75% of fees paid	N	d
Withdrawal of application after assessment by Council (not being a refusal)		Maximum 50% of fees paid	Maximum 50% of fees paid	N	d
Standing Plant Permit					
Application for Standing Plant Permit	each	\$412.00	\$412.00	N	d
4. Traffic Control					
Road Closure					
Road Closure Application	each	\$651.00	\$651.00	N	d
Road Closure (Full)	per day	\$1,437.00	\$1,437.00	N	d
Road Closure (Partial)	per day	\$634.00	\$634.00	N	d

Name	Unit	Year 20/21 Fee (incl. GST)	Year 21/22 Fee (incl. GST) (proposed through exhibition)	GST	Pricing Principles
Traffic Control – Barrier Fee (Emergency Only)					
Installation & Pick Up	each	\$192.00	\$192.00	N	d
Barricades	each per day	\$50.00	\$50.00	N	d
Traffic Control (min 4 hours) – Monday To Friday 7:00 am to 3:00 pm (Excluding Public Holidays)	per person per hour	\$250.00	\$250.00	N	d
Traffic Control (min 4 hours) – Other Times	per person per hour	\$300.00	\$300.00	N	d
Supply and Pick up of Barricades/Signs (Events)	per application	\$145.00	\$145.00	N	d
Traffic Management Plans					
Review Assessment of Traffic Management Plan (min 1 hr)	per staff hour	\$262.00	\$262.00	N	d
5. Inspection & Compliance					
Inspection (where is necessary for Civic & Urban Services works)	per hour	\$62.00	\$62.00	N	d
Certificate of Compliance (where is necessary for Civic & Urban Services works)	per hour	\$62.00	\$62.00	N	d
6. Miscellaneous					
Signs					
Street Sign (New + Pole)	per item	\$530.00	\$530.00	Y	d
Street Sign (Existing)	per item	\$337.00	\$337.00	Y	d
VME Sign Hire (Safety Officer)	per hour	\$120.00	\$120.00	Y	d
Directional Signs	per application plus installation costs	\$422.00	\$422.00	Y	d
Temporary Ground Anchors					
Ground Anchor	per anchor	\$1,000.00	\$1,000.00	N	d
Bond – Temporary Ground Anchors	per application	\$20,000.00	\$20,000.00	N	d
Applications under Section 138 of Roads Act (other than that specified in	the table)				
Application Fee	per application	\$224.00	\$224.00	N	Statutory

Name	Unit	Year 20/21 Fee (incl. GST)	Year 21/22 Fee (incl. GST) (proposed through exhibition)	GST	Pricing Principles
Waste & Recycling					
1. Domestic Waste Management					
Domestic Waste Charges					
Domestic Waste Service including 3 Cleanup Services	per year	\$760.00	\$770.00	N	f
Domestic Waste Service including 3 Cleanup Services – Eligible Pensioners and Commonwealth Seniors Health Care Card Holders	per year	\$600.00	\$600.00	N	f
Service Availability Charge (including Non-Rateable Properties)	per year	\$175.00	\$175.00	N	f
Extra Services					
120L Red Garbage Bin – Extra Service	per bin	\$760.00	\$770.00	N	f
240L Green Garden Vegetation Bin – Extra Service	per bin	Free	Free	N	е
240L Yellow Recycling Bin – Extra Service	per bin	Free	Free	N	е
Additional Cleanup Service		\$153/m <sup>3</sup>	\$153/m <sup>3</sup>	N	f
Bins Replacement					
120L Red Bin	per bin	\$92.00	\$92.00	N	d
240L Red, Yellow or Green Bin	per bin	\$92.00	\$92.00	N	d
660L Red and Yellow Bin Multi Unit	per bin	\$541.00	\$541.00	N	d
2. Other					
Domestic Waste Contamination Charge	per service	\$128.00	\$128.00	N	С
Skip Bin Daily Charge	per day	\$51.00	\$51.00	N	d
Skip Bin Public Place Permits Application	per inspection	\$70.00	\$70.00	N	d
Shipping Container Daily Charge	per day	\$80.00	\$80.00	N	d
Shipping Container Place Permits Application	per inspection	\$65.00	\$65.00	N	d

#### **Other Business Takings**

In accordance with section 67 of the Local Government Act, Council, through its business units, intends to carry out works for owners and occupiers of public land. The aim of these business units is to allow the customers and the community to benefit from Council exposing its service delivery operations to competition. At the same time as far as possible Council is determined to stay in the business of service delivery by; being competitive and to demonstrate that Council subject it's own business units to notional tax equivalents, debt guarantee fees as well as regulations as they apply to a private firm. Business units may ensure the costing of their tender bids reflect both direct and indirect overhead costs as well as any costs associated with notional taxes, debt guarantee or cash flows.

Business units should operate on a commercial basis with the objectives of

- Producing and delivering top class, innovative and competitive services in accordance with Council's specification and commission.
- Achieving satisfactory returns on the community investment in their operations
- Providing satisfying and secure employment for their staff through being competitive and dynamic

This approach may be regarded as commercialisation. Business units may compete for work external to Council where

- The units ability to satisfy service level agreements within Council is in no way compromised
- The initiative being consistent with the Unit's adopted business plan and strategy.

### **New Fees and Charges**

Name	Unit	Year 20/21 Fee (incl. GST)	Year 21/22 Fee (incl. GST) (proposed through exhibition)	GST	Pricing Principles
4. Library Meeting Rooms	'				
Jacaranda Room					
Whole Room	per hour	N/A	\$35.00	Y	d
Office - High Street					
Whole Room	per week	N/A	\$105.00	Y	d
1. Library Services Membership Services					
Membership Fee After Hours (per 12 months)		N/A	\$30.00	Υ	С
Printing and Photocopying					
Photocopying 3D Printer	per sheet	N/A	Set up Fee \$5.00	Y	b
Photocopying 3D Printer - Printing Fee 1 - 120 minutes	per minute	N/A	\$0.10	Y	b
Photocopying 3D Printer - Printing Fee 121 - 240 minutes	per minute	N/A	\$0.20	Y	b
Photocopying 3D Printer - Printing Fee > 240 minutes	per minute	N/A	\$0.30	Υ	b

#### **Explanation Table**

#### **Classifications Keys**

#### **Pricing Principles**

b	Full Recovery of Operating Cost
c	Partial Recovery of Operating Cost
d	Market Rate
e	Free
f	Full Recovery of Operating Costs plus an appropriate Profit Margin within current Market Rates
Statutory	Statutory Fee by Regulation

# **Revision Summary**

Date	Description
N/A	N/A

This table may be completed after public exhibition.



65 Homebush Road, Strathfield NSW 2135 P 02 9748 9999 | www.strathfield.nsw.gov.au





